No. 18 p. 439



THE SOUTH AUSTRALIAN GOVERNMENT GAZETTE

PUBLISHED BY AUTHORITY

ADELAIDE, THURSDAY, 14 MARCH 2024

CONTENTS

GOVERNOR'S INSTRUMENTS		
Appointments, Resignations and General Matters440	Geographical Names Act 1991	460
Proclamations—	Housing Improvement Act 2016	46
Youth Court (Designation and Classification of	Land Acquisition Act 1969	
Cross-border Magistrate) Proclamation 2024441	Major Events Act 2013	
Regulations—	Mental Health Act 2009	
Planning, Development and Infrastructure (General)	Petroleum and Geothermal Energy Act 2000	46
(Miscellaneous) Amendment Regulations 2024—	Planning, Development and Infrastructure Act 2016	
No. 13 of 2024	LOCAL GOVERNMENT INSTRUMENTS City of Port Adelaide Enfield	46
Amendment Regulations 2024—No. 15 of 2024	Light Regional Council—	
STATE GOVERNMENT INSTRUMENTS	Corrigendum	47/0
Aquaculture Act 2001450	PUBLIC NOTICES	
Building Work Contractors Act 1995450	National Electricity Law	47
First Nations Voice Act 2023451	National Energy Retail Law	
Fisheries Management (Prawn Fisheries) Regulations 2017455	rational Energy Retail Eav	······ ¬ /
Fisheries Management Act 2007458		

All instruments appearing in this gazette are to be considered official, and obeyed as such

GOVERNOR'S INSTRUMENTS

APPOINTMENTS, RESIGNATIONS AND GENERAL MATTERS

Department of the Premier and Cabinet Adelaide, 14 March 2024

Her Excellency the Governor in Executive Council has been pleased to appoint the undermentioned to the Teachers Registration Board of South Australia, pursuant to the provisions of the Teachers Registration and Standards Act 2004:

Member: from 14 March 2024 until 13 March 2027 Susan Kate Raymond Lynne Rutherford

By command,

SUSAN ELIZABETH CLOSE, MP For Premier

ME24/012

Department of the Premier and Cabinet Adelaide, 14 March 2024

Her Excellency the Governor in Executive Council has been pleased to appoint the undermentioned to the South Australian Local Government Grants Commission, pursuant to the provisions of the South Australian Local Government Grants Commission Act 1992:

Member: from 14 March 2024 until 13 March 2027 Erika Johanna Vickery

By command,

SUSAN ELIZABETH CLOSE, MP For Premier

23MINCAB-0014

Department of the Premier and Cabinet Adelaide, 14 March 2024

Her Excellency the Governor in Executive Council has been pleased to appoint Magistrate Paul Ian Lyons as a cross-border magistrate for a term of five years commencing on 14 March 2024 and expiring on 13 March 2029 - pursuant to section 5A(1) of the Magistrates Act 1983.

By command,

SUSAN ELIZABETH CLOSE, MP For Premier

AGO0043-24CS

Department of the Premier and Cabinet Adelaide, 14 March 2024

Her Excellency the Governor in Executive Council has been pleased to appoint the people listed as Ordinary Members of the South Australian Civil and Administrative Tribunal, on a sessional basis, commencing on 31 March 2024 and expiring on 30 March 2029 - pursuant to the provisions of the South Australian Civil and Administrative Tribunal Act 2013:

John Irving
Joanna Catherine Richardson
Alicia Mary Devitt Bills
Maria Demosthenous
Mark Ewart Fuller
Graeme Brian Kirkham
Anne Veronica Moroney
Matt Murphy
Kylie-Ann Pligl
Kelly Anne Ryan
Joseph Hugh Ramsay Sanders
Margaret Terese Lovell

By command,

SUSAN ELIZABETH CLOSE, MP For Premier

AGO0028-24CS

Department of the Premier and Cabinet Adelaide, 14 March 2024

Her Excellency the Governor in Executive Council has approved the arrangements for the appointment by the Attorney-General of the Commonwealth of Her Honour Judge Liesl Kudelka, a Judge of the District Court of South Australia, as a part-time Commissioner of the Australian Law Reform Commission - pursuant to section 11 of the Australian Law Reform Commission Act 1996.

By command,

SUSAN ELIZABETH CLOSE, MP For Premier

PROCLAMATIONS

South Australia

Youth Court (Designation and Classification of Cross-border Magistrate) Proclamation 2024

under section 9 of the Youth Court Act 1993

1—Short title

This proclamation may be cited as the Youth Court (Designation and Classification of Cross-border Magistrate) Proclamation 2024.

2—Commencement

This proclamation comes into operation on the day on which it is made.

3—Designation and classification of Magistrate

The magistrate named in Schedule 1 (being a cross-border magistrate within the meaning of section 5A of the *Magistrates Act 1983* as inserted by the *Cross-border Justice Regulations 2009*) is—

- (a) designated as a magistrate of the Youth Court of South Australia; and
- (b) classified as a member of the Court's ancillary judiciary.

Schedule 1—Magistrate of the Court

Paul Ian Lyons

Made by the Governor

with the advice and consent of the Executive Council on 14 March 2024

REGULATIONS

South Australia

Planning, Development and Infrastructure (General) (Miscellaneous) Amendment Regulations 2024

under the Planning, Development and Infrastructure Act 2016

Contents

Part 1—Preliminary

- 1 Short title
- 2 Commencement

Part 2—Amendment of *Planning, Development and Infrastructure (General)* Regulations 2017

- 3 Amendment of regulation 19A—Building envelope plans
- 4 Amendment of regulation 21—Minor or operational amendments (section 76)
- 5 Amendment of regulation 53—Time within which decision must be made (section 125(1))
- 6 Amendment of regulation 67—Lapse of consents or approvals (section 126(2))
- 7 Amendment of regulation 93—Notifications during building work
- 8 Amendment of regulation 104—Statement of Compliance
- 9 Amendment of regulation 112—Authorised officers and inspections
- 10 Amendment of regulation 113—Fire safety
- 11 Insertion of regulation 113A
 - 113A Designated authority—accreditation authority
- 12 Amendment of Schedule 3—Additions to definition of development
 11 Transshipment points
 - Amendment of Schedule 6—Relevant authority—Commission
- 14 Amendment of Schedule 6A—Accepted development
- 15 Amendment of Schedule 13—State agency development exempt from approval

Schedule 1—Transitional provisions

1 Transitional provisions

Part 1—Preliminary

1—Short title

13

These regulations may be cited as the *Planning, Development and Infrastructure (General)* (Miscellaneous) Amendment Regulations 2024.

2—Commencement

These regulations come into operation on the day on which they are made.

Part 2—Amendment of *Planning, Development and Infrastructure* (General) Regulations 2017

3—Amendment of regulation 19A—Building envelope plans

(1) Regulation 19A(5), definition of *designated authority*, (a)—delete paragraph (a)

(2) Regulation 19A(5), definition of *designated authority*, (b)—delete "division of land authority" and substitute:

relevant authority for the application for development authorisation for the division of land under section 102(1)(c) or (d) of the Act (the *division of land authority*)

4—Amendment of regulation 21—Minor or operational amendments (section 76)

Regulation 21—after paragraph (h) insert:

- (i) the Adelaide Dolphin Sanctuary Management Plan (or part of that plan) adopted under the *Adelaide Dolphin Sanctuary Act 2005*;
- (j) the Register of Historic Shipwrecks kept under the *Historic Shipwrecks Act* 1981.

5—Amendment of regulation 53—Time within which decision must be made (section 125(1))

(1) Regulation 53(1)(ja)—before "if a" insert:

subject to subregulation (10),

(2) Regulation 53(8)—after "portal" insert:

, or part of the portal,

(3) Regulation 53(9)—after paragraph (b) insert:

and

- (c) if the prescribed outage is in relation to part of the SA planning portal and a particular class of applications is affected by the outage—the class of applications affected.
- (4) Regulation 53—after subregulation (9) insert:
 - (10) If a prescribed outage is in relation to part of the SA planning portal and a particular class of applications is specified to be affected by the outage in a notice under subregulation (9), subregulation (1)(ja) only applies in respect of applications of that class.

6—Amendment of regulation 67—Lapse of consents or approvals (section 126(2))

- (1) Regulation 67(1)(a)—delete "—2 years from the operative date of the consent or approval;" and substitute:
 - (i) subject to subparagraph (ii), if development approval for the development to which the consent or approval relates is subsequently granted—2 years from the operative date of the development approval; or
 - (ii) if development approval for the development to which the consent or approval relates is subsequently granted and an extension is granted under section 126(3) of the Act in respect of the development approval—the extended period in respect of that approval; or
 - (iii) in any other case—2 years from the operative date of the consent or approval;

- (2) Regulation 67(1)(b)(i)—after "operative date of the" wherever occurring insert: development
- (3) Regulation 67(1)(b)(ii)—delete "relevant consent" and substitute:

development approval

(4) Regulation 67(1)(b)(ii)—delete "the consent" and substitute:

the development approval

- (5) Regulation 67(2)—delete subregulation (2)
- (6) Regulation 67(3), definition of *operative consent*—after "of a consent or approval" insert: (including a development approval)

7—Amendment of regulation 93—Notifications during building work

Regulation 93(1)(c)—delete paragraph (c) and substitute:

- (c) in relation to the intended completion of any stage of the building work specified by the council by notice in writing to the building owner on the granting of development approval in respect of the work—
 - (i) in the case of development being undertaken in an area that is not within the area of a council—5 business day's notice; and
 - (ii) in any other case—1 business day's notice;

8—Amendment of regulation 104—Statement of Compliance

Regulation 104(8)(d)—delete paragraph (d) and substitute:

(d) a communications facility required under the *Telecommunications Act 1997* of the Commonwealth;

9—Amendment of regulation 112—Authorised officers and inspections

Regulation 112(3)—delete subregulation (3) and substitute:

(3) For the purposes of section 155(2) of the Act, the prescribed qualifications are accreditation as an Accredited professional—building level 1 or an Accredited professional—building level 2.

10—Amendment of regulation 113—Fire safety

Regulation 113(a)—delete paragraph (a) and substitute:

(a) accreditation as an Accredited professional—building level 1 or an Accredited professional—building level 2; or

11—Insertion of regulation 113A

Before regulation 114 insert:

113A—Designated authority—accreditation authority

The accreditation authority under the *Planning, Development and Infrastructure (Accredited Professionals) Regulations 2019* is brought within the definition of *designated authority* under section 212(1) of the Act.

12—Amendment of Schedule 3—Additions to definition of development

Schedule 3—after clause 10 insert:

11—Transshipment points

The establishment of a transshipment point associated with a proposed or existing port facility for the transfer of bulk commodities within coastal waters.

13—Amendment of Schedule 6—Relevant authority—Commission

- (1) Schedule 6, clause 4, heading—delete "Inner"
- (2) Schedule 6, clause 8(2)(a)—delete "by the Commission" and substitute: and the Commission is the relevant authority in respect of the authorisation
- (3) Schedule 6, clause 8(2)(b)—delete "by the Commission" and substitute: if the Commission is the relevant authority in respect of the authorisation
- (4) Schedule 6, clause 17, heading—after "authorisations" insert: and ancillary or associated development
- (5) Schedule 6, clause 17(a) and (b)—delete "given by the Commission under this Schedule" wherever occurring and substitute in each case:

in respect of which the Commission is the relevant authority

14—Amendment of Schedule 6A—Accepted development

Schedule 6A, clause 3(3)—after paragraph (a) insert:

(ab) where paragraph (a) does not apply and the allotment is in the Master Planned Neighbourhood Zone under the Planning and Design Code—3 m; or

15—Amendment of Schedule 13—State agency development exempt from approval

- (1) Schedule 13, clause 2(1)(b)(ii)—delete subparagraph (ii) and substitute:
 - (ii) the construction, reconstruction or alteration of a building or equipment, if only of a local nature, used for or associated with the supply, disposal or treatment of water or waste water (other than a desalination plant, wastewater treatment plant or wastewater lagoon); or
- (2) Schedule 13, clause 2(1)—after paragraph (s) insert:
 - (sa) the construction, reconstruction or alteration of, or addition to, an amenities facility with a floor area of 50 m² or less associated with the construction of a road on land which is—
 - (i) adjacent to the road; and
 - (ii) associated with the construction of the road;
- (3) Schedule 13, clause 2(1)(u)—after "Electricity Act 1996" insert:

, or of existing water/sewerage infrastructure within the meaning of the *Water Industry Act 2012*,

- (4) Schedule 13, clause 2(1)—after paragraph (x) insert:
 - (y) the installation of flood hazard or water monitoring equipment alongside a prescribed watercourse, lake or well under section 101 of the *Landscape South Australia Act 2019*;
 - (z) the construction, reconstruction or alteration of, or addition to, an air quality monitoring station, provided that—
 - (i) any building or structure associated with the station (other than a mast) does not exceed 1 storey in height; and
 - (ii) the relevant work will not result in a mast associated with the station exceeding 11 m in height, measured at natural ground level; and
 - (iii) no part of any building or structure being constructed, added to or altered in connection with the station is situated within the setback distance of the allotment prescribed under the Planning and Design Code (or, if no setback distance is so prescribed, within 900 mm of a boundary of the allotment); and
 - (iv) the relevant work will not affect a local heritage place; and
 - (v) the building work will not result in the total floor area of a building or structure associated with the station exceeding 50 m².

Schedule 1—Transitional provisions

1—Transitional provisions

- (1) The amendments to regulation 19A of the principal regulations effected by regulation 3 do not apply to or in relation to an application for approval of a building envelope plan made before the commencement of regulation 3.
- (2) The amendments to regulation 67 of the principal regulations effected by regulation 6 apply to or in relation to a consent or approval under Part 7 of the Act granted or approved, but not yet lapsed, before the commencement of regulation 6.
- (3) In this clause—

principal regulations means the *Planning, Development and Infrastructure (General) Regulations 2017.*

Editorial note—

As required by section 10AA(2) of the *Legislative Instruments Act 1978*, the Minister has certified that, in the Minister's opinion, it is necessary or appropriate that these regulations come into operation as set out in these regulations.

Made by the Governor

with the advice and consent of the Executive Council on 14 March 2024

No 13 of 2024

South Australia

Electricity (General) (Planning and Forecasting Function) Amendment Regulations 2024

under the Electricity Act 1996

Contents

Part 1—Preliminary

- 1 Short title
- 2 Commencement

Part 2—Amendment of *Electricity (General) Regulations 2012*

3 Insertion of regulation 13B

13B Functions of Technical Regulator—planning and forecasting

Part 1—Preliminary

1—Short title

These regulations may be cited as the *Electricity (General) (Planning and Forecasting Function) Amendment Regulations 2024.*

2—Commencement

These regulations come into operation on the day on which they are made.

Part 2—Amendment of *Electricity (General) Regulations 2012*

3—Insertion of regulation 13B

After regulation 13A insert:

13B—Functions of Technical Regulator—planning and forecasting

- (1) For the purposes of section 8(d) of the Act, the Technical Regulator has (in addition to the Technical Regulator's functions under the Act) the following functions:
 - (a) undertaking planning and forecasting activities to assess the least cost pathway for the development of the South Australian power system;
 - (b) providing a report to the Minister on the least cost pathway for the development of the South Australian power system—
 - (i) at the frequency directed by the Minister under subregulation (2)(a); or
 - (ii) if no direction under subregulation (2)(a) is in effect—at least twice in each year;

- (c) advising the Minister (on the Technical Regulator's own initiative or at the request of the Minister) on the development of the South Australian power system.
- (2) The Minister may, in relation to the performance of the Technical Regulator's reporting function under subregulation (1)(b), by written notice, direct the Technical Regulator about—
 - (a) how frequently the Technical Regulator must provide a report to the Minister; and
 - (b) any objectives, principles, standards or targets which the Technical Regulator must take into account when preparing a report; and
 - (c) the period into the future that the Technical Regulator must consider in a report; and
 - (d) any constraints which the Technical Regulator must consider when preparing a report.
- (3) In addition, the Technical Regulator must, on an annual basis, prepare and publish on a website maintained by the Technical Regulator a report on the least cost pathway for the development of the South Australian power system.
- (4) The Minister may, by written notice, specify—
 - (a) the manner and form in which a report under subregulation (3) is to be prepared; and
 - (b) information which must be included in a report under subregulation (3); and
 - (c) the period within which a report under subregulation (3) is to be prepared and published.

Editorial note—

As required by section 10AA(2) of the *Legislative Instruments Act 1978*, the Minister has certified that, in the Minister's opinion, it is necessary or appropriate that these regulations come into operation as set out in these regulations.

Made by the Governor

with the advice and consent of the Executive Council on 14 March 2024

No 14 of 2024

South Australia

Public Sector (Data Sharing) (Relevant Entities) Amendment Regulations 2024

under the Public Sector (Data Sharing) Act 2016

Contents

Part 1—Preliminary

- 1 Short title
- 2 Commencement

Part 2—Amendment of Public Sector (Data Sharing) Regulations 2017

3 Amendment of regulation 8A—Relevant entities (section 13)

Part 1—Preliminary

1—Short title

These regulations may be cited as the *Public Sector (Data Sharing) (Relevant Entities) Amendment Regulations 2024.*

2—Commencement

These regulations come into operation 4 months after the day on which they are made (see *Legislative Instruments Act 1978* section 10AA).

Part 2—Amendment of *Public Sector (Data Sharing)*Regulations 2017

3—Amendment of regulation 8A—Relevant entities (section 13)

Regulation 8A(1)—after paragraph (f) insert:

(g) a registered higher education provider (within the meaning of the *Tertiary Education Quality and Standards Agency Act 2011* of the Commonwealth).

Made by the Governor

with the advice and consent of the Executive Council on 14 March 2024

No 15 of 2024

STATE GOVERNMENT INSTRUMENTS

AQUACULTURE ACT 2001

SECTION 14(1)(C)

Aquaculture (Standard Lease and Licence Conditions) Policy 2022

Amendment to clause 42-Maximum biomass-oyster

Pursuant to section 14(1)(c) of the Aquaculture Act 2001 and clause 5(1)(g)(iii) of the Aquaculture (Standard Lease and Licence Conditions) Policy 2022 I make the following change to subclause 42(5) in relation to the maximum permitted length of parallel longline between which culture units are hung perpendicular per hectare by removing subclause 42(5) and replacing it with the following:

- 'The licensee, if farming oyster species using parallel longline between which culture units are hung perpendicular as authorised under the licence (see clause 41(3)(c)), must ensure that:
 - in the case of farming oyster species in an area within an aquaculture zone identified in the Aquaculture (Zones-Coffin Bay) Policy 2008-the length of parallel longline between which culture units are hung perpendicular does not exceed-
 - (i) 2 km per hectare where the minimum distance at the closest point between all culture units which are hung perpendicular is 15 cm or more; or
 - (ii) 1.333 km per hectare in any other case; and
 - (b) in the case of farming oyster species in any other area-the length of parallel longline between which culture units are hung perpendicular does not exceed-
 - (i) 1.5 km per hectare where the minimum distance at the closest point between all culture units which are hung perpendicular is 15 cm or more; or
 - (j) 1 km per hectare in any other case.

This amendment comes into operation on the day this notice is published in the Government Gazette.

Dated: 12 March 2024

PROF GAVIN BEGG **Executive Director** Fisheries and Aquaculture Delegate of the Minister for Primary Industries and Regional Development

BUILDING WORK CONTRACTORS ACT 1995

Exemption

TAKE notice that, pursuant to section 45 of the Building Work Contractors Act 1995, I, Rita McPhail as a delegate for the Minister for Consumer and Business Affairs, do hereby exempt the licensee named in Schedule 1 from the application of Division 3 of Part 5 of the above Act in relation to domestic building work described in Schedule 2 and subject to the conditions specified in Schedule 3.

SCHEDULE 1

MICHAEL ALBAN CREAN (BLD 281132)

SCHEDULE 2

Construction of a single storey detached residential dwelling at Allotment 200 Deposited Plan 128277 being a portion of the land described in Certificate of Title Volume 6271 Folio 512, more commonly known as Lot 200, 9 Abbotts Lane, Strathalbyn, SA 5255.

- 1. This exemption is limited to domestic building work personally performed by the licensee in relation to the building work described in Schedule 2.
- This exemption does not apply to any domestic building work the licensee contracts to another building work contractor, for which that contractor is required by law to hold building indemnity insurance.
- That the licensee does not transfer his interest in the land prior to five years from the date of completion of the building work the subject of this exemption, without the prior authorisation of Consumer and Business Services (CBS). Before giving such authorisation, CBS may require the licensee to take any reasonable steps to protect the future purchaser(s) of the property, including but not limited
 - Providing evidence that an adequate policy of building indemnity insurance is in force to cover the balance of the five-year period from the date of completion of the building work the subject of this exemption; Providing evidence of an independent expert inspection of the building work the subject of this exemption;

 - Making an independent expert report available to prospective purchasers of the property; Giving prospective purchasers of the property notice of the absence of a policy of building indemnity insurance.

Dated: 8 March 2024

RITA MCPHAIL Director Customer Service and Transformation Delegate for the Minister for Consumer and Business Affairs

BUILDING WORK CONTRACTORS ACT 1995

Exemption

TAKE notice that, pursuant to section 45 of the *Building Work Contractors Act 1995*, I, Rita McPhail as a delegate for the Minister for Consumer and Business Affairs, do hereby exempt the licensee named in Schedule 1 from the application of Division 3 of Part 5 of the above Act in relation to domestic building work described in Schedule 2 and subject to the conditions specified in Schedule 3.

SCHEDULE 1

ROGER JOHN BEAZLEY (BLD 216349)

SCHEDULE 2

Construction of bathroom and rumpus room within an existing residential dwelling at Allotment 31 Deposited Plan 128404 being a portion of the land described in Certificate of Title Volume 6261 Folio 857, more commonly known as 61 Woodend Road, Sheidow Park SA 5158

SCHEDULE 3

- This exemption is limited to domestic building work personally performed by the licensee in relation to the building work described in Schedule 2.
- This exemption does not apply to any domestic building work the licensee contracts to another building work contractor, for which that contractor is required by law to hold building indemnity insurance.
- 3. That the licensee does not transfer his interest in the land prior to five years from the date of completion of the building work the subject of this exemption, without the prior authorisation of Consumer and Business Services (CBS). Before giving such authorisation, CBS may require the licensee to take any reasonable steps to protect the future purchaser(s) of the property, including but not limited to:
 - Providing evidence that an adequate policy of building indemnity insurance is in force to cover the balance of the five-year period from the date of completion of the building work the subject of this exemption;
 - Providing evidence of an independent expert inspection of the building work the subject of this exemption;
 - Making an independent expert report available to prospective purchasers of the property;
 - Giving prospective purchasers of the property notice of the absence of a policy of building indemnity insurance.

Dated: 8 March 2024

RITA MCPHAIL

Director Customer Service and Transformation

Delegate for the Minister for Consumer and Business Affairs

FIRST NATIONS VOICE ACT 2023

SECTIONS 20 AND 37

First Nations Voice Code of Conduct

Purpose

The First Nations Voice Act 2023 (the Act) provides for a Code of Conduct (the Code) for the Local First Nations Voices and for the State First Nations Voice.

This Code establishes standards for First Nations Voice members' behaviour and conduct, to ensure trust and confidence in the operation of the First Nations Voice from the Aboriginal and Torres Strait Islander people and communities they are elected to represent as well as other members of the public. The Code is also to ensure the safety and wellbeing of First Nations Voice members.

Legislative Basis

This Code, for members of the Voices, is published by the Minister under sections 20(1) and 37(1) of the Act.

Sections 20(2) and 37(2) of the Act states that members of the Local First Nations Voice (Local Voice) and State First Nations Voice (State Voice) must comply with the Code.

A reference in the Code to the "Voices" is a reference to both the State Voice and the Local Voices.

It is the personal responsibility of each member of the Voice to ensure that they are familiar with, and comply with, the standards in the Code at all times.

References

First Nations Voice Act 2023 Public Sector Act 2009 Work Health and Safety Act 2012

Code of Conduct - First Nations Voice

PART 1 - PRINCIPLES

A - Cultural Traditions and Protocols

First Nations people have been practicing, watching, reflecting and strengthening their legal systems for a very long time. This has helped these nations to adapt and change and to survive and thrive for over 60,000 years. Necessarily there are occasions when in the context of their own unique custom, these traditions and protocols can be shared.

B - General Expectations

Members will act in good faith to support the principles and objectives of the Act.

Voice members will, at all times, treat others with respect and courtesy when carrying out functions and activities which are related to the office of a member of a Voice.

Members will not at any time act in a manner that a reasonable person would view as bringing them, or the Voices into disrepute; or that is otherwise improper or disgraceful.

In accordance with sections 19 and 36 of the Act, a member of a Voice must at all times act honestly in the performance of the functions of their office, whether within or outside the State.

Voice members will comply with all legislative requirements of their role and abide by this Code.

In addition to the general expectations, the following headings within Part 2 set out specific behavioral standards with which Voice members must comply.

PART 2 – BEHAVIOURAL STANDARDS

This part of the Code of Conduct sets out the specific behavioural standards with which Members must comply.

A - Conflicts of Interest

Voice members are elected to represent First Nations people within their local community, and if on the State Voice, Aboriginal and Torres Strait Islander people across South Australia. Voice members must therefore not be involved in discussions or decisions where there is a conflict between these official duties and the members' personal, financial or other interests.

A conflict arises when the ability of a member to perform the duties of their role is or could be affected by their personal or financial interest or that of a family member or an associate. This is sometimes referred to as incompatibility between professional duties and personal interests.

There may also be a potential conflict of interest where there is a real or substantial possibility of conflict.

It is not necessary for any person to derive any material or other benefit in order for an actual or potential conflict of interest to exist.

Voice members must:

- avoid conflicts of interest and apparent conflicts of interest between their private interests and their official functions;
- ensure their personal or financial interests do not influence or interfere with the performance of their role;
- declare any actual or potential conflicts of interest as soon as they arise or at the earliest available opportunity to the relevant Presiding Members and Voice Secretariat;
- where necessary, take reasonable steps to resolve any actual or potential conflicts of interest and advise the Presiding Members and Voice Secretariat of the steps taken;
- ensure the interests of family members, friends or associates do not influence the performance of their duties.

B - Use of Public Resources

To support Voice members to undertake their functions, the South Australian government will provide some resources to members. This includes, for example, IT equipment such as laptops. As these are public resources, there are rules about how these resources are used.

Voice members must:

- only use the public resources and equipment provided to them by virtue of their office to carry out their duties and must not use the resources for private benefit;
- follow any guidelines or rules that apply to the use of those resources and equipment;
- take steps to ensure that reasonable care is taken of any public resources and equipment provided;
- inform the Voice Secretariat at the earliest available opportunity of any incident which results in damage to resources;
- return all public resources and equipment provided to them to the Voice Secretariat as soon as a member leaves office.

The Government retains ownership of the public resources provided to First Nations Voice members.

C - Gifts and Benefits

The management of any offers of gifts, benefits and hospitality by elected members is a practical demonstration of integrity, impartiality and accountability. It allows the community to be confident that the Voices are making decisions and providing advice free from favouritism, influence and conflicts of interest.

Voice members must:

- not seek or knowingly accept gifts or benefits for themselves or others that could be reasonably perceived as influencing them in the performance of their functions;
- must take reasonable steps to disclose all gifts and benefits received in connection with their official duties, in accordance with the requirements for the disclosure of pecuniary interests through a register maintained by the Voice Secretariat;
- there is a tradition in Australian First Nations cultures of exchanging gifts of cultural significance, during times when a group or leader visits another group. Such exchanges come from a basis of acknowledging or honoring visitors. In such cases, and out of an abundance of caution, such gifts when presented to Voice members should be disclosed in a register maintained by the Voice Secretariat.

D - Confidentiality

Voice members may receive information that is confidential. It is important that confidentiality requirements are respected.

Voice members must:

- not disclose information about issues, facts and circumstances that they know is confidential or where a reasonable person in the circumstances would know the information is confidential:
- not use information obtained in confidence or in the course of their duties for their private benefit or the benefit of others:
- not access or attempt to access confidential information other than in connection with the performance of their duties and/or as authorised by their Presiding Members.

E - Respectful Interactions

It is important that Voice members behave respectfully and professionally when undertaking their duties.

Voice members must:

- take reasonable steps to understand their behavioural obligations when carrying out their functions and activities;
- act in a reasonable, respectful and non-discriminatory way when dealing with people;
- not engage in conduct that would amount to bullying or harassment;
- not engage in conduct that would amount to sexual harassment;
- not engage in conduct that would amount to discrimination;
- not engage in conduct that would amount to victimization.

F - Health, Safety and Wellbeing

It is important that people's health, safety and wellbeing is properly considered when they are carrying out activities relating to their roles.

Voice members must:

- ensure so far as is reasonably practicable the health and safety of themselves and others when carrying out functions and activities which are relevant or related to the office of a member of a Voice;
- eliminate or minimise risks so far as is reasonably practicable for health and safety matters within their influence or control;
- take reasonable steps to ensure their acts or omissions do not adversely affect the health, safety and wellbeing of others when carrying out functions and activities which are relevant or related to the office of a member of a Voice;
- consult and cooperate with the Voice Secretariat to take reasonable steps to create a safe workplace for any workers as defined under the *Work Health and Safety Act 2012* (including volunteers) who perform duties for the Voices.

G - Public Comment

The Voices may be asked for public comment on various topics relating to their

operations. Voice members must:

- not make public comments or statements purporting to be on behalf of the Voice unless they are authorised to do so by the Presiding Members of the Voice they represent;
- if making comments in a private capacity on matters relating to their Voice, clearly convey that the comments are being made in their private capacity and not as a Voice member:
- when speaking in a private capacity, adhere to the confidentiality requirements set out in this code and legislation.

PART 3 - REMOVAL FROM OFFICE

The Code sets out clear standards of behaviour for members of the Voices.

A breach of this Code or non-compliance with this Code may provide grounds for removal from office by the Governor at the written request of the State Voice under section 14(2)(d) or 27(2)(d) of the Act.

Not all breaches of the Code will result in removal from office. This does not, however, mean that compliance with Code should be treated as optional.

Members of the Voices will at the earliest possible opportunity advise a Presiding Member of their Local Voice if they are charged with a criminal offence where the member, if convicted of the alleged offence is liable to be imprisoned (including a suspended period of imprisonment), fined, or if the offence is considered a serious offence.

Dated: 12 March 2024

HON KYAM MAHER MLC Minister for Aboriginal Affairs

FISHERIES MANAGEMENT (PRAWN FISHERIES) REGULATIONS 2017

Amended March 2024 Fishing for the Spencer Gulf Prawn Fishery

TAKE NOTE that pursuant to regulation 10 of the Fisheries Management (Prawn Fisheries) Regulations 2017, the notice dated 22 September 2023 on page 3296 of the South Australian Government Gazette on 28 September 2023 prohibiting fishing activities in the Spencer Gulf Prawn Fishery, is hereby varied such that it will not be unlawful for a person fishing pursuant to a Spencer Gulf Prawn Fishery licence to use prawn trawl nets in the areas specified in Schedule 1, during the period specified in Schedule 2, and under the conditions specified in Schedule 3.

SCHEDULE 1

The waters of the Spencer Gulf Prawn Fishery:

a) Except the Northern Closure area, which is defined as the area north of the following index points:

1.	33	0	45.00	S	137	0	44.00	Е
2.	33	0	37.00	S	137	0	32.70	E
3.	33	0	46.00	S	137	0	29.25	E
4.	33	0	47.50	S	137	0	32.00	E
5.	33	0	54.50	S	137	0	29.50	E
6.	33	0	50.00	S	137	0	21.00	E
7.	33	0	54.00	S	137	0	09.00	E
8.	33	0	57.80	S	137	0	11.40	E
9.	34	0	18.00	S	136	0	59.00	E
10.	34	0	18.00	S	136	0	55.00	E
11.	34	0	22.00	S	136	0	52.00	E
12.	34	0	22.00	S	136	0	42.00	E
13.	34	0	07.50	S	136	0	45.50	E
14.	34	0	05.00	S	136	0	49.90	E
15.	34	0	02.40	S	136	0	47.50	E
16.	33	0	59.50	S	136	0	53.20	E
17.	34	0	01.70	S	136	0	55.50	E
18.	33	0	58.00	S	137	0	01.00	E
19.	33	0	55.50	S	136	0	59.50	E
20.	33	0	57.40	S	136	0	55.70	E
21.	33	0	56.50	S	136	0	55.00	E
22.	33	0	58.00	S	136	0	52.00	E
23.	33	0	49.40	S	136	0	43.50	E

b) E	Except the Arno Bay	Closure area,	which is defined as the	e waters contained	within the following index poin	its:
------	---------------------	---------------	-------------------------	--------------------	---------------------------------	------

1.	33	0	59.00	S	136	0	42.24	\mathbf{E}
2.	33	0	59.60	S	136	0	42.60	Е
3.	34	0	00.70	S	136	0	40.60	Е
4.	34	0	00.10	S	136	0	40.10	E

c) Except the Wardang Closure area, which is defined as the waters contained within the following index points:

1.	34	0	10.00	S	137	0	28.00	E
2.	34	0	21.00	S	137	0	12.00	E
3.	34	0	45.00	S	137	0	15.00	E
4.	34	0	48.53	S	137	0	09.45	E
5.	34	0	48.53	S	137	0	06.00	E
6.	34	0	50.75	S	137	0	06.00	E
7.	34	0	54.00	S	137	0	01.00	E

Except the Corny closure area, which is defined as the waters within and bounded by the following closure index points:

1.	34	0	27.00	S	136	0	53.00	Е
2.	34	0	27.00	S	137	0	02.00	Е
3.	34	0	35.00	S	136	0	56.00	Е
4.	34	0	48.60	S	136	0	52.00	E
5.	34	0	54.00	S	136	0	52.00	Е
6.	34	0	54.00	S	136	0	48.50	Е
7.	34	0	49.50	S	136	0	48.50	Е
8.	34	0	49.50	S	136	0	40.50	Е
9.	34	0	39.50	S	136	0	40.50	E

Then back to point 1

e) Except the Illusions closure area, which is defined as the waters contained within the following closure index points:

1.	33	0	28.80	S	137	0	32.2	E
2.	33	0	28.30	S	137	0	33.2	E
3.	33	0	28.85	S	137	0	33.5	E
4.	33	0	29.40	S	137	0	32.5	Е

Then back to point 1

Except the Jurassic Park closure area, which is defined as the waters contained within the following closure index points:

1.	33	0	54.90	S	137	0	17.60	Е
2.	33	0	54.40	S	137	0	19.40	E
3.	33	0	54.70	S	137	0	19.60	E
4.	33	0	55.20	S	137	0	17.80	E

Then back to point 1

g) Except the Estelle Star closure area, which is defined as the waters contained within the following closure index points:

1.	33	0	58.8	S	136	0	49.8	Е
2.	33	0	58.2	S	136	0	51	Е
3.	33	0	59.1	S	136	0	51.7	Е
4.	33	0	59.8	S	136	0	50.4	Е

Then back to point 1

SCHEDULE 2

Commencing at sunset on 11 March 2024 and ending at sunrise on the 20 March 2024.

SCHEDULE 3

- Each The coordinates in Schedule 1 are defined as degrees decimal minutes and are based on the World Geodetic System 1984 (WGS 84).
- No fishing activity may be undertaken between the prescribed times of sunrise and sunset for Adelaide (as published in the South Australian Government Gazette pursuant to the requirements of the *Proof of Sunrise and Sunset Act 1923*) during the period specified in Schedule 2.
- 3. Fishing must cease:
 - a. in the fishing area known as Northern & Inshore Wallaroo (the 'Mid/North Gulf' area, as described on page 40 of the Management Plan for the South Australian Commercial Spencer Gulf Prawn Fishery October 2020) if the average catch per vessel, per night (based on the best information available to the committee at sea) drops below 500kg or after three nights (whichever comes first); and
 - in the fishing area known as Southern Wallaroo & North End (the 'Mid/North Gulf' area) if the average catch per vessel, per night (based on the best information available to the committee at sea) drops below 500kg or after five nights (whichever comes first); and
 - c. in the fishing area known as the 'Southern Gulf' area (as described on page 40 of the Management Plan for the South Australian Commercial Spencer Gulf Prawn Fishery October 2020) if the average catch per vessel over two consecutive nights (based on the best information available to the committee at sea) falls below 350kg.

- 4. Based on the best information available from the fleet, fishing must cease in an area in the Mid/North Gulf if the average prawn bucket count exceeds 240 prawns per 7kg; or in an area in the Southern Gulf if the average prawn bucket count exceeds 260 prawns per 7kg.
- 5. No fishing activity may occur without the authorisation of Coordinator at Sea, Ashley Lukin, or other nominated Coordinator at Sea appointed by the Spencer Gulf and West Coast Prawn Association.
- 6. The authorisation of the Coordinator at Sea must be in writing, signed and record the day, date, and permitted fishing area within the waters of Schedule 1 in the form of a notice sent to the fishing fleet or vary an earlier authorisation issued by the Coordinator at Sea.
- The Coordinator at Sea must cause a copy of any authorisation for fishing activity or variation of same, made under this notice to be emailed to the Prawn Fisheries Manager immediately after it is made.
- 8. The Spencer Gulf and West Coast Prawn Association must keep records of all authorisations issued pursuant to this notice.

Dated: 11 March 2024

Coordinator at Sea, Spencer Gulf & West Coast Prawn Association Inc. Delegate of the Minister for Primary Industries and Regional Development.

FISHERIES MANAGEMENT (PRAWN FISHERIES) REGULATIONS 2017

Amended March 2024 Fishing for the West Coast Prawn Fishery

TAKE notice that pursuant to regulation 10 of the Fisheries Management (Prawn Fisheries) Regulations 2017, the notice dated 22 September 2023 on page 3296 of the South Australian Government Gazette of 28 September 2023, prohibiting fishing activities in the West Coast Prawn Fishery is HEREBY varied such that it will not be unlawful for a person fishing pursuant to a West Coast Prawn Fishery licence to use prawn trawl nets in the areas specified in Schedule 1, during the period specified in Schedule 2, and under the conditions specified in Schedule 3.

SCHEDULE 1

The waters of the West Coast Prawn Fishery excluding Ceduna as defined in the West Coast Prawn Fishery Harvest Strategy.

SCHEDULE 2

Commencing at sunset on 8 March 2024 and ending at sunrise on 19 March 2024.

SCHEDULE 3

- 1. Each licence holder of a fishing licence undertaking fishing activities pursuant to this notice must ensure that a representative sample of catch (a 'bucket count') is taken at least 3 times per night during the fishing activity.
- 2. Each 'bucket count' sample must be accurately weighed to 7kg where possible and the total number of prawns contained in the bucket must be recorded on the daily catch and effort return.
- 3. Fishing must cease if one of the following limits is reached:
 - A total of 14 nights of fishing are completed.
 - b.
 - The average catch per vessel, per night (for all 3 vessels) drops below 300 kg for two consecutive nights.

 The average 'bucket count' for all vessels exceeds 240 prawns per 7kg bucket on any single fishing night in the Coffin Bay area.

 The average 'bucket count' for all vessels exceeds 250 prawns per 7kg bucket on any single fishing night in the Venus Bay area.

 - The average 'bucket count' for all vessels exceeds 270 prawns per 7kg bucket on any single fishing night in the Corvisart Bay
 - The average catch for all three vessels exceeds the 6 tonne catch cap in the Corvisart Bay area. f.
- 4. Each licence holder, or registered master of a fishing license undertaking fishing activities must provide a daily report by telephone or SMS message, via a nominated representative, to the Department of Primary Industries and Regions, Prawn Fishery Manager, providing the following information for all vessels operating in the fishery from the previous nights fishing:
 - average prawn catch; and
 - h. the average prawn 'bucket count'
- 5. No fishing activity may be undertaken after the expiration of 30 minutes from the prescribed time of sunrise and no fishing activity may be undertaken before the prescribed time of sunset for Adelaide (as published in the South Australian Government Gazette pursuant to the requirements of the Proof of Sunrise and Sunset Act 1923) during the period specified in Schedule 2.

Dated: 8 March 2024

STEVE SHANKS A/Prawn Fishery Manager Delegate of the Minister for Primary Industries and Regional Development

FISHERIES MANAGEMENT (PRAWN FISHERIES) REGULATIONS 2017

Amended March 2024 Survey in the West Coast Prawn Fishery

TAKE notice that pursuant to regulation 10 of the Fisheries Management (Prawn Fisheries) Regulations 2017, the notice dated 22 September 2023 on page 3296 of the South Australian Government Gazette of 28 September 2023, prohibiting fishing activities in the West Coast Prawn Fishery is HEREBY varied such that it will not apply to the holders of a West Coast Prawn Fishery licence issued pursuant to the Fisheries Management (Prawn Fisheries) Regulations 2017 listed in Schedule 1 or their register master insofar as they may use prawn trawl nets in accordance with the conditions of their fishery licence for the purpose of undertaking a prawn survey during the period specified in Schedule 2, subject to the conditions contained in Schedule 3 unless this notice is varied or revoked.

SCHEDULE 1

Licence Number	Licence Holder / Master	Boat Name	Trawl Survey Area
D02	Kontias Developments /Danny Reid	Lincoln Lady	Venus Bay

SCHEDULE 2

Commencing at sunset on 7 March 2024 and ending at sunrise on 8 March 2024.

SCHEDULE 3

- 1. The licence holder listed in Schedule 1 or their registered master must operate within the trawl survey area nominated in the table in Schedule 1.
- For the purposes of this notice the trawl survey areas cannot include any waters of a habitat protection zone or a sanctuary zone of a marine park established under the Marine Parks Act 2007.
- 3. The registered master must keep a 'skippers log' to record catch information during the survey.
- 4. All fish, other than King Prawns, Southern Calamari, Gould's Squid, Scallops, Octopus and Balmain Bugs taken during the exempted activity for survey purposes, are to be returned to the water immediately after capture.
- 5. The licence holders listed in Schedule 1 or their registered master must comply with all regulations and conditions that apply to fishing activities undertaken pursuant to their licence, in addition to the conditions imposed by this exemption.
- 6. While engaged in fishing activities or unloading the survey catch, the licence holder listed in Schedule 1 or their register master must have a copy of this notice on board the boat or near his person. This notice must be produced to a Fisheries Officer if requested.
- 7. The licence holders listed in Schedule 1 or their registered master must not contravene or fail to comply with the *Fisheries Management Act 2007*, or any other regulations made under that Act except where specifically exempted by this notice.

This notice does not purport to override the provisions or operation of any other Act including, but not limited to, the *Marine Parks Act* 2007. The notice holder and his agents must comply with any relevant regulations, permits, requirements and directions from the Department for Environment and Water when undertaking activities within a marine park.

Dated: 7 March 2024

STEVE SHANKS
A/Prawn Fishery Manager
Delegate of the Minister for Primary Industries and Regional Development

FISHERIES MANAGEMENT (PRAWN FISHERIES) REGULATIONS 2017

Revocation notice: March 2024 West Coast Prawn Fishery Fishing Run

TAKE NOTE that the notice made under Section 10 of the *Fisheries Management (Prawn Fisheries) Regulations 2017* dated 1 March 2024, on page 389 of the South Australian Government Gazette of 7 March 2024, being the second notice on this page, referring to the March 2024 fishing in the West Coast Prawn Fishery, is hereby revoked pursuant to Section 10(1)(b) of the *Fisheries Management (Prawn Fisheries) Regulations 2017* effective as of 7 March 2024.

Dated: 7 March 2024

STEVE SHANKS
A/Prawn Fishery Manager
Delegate of the Minister for Agriculture, Food and Fisheries

FISHERIES MANAGEMENT (PRAWN FISHERIES) REGULATIONS 2017

Revocation notice: Survey in the West Coast Prawn Fishery

TAKE NOTE that the notice made under Section 10 of the *Fisheries Management (Prawn Fisheries) Regulations 2017* dated 1 March 2024, on page 389 of the South Australian Government Gazette of 7 March 2024, being the third notice on this page, referring to the March 2024 survey in the West Coast Prawn Fishery, is hereby revoked pursuant to Section 10 (1)(b) of the *Fisheries Management (Prawn Fisheries) Regulations 2017* effective as of 7 March 2024.

Dated: 7 March 2024

STEVE SHANKS
A/Prawn Fishery Manager
Delegate of the Minister for Agriculture, Food and Fisheries

FISHERIES MANAGEMENT ACT 2007

SECTION 115

Exemption No. ME9903297

TAKE NOTICE that pursuant to section 115 of the *Fisheries Management Act 2007* (the Act), Professor Sabine Dittmann (the 'exemption holder') of Flinders University, Sturt Road, Bedford Park, and her nominated agents, are exempt from Section 70 of the *Fisheries Management Act 2007*, Regulation 5(a) and clauses 42, 74, 113(1)(a) and 116 of Schedule 6 of the *Fisheries Management (General) Regulations 2017* in the waters specified in Schedule 1 but only insofar as they are for the purposes of activities specified in Schedule 2, using the gear specified in Schedule 3, (the 'exempted activity'), subject to the conditions specified in Schedule 4, from 9 March 2024 until 8 March 2025, unless varied or revoked earlier.

SCHEDULE 1

All waters of South Australia, including the River Murray Protection Area, excluding aquatic reserves (unless otherwise authorised under the Act) and sanctuary and restricted access zones of marine parks (unless otherwise authorised under the *Marine Parks Act 2007*) and the Adelaide Dolphin Sanctuary (unless otherwise authorised by the Minister's delegate under the *Adelaide Dolphin Sanctuary Act 2005*.

SCHEDULE 2

The research activities entitled:

- 1. Ecological assessments in the Coorong Long-term monitoring of benthic macroinvertebrates as part of 'The Living Murray Condition Monitoring' and "Healthy Coorong Healthy Basin" Program.
- 2. Mudflat biodiversity and condition monitoring in Gulf St Vincent, South Australia.
- 3. Biodiversity benefits of Blue Carbon ecosystem restoration in upper Gulf St Vincent, South Australia.
- 4. Assessing the ecosystem health of Coffin Bay through sediment and benthic sampling.

SCHEDULE 3

- 10 x Plastic Corer, Hand Held, PVC: 10 cm diameter, 20 cm height
- 1 x Ekman Grab: 15 cm x 15 cm, 20 cm height
- 10 x Emergence Traps: 20 cm by 20 cm
- 12 x Fyke Nets: 3 m wing, 5.6 m funnel, 0.6 m hoop diameter, 8 mm mesh size 1 x Sweep Net (hand held butterfly net): 45cm diameter, 1mm mesh size
- 12 x Box Traps: 47 cm length, 25 cm width, 2-3 mm mesh size
- 8 x UBRUV/BRUV (Remote underwater video): 35 cm x 35 cm 2 x Underwater Imaging Sonar: 12.5 cm (L) x 12.2 cm (W) x 6.2 cm (H)

SCHEDULE 4

- 1. The nominated agents of the exemption holder are:
 - Laura Schroder Flinders University
 - Kieren Beaumont Flinders University
 - Anthony Newbery Flinders University
 - Noah Morris Flinders University
 - James Stangoulis Flinders University
 - Troy Gaston University of Newcastle Qifeng Ye SARDI

 - David Short SARDI

The nominated agents may be assisted by research assistants and students under their direct supervision.

- 2. The exemption holder will be deemed responsible for the conduct of all persons conducting the research activities under this notice. Any person conducting research activities under this exemption must have been provided with a copy of this notice, and have signed it to confirm that they have read, understood it, and agreed to act in accordance with the conditions under it.
- Any equipment used to collect and hold marine organisms during the exempted activity must be decontaminated prior to and after undertaking the research activities.
- 4. The exemption holder and their nominated agents may only retain the following fish species as part of the exempted activity:

Common name	Scientific name	Quantity (up to)
Small-mouth Hardyhead	Atherinosoma microstoma	135
Yellow-eyed Mullet	Aldrichetta forsteri	135
Congoli	Pseudaphritis urvillii	45
Black Bream	Acanthopagrus butcheri	45
King George Whiting	Sillginodes punctatus	45
Mulloway	Argyrosomus japonicus	45

- 5. The exemption holder and their nominated agents may retain invertebrate species but only so far as they are relevant to a research project listed in Schedule 2.
- All species caught pursuant to this notice that are not being collected for scientific, education or research purposes must be returned to the water as soon as practicable, except for species declared as noxious under the Act. Noxious species must not be returned to the water and must be humanely destroyed.
- 7. The exemption holder and their nominated agents may only take, possess, or control exotic organisms or noxious species in conjunction with a Ministerial permit issued under section 78 of the Fisheries Management Act 2007.
- All protected species incidentally taken while undertaking the exempted activity must be returned to the water as soon as practicable. Protected species must not be retained.
- 9. Fyke nets and emergence traps must be retrieved at least every 15 hours.
- 10. The specimens collected by the exemption holder are for scientific, education or research purposes only and must not be sold or
- 11. The Ministerial exemption holder must not collect specimens for aquaculture research purposes pursuant to this notice.
- 12. Specimens collected pursuant to this notice must not be released into waters of the State once they have been kept separate to their natural environment.
- 13. The Ministerial exemption holder or agents must not conduct any other fishing activity, including recreational fishing whilst undertaking the exempted activity.
- 14. The exemption holder and their nominated agents may only engage in research activities in an aquatic reserve in conjunction with a Ministerial permit issued under sections 76 or 77 of the Fisheries Management Act 2007.
- 15. Before commencing any exempted activity under this notice within the Adelaide Dolphin Sanctuary, the exemption holder or her agents must provide notification of intended dates and times of the activity to:
 - Jon Emmett, Regional Coordinator Marine Parks: jon.emmett@sa.gov.au
- 16. At least 1 hour before conducting an exempted activity, the exemption holder or nominated agent must contact the Department of Primary Industries and Regions (PIRSA) Fishwatch on **1800 065 522** and answer a series of questions about the exempted activity. The exemption holder or nominated agent will need to have a copy of this notice in their possession at the time of making the call and be able to provide information about the area and time of the exempted activity, the specific gear to be used, vehicles and/or boats involved, the number of permit holders undertaking the exempted activity and other related questions.
- 17. The exemption holder must provide a report in writing detailing the activities carried out pursuant to this notice to PIRSA, Fisheries and Aquaculture (GPO Box 1625, ADELAIDE SA 5001) within 14 days of the activity being completed with the following details:
 - the date and location of sampling;
 - the gear used;
 - the number and description of all species caught and their fate;
 - the number and description of any samples/biopsies collected;
 - any interactions with protected species and their fate; and
 - any other information regarding size, breeding or anything deemed relevant or of interest that is able to be volunteered.

- 18. While engaging in the exempted activity, the exemption holder and nominated agents must be in possession of a signed copy of this exemption. Such exemption must be produced to a PIRSA Fisheries Officer if requested.
- 19. The exemption holder, or agent must not contravene or fail to comply with the Act or any regulations made under the Act, except where specifically exempted by this notice.

This notice does not purport to override the provisions or operation of any other Act including, but not limited to, the *Marine Parks Act* 2007, the *River Murray Act* 2003 or the *Adelaide Dolphin Sanctuary Act* 2005. The exemption holder and her agents must comply with any relevant regulations, permits, requirements and directions from the Department for Environment and Water when undertaking activities within a marine park.

Dated: 8 March 2024

PROF GAVIN BEGG
Executive Director
Fisheries and Aquaculture
Delegate of the Minister for Primary Industries and Regional Development

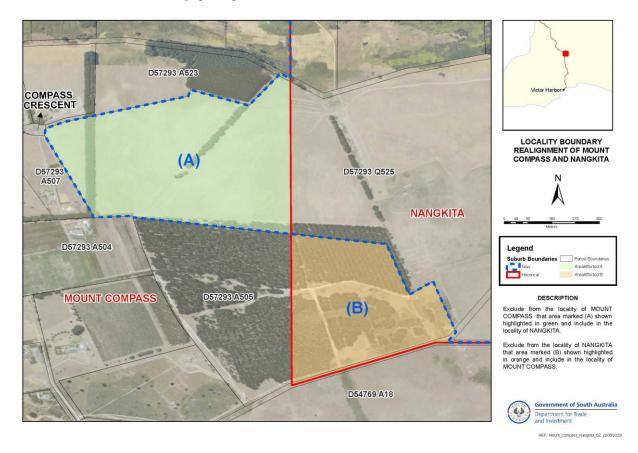
GEOGRAPHICAL NAMES ACT 1991

Notice to Alter the Boundary of a Place

NOTICE is hereby given that, pursuant to section 11B(1)(b) of the *Geographical Names Act 1991*, I, BRADLEY SLAPE, Surveyor-General and Delegate appointed by the Honourable Nick Champion MP, Minister for Planning, Minister of the Crown to whom the administration of the *Geographical Names Act 1991* is committed, DO HEREBY:

- Alter the locality boundary between Mount Compass and Nangkita to exclude that area marked (A), highlighted in green as shown on the
 plan, from the bounded locality of MOUNT COMPASS and include that area in the locality of NANGKITA.
- Alter the locality boundary between Mount Compass and Nangkita to exclude that area marked (B), highlighted in orange as shown on
 the plan, from the bounded locality of NANGKITA and include that area in the locality of MOUNT COMPASS.

This notice is to take effect immediately upon its publication in the Government Gazette.



Dated: 14 March 2024

B. J. SLAPE Surveyor-General

DTI: 2021/03842/01

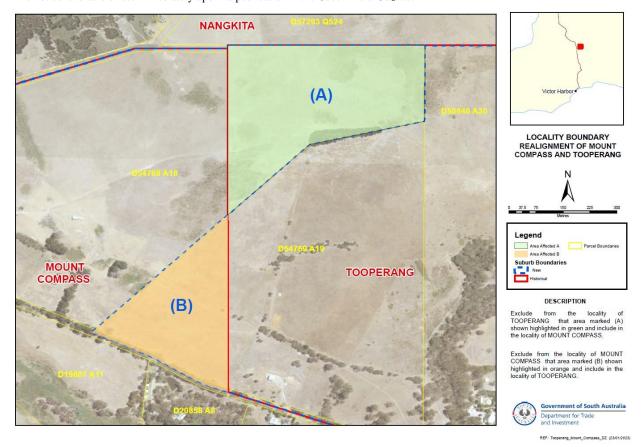
GEOGRAPHICAL NAMES ACT 1991

Notice to Alter the Boundary of a Place

NOTICE is hereby given that, pursuant to section 11B(1)(b) of the *Geographical Names Act 1991*, I, BRADLEY SLAPE, Surveyor-General and Delegate appointed by the Honourable Nick Champion MP, Minister for Planning, Minister of the Crown to whom the administration of the *Geographical Names Act 1991* is committed, DO HEREBY:

- Alter the locality boundary between Mount Compass and Tooperang to exclude that area marked (A), highlighted in green as shown on the plan, from the bounded locality of **TOOPERANG** and include that area in the locality of **MOUNT COMPASS**.
- Alter the locality boundary between Mount Compass and Tooperang to exclude that area marked (B), highlighted in orange as shown on
 the plan, from the bounded locality of MOUNT COMPASS and include that area in the locality of TOOPERANG.

This notice is to take effect immediately upon its publication in the Government Gazette.



Dated: 14 March 2024

B. J. SLAPE Surveyor-General

DTI: 2021/03842/01

HOUSING IMPROVEMENT ACT 2016

Rent Control

The Minister for Human Services Delegate in the exercise of the powers conferred by the *Housing Improvement Act 2016*, does hereby fix the maximum rental per week which shall be payable subject to Section 55 of the *Residential Tenancies Act 1995*, in respect of each house described in the following table. The amount shown in the said table shall come into force on the date of this publication in the *Gazette*.

Address of Premises	Allotment Section	Certificate of Title Volume/Folio	Maximum Rental per week payable
42 Gilles Street, Adelaide SA 5000	Lot 7 Community Plan 21438 Hundred of Adelaide	CT 5882/73	\$405.00

Dated: 14 March 2024

CRAIG THOMPSON
Housing Regulator and Registrar
Housing Safety Authority, SAHA
Delegate of Minister for Human Services

HOUSING IMPROVEMENT ACT 2016

Rent Control Revocations

Whereas the Minister for Human Services Delegate is satisfied that each of the houses described hereunder has ceased to be unsafe or unsuitable for human habitation for the purposes of the *Housing Improvement Act 2016*, notice is hereby given that, in exercise of the powers conferred by the said Act, the Minister for Human Services Delegate does hereby revoke the said Rent Control in respect of each property.

Address of Premises	Allotment Section	Certificate of Title Volume/Folio
561A Paracombe Road, Paracombe SA 5132 (PKA Lot 20)	Allotment 200 Deposited Plan 95203 Hundred of Yatala	CT6158/18
6 Cresdee Road, Campbelltown SA 5074	Allotment 273 Deposited Plan 3579 Hundred of Adelaide	CT 5575/231

Dated: 14 March 2024

CRAIG THOMPSON Housing Regulator and Registrar Housing Safety Authority, SAHA Delegate of Minister for Human Services

LAND ACQUISITION ACT 1969

SECTION 16

Form 5—Notice of Acquisition

1. Notice of acquisition

The Commissioner of Highways (the Authority), of 83 Pirie Street, Adelaide SA 5000, acquires the following interests in the following land: Comprising an unencumbered estate in fee simple in that piece of land being the whole of Allotment 18 in Deposited Plan 1999 comprised in Certificate of Title Volume 5393 Folio 139.

This notice is given under Section 16 of the Land Acquisition Act 1969.

2. Compensation

A person who has or had an interest consisting of native title or an alienable interest in the land that is divested or diminished by the acquisition or the enjoyment of which is adversely affected by the acquisition who does not receive an offer of compensation from the Authority may apply to the Authority for compensation.

2A. Payment of professional costs relating to acquisition (Section 26B)

If you are the owner in fee simple of the land to which this notice relates, you may be entitled to a payment of up to \$10,000 from the Authority for use towards the payment of professional costs in relation to the acquisition of the land.

Professional costs include legal costs, valuation costs and any other costs prescribed by the Land Acquisition Regulations 2019.

3. Inquiries

Inquiries should be directed to: William Ridgway

GPO Box 1533 Adelaide SA 5001 Telephone: 08 7133 2465

Dated: 12 March 2024

The Common Seal of the COMMISSIONER OF HIGHWAYS was hereto affixed by authority of the Commissioner in the presence of:

ROCCO CARUSO Manager, Property Acquisition (Authorised Officer) Department for Infrastructure and Transport

DIT 2022/02876/01

LAND ACQUISITION ACT 1969

SECTION 16

Form 5—Notice of Acquisition

1. Notice of acquisition

The Commissioner of Highways (the Authority), of 83 Pirie Street, Adelaide SA 5000, acquires the following interests in the following land:

Comprising an estate in fee simple in that piece of land being the whole of Allotment 101 in Deposited Plan 29220 comprised in Certificate of Title Volume 6242 Folio 887, subject to right(s) of way with limitations over the land marked B (TG 10096712) together with free and unrestricted right(s) of way over the land marked A.

This notice is given under Section 16 of the Land Acquisition Act 1969.

2. Compensation

A person who has or had an interest consisting of native title or an alienable interest in the land that is divested or diminished by the acquisition or the enjoyment of which is adversely affected by the acquisition who does not receive an offer of compensation from the Authority may apply to the Authority for compensation.

2A. Payment of professional costs relating to acquisition (Section 26B)

If you are the owner in fee simple of the land to which this notice relates, you may be entitled to a payment of up to \$10,000 from the Authority for use towards the payment of professional costs in relation to the acquisition of the land.

Professional costs include legal costs, valuation costs and any other costs prescribed by the Land Acquisition Regulations 2019.

3. Inquiries

Inquiries should be directed to: Petrula Pettas

GPO Box 1533 Adelaide SA 5001 Telephone: 08 7133 2457

Dated: 12 March 2024

The Common Seal of the COMMISSIONER OF HIGHWAYS was hereto affixed by authority of the Commissioner in the presence of:

ROCCO CARUSO Manager, Property Acquisition (Authorised Officer) Department for Infrastructure and Transport

DIT 2022/02743/01

LAND ACQUISITION ACT 1969

SECTION 16

Form 5—Notice of Acquisition

1. Notice of acquisition

The Commissioner of Highways (the Authority), of 83 Pirie Street, Adelaide SA 5000, acquires the following interests in the following land: Comprising an estate in fee simple in that piece of land being the whole of Unit 13 in Strata Plan 10194 comprised in Certificate of Title Volume 5026 Folio 481, together with free and unrestricted right(s) of way over the land marked A on SP 10194.

This notice is given under Section 16 of the Land Acquisition Act 1969.

2. Compensation

A person who has or had an interest consisting of native title or an alienable interest in the land that is divested or diminished by the acquisition or the enjoyment of which is adversely affected by the acquisition who does not receive an offer of compensation from the Authority may apply to the Authority for compensation.

2A. Payment of professional costs relating to acquisition (Section 26B)

If you are the owner in fee simple of the land to which this notice relates, you may be entitled to a payment of up to \$10,000 from the Authority for use towards the payment of professional costs in relation to the acquisition of the land.

Professional costs include legal costs, valuation costs and any other costs prescribed by the Land Acquisition Regulations 2019.

3. Inquiries

Inquiries should be directed to: Rob Gardner

GPO Box 1533 Adelaide SA 5001 Telephone: 08 7133 2415

Dated: 12 March 2024

The Common Seal of the COMMISSIONER OF HIGHWAYS was hereto affixed by authority of the Commissioner in the presence of:

ROCCO CARUSO
Manager, Property Acquisition
(Authorised Officer)
Department for Infrastructure and Transport

DIT 2023/01368/01

LAND ACQUISITION ACT 1969

SECTION 16

Form 5—Notice of Acquisition

1. Notice of acquisition

The Commissioner of Highways (the Authority), of 83 Pirie Street, Adelaide SA 5000, acquires the following interests in the following land: Comprising an estate in fee simple in that piece of land being the whole of Unit 6 in Strata Plan 10194 comprised in Certificate of Title Volume 5026 Folio 474, together with free and unrestricted right(s) of way over the land marked A on SP 10194.

This notice is given under Section 16 of the Land Acquisition Act 1969.

2. Compensation

A person who has or had an interest consisting of native title or an alienable interest in the land that is divested or diminished by the acquisition or the enjoyment of which is adversely affected by the acquisition who does not receive an offer of compensation from the Authority may apply to the Authority for compensation.

2A. Payment of professional costs relating to acquisition (Section 26B)

If you are the owner in fee simple of the land to which this notice relates, you may be entitled to a payment of up to \$10,000 from the Authority for use towards the payment of professional costs in relation to the acquisition of the land.

Professional costs include legal costs, valuation costs and any other costs prescribed by the Land Acquisition Regulations 2019.

3. Inquiries

Inquiries should be directed to: William Ridgway

GPO Box 1533 Adelaide SA 5001 Telephone: 08 7133 2465

Dated: 12 March 2024

The Common Seal of the COMMISSIONER OF HIGHWAYS was hereto affixed by authority of the Commissioner in the presence of:

ROCCO CARUSO
Manager, Property Acquisition
(Authorised Officer)
Department for Infrastructure and Transport

DIT 2023/01361/01

LAND ACQUISITION ACT 1969

SECTION 16

Form 5—Notice of Acquisition

1. Notice of acquisition

The Commissioner of Highways (the Authority), of 83 Pirie Street, Adelaide SA 5000, acquires the following interests in the following land: Comprising the entirety of the right, estate or interest of Elizabeth Stone whether as lessee, as sub-lessee or as licensee or otherwise in

that piece of land, being the whole of Allotment 17 in Deposited Plan 1999 comprised in Certificate of Title Volume 6133 Folio 243.

This notice is given under Section 16 of the Land Acquisition Act 1969.

2. Compensation

A person who has or had an interest consisting of native title or an alienable interest in the land that is divested or diminished by the acquisition or the enjoyment of which is adversely affected by the acquisition who does not receive an offer of compensation from the Authority may apply to the Authority for compensation.

2A. Payment of professional costs relating to acquisition (Section 26B)

If you are the owner in fee simple of the land to which this notice relates, you may be entitled to a payment of up to \$10,000 from the Authority for use towards the payment of professional costs in relation to the acquisition of the land.

Professional costs include legal costs, valuation costs and any other costs prescribed by the Land Acquisition Regulations 2019.

3. Inquiries

Inquiries should be directed to: Rob Gardner

GPO Box 1533 Adelaide SA 5001 Telephone: 08 7133 2465

Dated: 12 March 2024

The Common Seal of the COMMISSIONER OF HIGHWAYS was hereto affixed by authority of the Commissioner in the presence of:

ROCCO CARUSO Manager, Property Acquisition (Authorised Officer) Department for Infrastructure and Transport

DIT 2022/02883/01

MAJOR EVENTS ACT 2013

SECTION 6B

Declaration of a Major Event

PURSUANT to section 6B of the *Major Events Act 2013*, I, Hon. Zoe Bettison MP, Minister for Tourism declare the 2024 LIV Golf Adelaide tournament to be held from 24 to 28 April to be declared a major event.

By virtue of the provisions of the Major Events Act 2013, I do hereby:

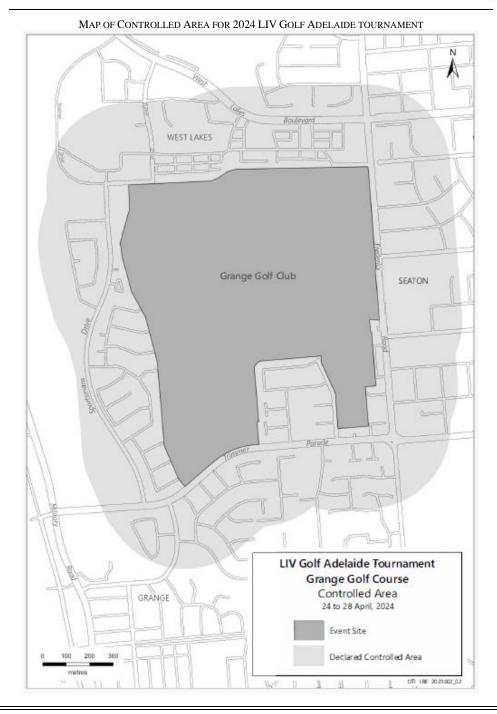
- 1. Declare the 2024 LIV Golf Adelaide tournament to be a major event for the purposes of the Act.
- 2. Specify the major event period for the event to be 24 to 28 April 2024 inclusive.
- 3. Declare the major event venue to be Grange Golf Club shown as the "Event Site" in the map.
- 4. Declare that any public place or part of a public place that is within 350 metres from the boundary of the Grange Golf Club is a controlled area for the event, shown as "Declared Controlled Area" in the map.
- 5. Designate LIV Golf Events Ltd to be the event organisers for the event.
- 6. Declare that the following provisions of Part 3 of the Act apply to the event, the major event venue for the event and the controlled area for the event:
 - a. Section 8.
 - b. Section 10.
 - c. Section 11.d. Section 12.
 - e. Section 12.
 - f. Section 14.

7. Being satisfied that the title 'LIV Golf Adelaide' and the logo as it appears below are sufficiently connected with the identity and conduct of the major event, and that the event has commercial arrangements that are likely to be adversely affected by unauthorised use of the title and logo, I hereby declare, pursuant to section 14(1) of the Act, that 'LIV Golf Adelaide' is an official title and the logo as it appears below is an official logo in respect of the event.



Dated: 12 March 2024

HON ZOE BETTISON MP Minister for Tourism



MENTAL HEALTH ACT 2009

Authorised Medical Practitioner

NOTICE is hereby given in accordance with Section 93(1) of the Mental Health Act 2009 that the Chief Psychiatrist has determined the following person as an Authorised Medical Practitioner:

Briah Victory Edjoni Blackledge Eleanor Clarke James Bilogrevic Natasha Priya Stephen McManis

A determination will be automatically revoked upon the person being registered as a specialist psychiatrist with the Australian Health Practitioner Regulation Agency and as a fellow of the Royal Australian and New Zealand College of Psychiatrists.

Dated: 5 March 2024

DR JOHN BRAYLEY Chief Psychiatrist

PETROLEUM AND GEOTHERMAL ENERGY ACT 2000

Statement of Environmental Objectives—5 Year Review

PURSUANT to section 104(1) of the Petroleum and Geothermal Energy Act 2000 (the Act) I, Benjamin Zammit, Executive Director Regulation and Compliance Division, Department for Energy and Mining do hereby publish the following document as having been approved as a statement of environmental objectives under the Act.

Beach Energy, Cooper Basin Petroleum Production Operations Statement of Environmental Objectives, January 2024

This document is available for public inspection on the Environmental Register section of the following webpage (https://www.energymining.sa.gov.au/industry/energy-resources/regulation/environmental-register) or at the Public Office determined pursuant to section 107 (1) of the Act to be at:

Energy Resources Division Customer Services Level 4 11 Waymouth Street Adelaide SA 5000

Dated: 14 March 2024

BENJAMIN ZAMMIT **Executive Director** Regulation and Compliance Division Department for Energy and Mining Delegate of the Minister for Energy and Mining

PLANNING, DEVELOPMENT AND INFRASTRUCTURE ACT 2016

SECTION 76

Amendment to the Planning and Design Code

It is necessary to amend the Planning and Design Code (the Code) in operation at 29 February 2024 (Version 2024.4) in order to make changes of form relating to the Code's spatial layers and their relationship with land parcels. NOTE: There are no changes to the application of zone, subzone or overlay boundaries and their relationship with affected parcels or the intent of policy application as a result of this

- PURSUANT to section 76 of the Planning, Development and Infrastructure Act 2016 (the Act), I hereby amend the Code in order to make changes of form (without altering the effect of underlying policy), correct errors and make operational amendments as follows:
 - Undertake minor alterations to the geometry of the spatial layers and data in the Code to maintain the current relationship between the parcel boundaries and Code data as a result of the following:
 - New plans of division deposited in the Land Titles Office between 21 February 2024 and 5 March 2024 affecting the following spatial and data layers in the Code:
 - Zones and subzones
 - R Technical and Numeric Variations
 - Building Heights (Levels)
 - Building Heights (Metres)
 - Concept Plan
 - Gradient Minimum Frontage
 - Gradient Minimum Site Area
 - Interface Height
 - Minimum Frontage
 - Minimum Site Area
 - Overlays
 - Affordable Housing
 - Character Area
 - Environment and Food Production Area
 - Future Road Widening

 - Hazards (Bushfire High Risk) Hazards (Bushfire Medium Risk)
 - Hazards (Bushfire General Risk)

- Hazards (Bushfire Urban Interface) Hazards (Bushfire Regional) Hazards (Bushfire Outback)

- Heritage Adjacency
- Historic Area
- Local Heritage Place Limited Land Division
- Noise and Air Emissions
- Regulated and Significant Tree

- Scenic Quality State Heritage Place Stormwater Management
- Urban Tree Canopy
- In Part 13 of the Code Table of Amendments, update the publication date, Code version number, amendment type and summary of amendments within the 'Table of Planning and Design Code Amendments' to reflect the amendments to the Code as described in this Notice.
- PURSUANT to section 76(5)(a) of the Act, I further specify that the amendments to the Code as described in this Notice will take effect upon the date those amendments are published on the SA planning portal.

Dated: 12 March 2024

GREG VAN GAANS Director, Land and Built Environment, Department for Trade and Investment Delegate of the Minister for Planning

LOCAL GOVERNMENT INSTRUMENTS

CITY OF PORT ADELAIDE ENFIELD

ROADS (OPENING AND CLOSING) ACT 1991

Road Closing—Princes Road, Greenacres

NOTICE is hereby given, pursuant to section 10 of the Roads (Opening and Closing) Act 1991, that Council proposes to make a Road Process Order to close and merge with the adjoining landowner portions of Princes Road, Greenacres adjacent allotments 73 to 76, 80, 85 & 88 in DP7922 delineated as 'A' & 'B' on Preliminary Plan 24/0012.

The Preliminary Plan is available for public inspection at the Civic Centre, 163 St Vincent St, Port Adelaide, and the Adelaide Office of the Surveyor-General located at Level 10, 83 Pirie Street Adelaide, during normal office hours. The Preliminary Plan can also be viewed at www.sa.gov.au/roadsactproposals.

Any application for easement or objection must set out the full name, address and details of the submission and must be fully supported by reasons. The application for easement or objection must be made in writing to the City of Port Adelaide Enfield, PO Box 110 Port Adelaide SA 5015, within 28 days of this notice and a copy must be forwarded to the Surveyor-General at GPO Box 1815, Adelaide 5001. Where a submission is made, the applicant must be prepared to support their submission in person upon council giving notification of a meeting at which the matter will be considered.

Dated: 14 March 2024

MARK WITHERS Chief Executive Officer

CITY OF VICTOR HARBOR

ROADS (OPENING AND CLOSING) ACT 1991

Road Closing-Waitpinga Road, Waitpinga

Notice is hereby given, pursuant to section 10 of the *Roads (Opening and Closing) Act 1991* that the City of Victor Harbor proposes to make a Road Process Order to close and merge with Piece Allotments 16 and 17 in Deposited Plan 131037, Hundred of Waitpinga the portion of the public road adjoining Piece Allotments 16 and 17 in Deposited Plan 131037, Hundred of Waitpinga, more particularly delineated and lettered "A" on preliminary plan PP 24/0010.

The preliminary plan and statement of persons affected is available for public inspection at the offices of the City of Victor Harbor and the Adelaide Office of the Surveyor-General during normal office hours. The preliminary plan can also be viewed at www.sa.gov.au/roadsactproposals.

Any application for easement or objection must set out the full name, address and details of the submission and must be fully supported by reasons. The application for easement or objection must be made in writing to City of Victor Harbor within 28 days of this notice and a copy must be forwarded to the Surveyor-General at GPO Box 1815, Adelaide SA 5001. Where a submission is made, the applicant must be prepared to support their submission in person upon council giving notification of a meeting at which the matter will be considered.

Dated: 14 March 2024

VICTORIA MACKIRDY Chief Executive Officer

KANGAROO ISLAND COUNCIL

LOCAL GOVERNMENT ACT 1999

Adoption of Amended Community Land Management Plan

NOTICE is hereby given pursuant to Section 198(4) of the *Local Government Act 1999*, that the Kangaroo Island Council at its ordinary council meetings held on the dates as identified in the tables below, resolved to adopt the corresponding proposals for amendment of its community land management plan entitled *Council Lands Management Plan*:

Table 1: Substitution of Community Land Data Sheets

Meeting Date	Name of Substituted Community Land Data Sheet	Old Page No.	New Page No.
11 May 2021	Brownlow Parklands (including Haney Reserve) Management Plan	118, 119	118, 119
11 May 2021	Kangaroo Island Sculpture Trail Reserve Management Plan	262, 263	262, 263, 263A
11 May 2021	Parndana Community Centre & Western KI Lions Park Management Plan	91	91, 91A
11 May 2021	Western Districts (Gosse) Sports Ground Management Plan	103	103, 103A
8 March 2022	Parndana Depot/ CFS Water Tank Management Plan	86	86, 86A
8 March 2022	The Sir Cecil Hincks Reserve Management Plan	85	85, 85A
8 March 2022	Penneshaw Health Centre and CWA Management Plan	212	212, 212A
14 June 2022	Kangaroo Island Yacht Club Reserve and adjoining Public Recreation Reserve Management Plan	139,140,141	139, 140
9 August 2022	American River Community and Sports Ground Management Plan	165	165, 165A, 165B 165C
11 October 2022	Water Reserve Lot 212 Emu Bay Road Emu Bay Management Plan	158	158, 158A
8 November 2022	Emu Bay Council Camping Ground Management Plan	65, 66	65, 66

Meeting Date	Name of Substituted Community Land Data Sheet	Old Page No.	New Page No.
6 December 2022	13 Buick Drive American River Reserve Management Plan	168	168, 168A
6 December 2022	13 Trethewey Court American River Reserve Management Plan	169	169, 169A
14 March 2023	Birchmore Hall and Sporting Complex Reserve Management Plan	51	51, 51A
14 March 2023	Lloyd Collins Reserve and Penneshaw Beach Foreshore Reserve Management Plan	207	207, 207A
14 March 2023	Frenchman's Rock Monument and Historic Reserve Management Plan	207	207B, 207C
14 March 2023	Duck Lagoon Reserve Management Plan	70	70, 70A
14 March 2023	Soldiers Memorial Park, Sporting Complex & Surrounds Management Plan	248, 249	248, 249, 249A
11 April 2023	Section 393 Three Chain Road Haines Management Plan	43	43, 43A
11 April 2023	Lots 2 and 84 Playford Hwy Parndana Management Plan	87	87, 87A, 87B
11 April 2023	Parndana Town Hall Management Plan	89	89, 89A
11 April 2023	Parndana Soldier Settlement Museum Management Plan	88	88, 88A
9 May 2023	Kangaroo Island Sculpture Trail Reserve Management Plan	262, 263, 263A	262, 263, 263A
9 May 2023	Parndana Community Centre Western KI Lions Park Management Plan	91, 91A	91, 91A
13 June 2023	Penneshaw Oval, Sporting & Recreation Complex Management Plan	250, 251	250, 251, 251A
13 June 2023	Penneshaw Northern Foreshore and Coastline Reserve Management Plan	215, 216	215, 216, 216A, 216B
16 January 2024	Part American River Wharf & Adjacent Northern Beach/Foreshore Management Plan	178A, 178B, 178C	178A, 178B, 178C
13 February 2024	Bernie Davis Memorial Park Management Plan	126	126, 126A

Table 2: Insertion of Community Land Data Sheets

Meeting Date	Name of Inserted Community Land Data Sheet	New Page No.
22 July 2021	Parndana Oval & Reserve Management Plan	91B, 91C
9 November 2021	American River Boat Ramp Management Plan	178F, 178G
9 November 2021	American River Wharf Oyster Facility & Surrounds Management Plan	178A, 178B, 178C
9 November 2021	American River Wharf RIG Boat Shed & Surrounds Management Plan	178D, 178E
11 April 2023	Prospect Hill Management Plan	198A, 198B
11 April 2023	Emu Bay Day Visitor Amenities Management Plan	71A, 71B
11 April 2023	Vivonne Bay Bayview Road Car Park Management Plan	113A, 113B, 113C
11 April 2023	Lot 102 Hog Bay Road Pelican Lagoon Reserve Management Plan	206A, 206B

Table 3: Deletion of Community Land Data Sheets

Meeting Date	Land Title Reference/Address of Deleted Community Land Data Sheet	Deleted Page No.
9 November 2021	CR 5759/875 Section 357 Hundred of Haines	288
9 November 2021	CT 5856/801 Tangara Drive, American River	286, 287
9 November 2021	CT 5856/801 Tangara Drive, American River	284, 285
13 February 2024	CR 5241/498 Kingscote Terrace, Kingscote	164

A copy of the *Council Lands Management Plan* incorporating all the above amendments may now be viewed by visiting Council's website www.kangarooisland.sa.gov.au.

Dated: 12 March 2024

D. BUCKINGHAM Chief Executive Officer

KANGAROO ISLAND COUNCIL

LOCAL GOVERNMENT ACT 1999

Assignment of a Name to a Public Place

NOTICE is hereby given, that in accordance with Section 219(1) of the *Local Government Act 1999*, Council, at its meeting held on 14 November 2023, resolved to assign the name "Sabel Reserve" to the part of Allotment 147, Deposited Plan 7761, CT 6090/746, Baudin Beach, Hundred of Dudley, approximately 1.27 ha in size and with a perimeter boundary of approximately 490 m, bounded on the south and east by Collins Crescent, on the north by Beach Crescent and on the west by an unnamed private road which dissects Lot 147 and is maintained by Council., with an effective date of 1 December 2023.

Dated: 8 March 2024

D. BUCKINGHAM Chief Executive Officer

LIGHT REGIONAL COUNCIL

CORRIGENDUM

In Government Gazette No. 12 of 2024, halfway down page 356, the first notice for the Light Regional Council is to be disregarded and replaced with the following:

LIGHT REGIONAL COUNCIL

Land Division —Allotment 1 Moyle Road, Allotment 1 Kapunda Street, Allotment 2 Kapunda Street and Allotment 102 Kapunda Street, Kapunda —Street Names

Notice is hereby given that in accordance with the provisions of Section 219 of the *Local Government Act 1999*, at the meeting held on 15 September 2009, Council resolved to approve street names associated with land division development at Allotment 1 Moyle Road, Allotment 1 Kapunda Street, Allotment 2 Kapunda Street and Allotment 102 Kapunda Street, Kapunda that has created the following public roads:

- Sir Sidney Kidman Boulevard
- Brumby Court
- Butler Crescent

The previously mentioned Council minutes and street naming report can be viewed on the Light Regional Council website.

Dated: 12 March 2024

RICHARD DODSON Chief Executive Officer

PUBLIC NOTICES

NATIONAL ELECTRICITY LAW

Notice of Initiation for Rule Change Request Notice of Initiation for Fast-Track Rule Change Request Notice of Making of Final Rule Determination and Final Rule

The Australian Energy Market Commission (AEMC) gives notice under the National Electricity Law as follows:

Under s 95, The Honourable Chris Bowen MP, Minister for Climate Change and Energy, The Honourable Nick Duigan MLC, Minister for Energy and Resources and The Honourable Lily D'Ambrosio MP, Minister for Energy and Resources have requested the *Providing flexibility in the allocation of interconnector costs* (Ref. ERC0383) proposal. The proposal seeks to provide flexibility by giving effect to inter-governmental agreements on the cost allocation for transmission interconnectors. Submissions must be received by **11 April 2024.**

Under s 95, SA PowerNetworks, Intellihub and Alinta Energy have requested the *Accelerating smart meter deployment rule change* (Ref. ERC0378) proposal. The proposal seeks to amend the framework for metering services to accelerate the deployment of smart meters. Under s 96A, the AEMC has decided to fast track this proposal.

Under ss 102 and 103, the making of the *National Electricity Amendment (Resetting Powerlink's system strength unit prices) Rule 2024* No. 5 (Ref. ERC0382) and related final determination. All provisions commence on **14 March 2024**.

Submissions can be made via the AEMC's website. Before making a submission, please review the AEMC's <u>privacy statement</u> on its website, and consider the AEMC's <u>Tips for making a submission</u>. The AEMC publishes all submissions on its website, subject to confidentiality.

Documents referred to above are available on the AEMC's website and are available for inspection at the AEMC's office.

Australian Energy Market Commission Level 15, 60 Castlereagh St Sydney NSW 2000 Telephone: (02) 8296 7800

www.aemc.gov.au Dated: 14 March 2024

NATIONAL ENERGY RETAIL LAW

Notice of Initiation for Fast-Track Rule Change Request

The Australian Energy Market Commission (AEMC) gives notice under the National Energy Retail as follows:

Under s 251, SA PowerNetworks, Intellihub and Alinta Energy has requested the *Accelerating smart meter deployment rule change* (Ref. RRC0052) proposal. The proposal seeks to amend the framework for metering services to accelerate the deployment of smart meters. Under s 253, the AEMC has decided to fast track this proposal.

Documents referred to above are available on the AEMC's website and are available for inspection at the AEMC's office.

Australian Energy Market Commission Level 15, 60 Castlereagh St Sydney NSW 2000 Telephone: (02) 8296 7800 www.aemc.gov.au

Dated: 14 March 2024

NOTICE SUBMISSION

The South Australian Government Gazette is published each Thursday afternoon.

Notices must be emailed by 4 p.m. Tuesday, the week of publication.

Submissions are formatted per the gazette style and a proof will be supplied prior to publication, along with a quote if applicable. Please allow one day for processing notices.

Alterations to the proof must be returned by 4 p.m. Wednesday.

Gazette notices must be submitted as Word files, in the following format:

- Title—the governing legislation
- Subtitle—a summary of the notice content
- Body—structured text, which can include numbered lists, tables, and images
- Date—day, month, and year of authorisation
- Signature block—name, role, and department/organisation authorising the notice

Please provide the following information in your email:

- Date of intended publication
- Contact details of the person responsible for the notice content
- Name and organisation to be charged for the publication—Local Council and Public notices only
- Purchase order, if required—Local Council and Public notices only

EMAIL: governmentgazettesa@sa.gov.au

PHONE: (08) 7133 3552

WEBSITE: www.governmentgazette.sa.gov.au

All instruments appearing in this gazette are to be considered official, and obeyed as such