

# THE SOUTH AUSTRALIAN **GOVERNMENT GAZETTE**

### **PUBLISHED BY AUTHORITY**

# Adelaide, Thursday, 21 March 2024

### **CONTENTS**

GOVERNOR'S INSTRUMENTS		
Acts—No. 6 of 2024	Land Acquisition Act 1969	488
Appointments, Resignations and General Matters	Livestock Act 1997	491
Proclamations—	Major Events Act 2013	491
Intervention Orders (Prevention of Abuse) (Section 31	National Energy Retail Law (South Australia) Law	495
Offences) Amendment Act (Commencement)	National Gas (South Australia) Law	495
Proclamation 2024	Petroleum and Geothermal Energy Act 2000	496
Regulations—	Road Traffic Act 1961	497
Teachers Registration and Standards (Mandatory	Shop Trading Hours Act 1977	497
Notification Courses) Amendment Regulations 2024-	LOCAL GOVERNMENT INSTRUMENTS	
No. 16 of 2024476	City of Charles Sturt	498
RULES OF COURT	City of Norwood Payneham & St Peters	498
First Nations Voice Court of Disputed Returns Rules 2024478	City of Salisbury	
STATE GOVERNMENT INSTRUMENTS	Regional Council of Goyder	499
	District Council of Lower Eyre Peninsula	499
Education and Children's Services Regulations 2020	-	
Electoral Act 1985	PUBLIC NOTICES	
Geographical Names Act 1991	National Electricity Law	500
Heritage Places Act 1993	National Electricity Law Trustee Act 1936	500
Housing Improvement Act 2016		

### All instruments appearing in this gazette are to be considered official, and obeyed as such

Printed and published weekly by authority of T. FORESTO, Government Printer, South Australia \$8.55 per issue (plus postage), \$430.00 per annual subscription—GST inclusive Online publications: <u>www.governmentgazette.sa.gov.au</u>

# **GOVERNOR'S INSTRUMENTS**

ACTS

Department of the Premier and Cabinet Adelaide, 21 March 2024

Her Excellency the Governor directs it to be notified for general information that she has in the name and on behalf of His Majesty The King, this day assented to the undermentioned Bills passed by the Legislative Council and House of Assembly in Parliament assembled, viz.:

No. 6 of 2024-Intervention Orders (Prevention of Abuse) (Section 31 Offences) Amendment Bill 2024

An Act to amend the Intervention Orders (Prevention of Abuse) Act 2009

By command,

ANASTASIOS KOUTSANTONIS MP For Premier

APPOINTMENTS, RESIGNATIONS AND GENERAL MATTERS

Department of the Premier and Cabinet Adelaide, 21 March 2024

Her Excellency the Governor in Executive Council has been pleased to appoint the Honourable Blair Ingram Boyer, MP, to be also Acting Minister for Police, Emergency Services and Correctional Services for the period from 22 March 2024 to 30 March 2024 inclusive, during the absence of the Honourable Joseph Karl Szakacs, MP.

By command,

ANASTASIOS KOUTSANTONIS MP For Premier

24MPO0004CS

Department of the Premier and Cabinet Adelaide, 21 March 2024

Her Excellency the Governor in Executive Council has been pleased to appoint Joshua John Wheeler to act in the position of Chief Executive, Green Industries SA commencing on 21 March 2024 until the position of Chief Executive of the Office of Green Industries SA under the Public Sector Act 2009 is recruited and filled by the Premier - pursuant to the Green Industries SA Act 2004.

By command,

ANASTASIOS KOUTSANTONIS MP For Premier

CAB24/00027

2

#### PROCLAMATIONS

# South Australia

# Intervention Orders (Prevention of Abuse) (Section 31 Offences) Amendment Act (Commencement) Proclamation 2024

# 1—Short title

This proclamation may be cited as the Intervention Orders (Prevention of Abuse) (Section 31 Offences) Amendment Act (Commencement) Proclamation 2024.

# 2—Commencement of Act

The Intervention Orders (Prevention of Abuse) (Section 31 Offences) Amendment Act 2024 (No 6 of 2024) comes into operation on 22 March 2024.

# Made by the Governor

with the advice and consent of the Executive Council on 21 March 2024

REGULATIONS

# South Australia

# **Teachers Registration and Standards (Mandatory Notification Courses) Amendment Regulations 2024**

under the Teachers Registration and Standards Act 2004

# Contents

Part 1—Preliminary

1 Short title

2 Commencement

Part 2—Amendment of Teachers Registration and Standards Regulations 2021

- 3 Amendment of regulation 3—Interpretation
- 4 Amendment of regulation 7—Prescribed qualifications, experience and requirements for registration as teacher
- 5 Repeal of regulation 13

# Part 1—Preliminary

# 1—Short title

These regulations may be cited as the *Teachers Registration and Standards (Mandatory Notification Courses) Amendment Regulations 2024.* 

# 2—Commencement

These regulations come into operation on the day on which they are made.

# Part 2—Amendment of *Teachers Registration and Standards* Regulations 2021

# **3**—Amendment of regulation **3**—Interpretation

Regulation 3, definition of mandatory notification course-delete the definition

# 4—Amendment of regulation 7—Prescribed qualifications, experience and requirements for registration as teacher

Regulation 7(3) and (4)—delete subregulations (3) and (4)

# 5—Repeal of regulation 13

Regulation 13—delete the regulation

#### Editorial note—

As required by section 10AA(2) of the *Legislative Instruments Act 1978*, the Minister has certified that, in the Minister's opinion, it is necessary or appropriate that these regulations come into operation as set out in these regulations.

# Made by the Governor

with the advice and consent of the Executive Council on 21 March 2024

No 16 of 2024

# **RULES OF COURT**

FIRST NATIONS VOICE ACT 2023

SOUTH AUSTRALIA

#### First Nations Voice Court of Disputed Returns Rules 2024

The Chief Judge of the District Court of South Australia makes the following rules for the Court of Disputed Returns pursuant to clause 27 of schedule 1 of the *First Nations Voice Act 2023*.

#### 1—Introduction

#### 1.1—Title

These Rules may be cited as the "First Nations Voice Court of Disputed Returns Rules 2024".

#### 1.2—Commencement

These Rules come into effect on the date of their publication in the Gazette.

#### 2-Interpretation

#### 2.1—Definitions

In these Rules: *"the Act"* means the *First Nations Voice Act 2023*; *"the Court"* means the Court of Disputed Returns; *"the Uniform Civil Rules"* means the *Uniform Civil Rules 2020*.

#### 3—Proceedings in the Court

#### 3.1—Petition

A petition under section 21(1) of the Act is to be generally in Form 1 below.

#### 3.2—Reply

- (1) A reply under section 21(4) of the Act is to be generally in Form 2 below.
- (2) A reply lodged by one of multiple respondents is to be served by that respondent on all other respondents.

#### 3.3—Application of the Uniform Civil Rules

- (1) Except as is expressly or impliedly otherwise provided by the Act or these Rules, and subject to any contrary directions of the Court, all proceedings under part 8 of schedule 1 of the Act will be governed by the Uniform Civil Rules.
- (2) For the purposes of applying the Uniform Civil Rules to proceedings under part 8 of schedule 1 of the Act:
  - (a) a petitioner is the equivalent of an applicant.
  - (b) a respondent is the equivalent of a respondent.
  - (c) a petition is the equivalent of an originating application.
  - (d) a reply is the equivalent of a reply.
  - (e) lodge is the equivalent of file.

#### 4—Fees

The fees payable are:

FEE	AMOUNT
(1) On lodging a petition	\$170.00
(2) For each request to search and/or inspect a record of the Court	\$28.00
(3) For copy of any other document – per page – including:	\$5.65
(a) a copy of evidence	
(b) a copy of transcript	

### Form 1

# PETITION

# SOUTH AUSTRALIA IN THE COURT OF DISPUTED RETURNS No of

AB

petitioner

and

CD and EF

respondents

This is the petition under part 8 of schedule 1 of the First Nations Voice Act 2023 of (set out full name and address of petitioner) which alleges:

(Set out in separate numbered paragraphs each of the facts relied on to invalidate the election.)

AND on the above allegations the petitioner seeks the following relief:

(Set out the relief to which the petitioner claims to be entitled).

DATED

(Signed by the petitioner)

It is intended to serve this petition on: (Set out the names and addresses of each of the respondents).

The address for service of the petitioner is (Set out an address for service to comply with the Uniform Civil Rules).

(Where the petition is filed by a solicitor acting for the petitioner). This petition is filed by of , solicitor for the petitioner.

### Form 2

## REPLY

# SOUTH AUSTRALIA IN THE COURT OF DISPUTED RETURNS No of

AB

petitioner

and

CD and EF

respondents

In answer to the petition the respondent (set out full name) relies on the following facts:

(Set out in separate numbered paragraphs each of the facts relied upon by the respondent)

The respondent (set out full name) seeks the following relief:

(Set out any relief to which the respondent claims to be entitled)

DATED

(Signed by or on behalf of the respondent)

The address for service of the respondent (set out name) is (set out an address for service to comply with the Uniform Civil Rules)

(Where the reply is filed by a solicitor acting for the respondent) This reply is filed by , solicitor for the respondent (insert name).

of

Dated: 13 March 2024

HIS HONOUR CHIEF JUDGE MICHAEL EVANS District Court of South Australia

# **STATE GOVERNMENT INSTRUMENTS**

#### EDUCATION AND CHILDREN'S SERVICES REGULATIONS 2020

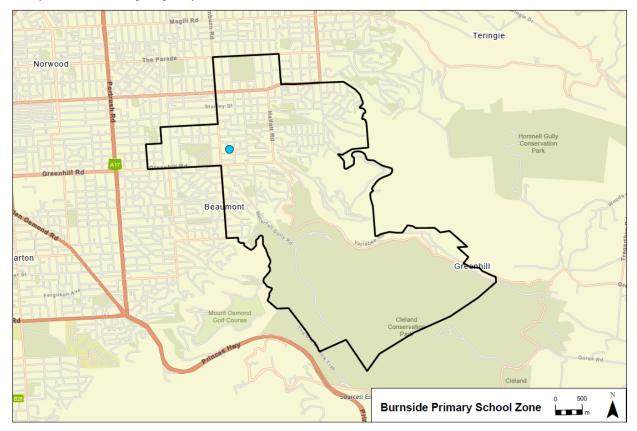
Notice of Policy by the Minister for Education, Training and Skills

PURSUANT to *Regulation 12(1) of the Education and Children's Services Regulations 2020*, I, the Minister for Education, Training and Skills publish a policy for the purposes of the enrolment of a child at Burnside Primary School on or after 29 April 2024:

#### SCHOOL ZONE

#### Burnside Primary School

A school zone is a defined area from which the school accepts its core intake of students. The school zone for Burnside Primary School is within the area bordered by the black line on the map below. Students residing within this zone are eligible to be enrolled at Burnside Primary School and will be given priority enrolment.



An online map of the Burnside Primary School zone and a search tool to indicate if a home address is within the school zone is available at <u>www.education.sa.gov.au/findaschool.</u>

Information on enrolment and placement in school is available from <u>www.education.sa.gov.au/enrolment</u>. Dated: 24 January 2024

HON BLAIR BOYER Minister for Education, Training and Skills

#### EDUCATION AND CHILDREN'S SERVICES REGULATIONS 2020

Notice of Revocation of Policy by the Minister for Education, Training and Skills

PURSUANT to *Regulation 12(3)* of the *Education and Children's Services Regulations 2020*, I, the Minister for Education, Training and Skills revoke the **Burnside Primary School** Capacity Management Plan, published in the Gazette on **31 August 2023**, effective **29 April 2024**.

Dated: 24 January 2024

HON BLAIR BOYER Minister for Education, Training and Skills

### EDUCATION AND CHILDREN'S SERVICES REGULATIONS 2020

#### Notice of Policy by the Minister for Education, Training and Skills

PURSUANT to *Regulation 12(1) of the Education and Children's Services Regulations 2020*, I, the Minister for Education, Training and Skills publish a policy for the purposes of the enrolment of a child at Rose Park Primary School on or after 29 April 2024:

#### SCHOOL ZONE

#### Rose Park Primary School

A school zone is a defined area from which the school accepts its core intake of students. The school zone for Rose Park Primary School is within the area bordered by the black line on the map below. Students residing within this zone are eligible to be enrolled at Rose Park Primary School and will be given priority enrolment.



An online map of the Rose Park Primary School zone and a search tool to indicate if a home address is within the school zone is available at <a href="http://www.education.sa.gov.au/findaschool">www.education.sa.gov.au/findaschool</a>.

Information on enrolment and placement in school is available from <u>www.education.sa.gov.au/enrolment</u>. Dated: 24 January 2024

HON BLAIR BOYER Minister for Education, Training and Skills

### EDUCATION AND CHILDREN'S SERVICES REGULATIONS 2020

Notice of Revocation of Policy by the Minister for Education, Training and Skills

PURSUANT to *Regulation 12(3)* of the *Education and Children's Services Regulations 2020*, I, the Minister for Education, Training and Skills revoke the **Rose Park Primary School** Capacity Management Plan, published in the Gazette on **31 August 2023**, effective **29 April 2024**.

Dated: 24 January 2024

HON BLAIR BOYER Minister for Education, Training and Skills

### 21 March 2024

#### EDUCATION AND CHILDREN'S SERVICES REGULATIONS 2020

#### Notice of Policy by the Minister for Education, Training and Skills

PURSUANT to *Regulation 12(1) of the Education and Children's Services Regulations 2020*, I, the Minister for Education, Training and Skills publish a policy for the purposes of the enrolment of a child at Trinity Gardens School on or after 29 April 2024:

#### SCHOOL ZONE

#### Trinity Gardens School

A school zone is a defined area from which the school accepts its core intake of students. The school zone for Trinity Gardens School is within the area bordered by the black line on the map below. Students residing within this zone are eligible to be enrolled at Trinity Gardens School and will be given priority enrolment.



An online map of the Trinity Gardens School zone and a search tool to indicate if a home address is within the school zone is available at <a href="http://www.education.sa.gov.au/findaschool">www.education.sa.gov.au/findaschool</a>.

Information on enrolment and placement in school is available from <u>www.education.sa.gov.au/enrolment</u>. Dated: 24 January 2024

HON BLAIR BOYER Minister for Education, Training and Skills

#### EDUCATION AND CHILDREN'S SERVICES REGULATIONS 2020

Notice of Revocation of Policy by the Minister for Education, Training and Skills

PURSUANT to *Regulation 12(3)* of the *Education and Children's Services Regulations 2020*, I, the Minister for Education, Training and Skills revoke the **Trinity Gardens School** Capacity Management Plan, published in the Gazette on **31 August 2023**, effective **29 April 2024**.

Dated: 24 January 2024

HON BLAIR BOYER Minister for Education, Training and Skills

## ELECTORAL ACT 1985 PART 3, DIVISION 4

**District Polling Places** 

District Polling Places

PURSUANT to Section 18 of the Electoral Act 1985, I, Mick Sherry, Electoral Commissioner, hereby abolish all polling places for the District of Dunstan as published on page 321 of the *South Australian Government Gazette*, dated 3 February 2022, and appoint the following places to be polling places for the House of Assembly District of Dunstan as specified:

District of Dunstan

Beulah Park, Joslin, Kensington, Kensington Park, Kent Town, Marden, Maylands, Norwood, Norwood West, St Morris, St Peters, St Peters East, Trinity Gardens.

Dated: 19 March 2024

MICK SHERRY Electoral Commissioner

#### ELECTORAL ACT 1985

#### PART 9, DIVISION 5A

Electronically Assisted Voting for Sight-Impaired Electors

PURSUANT to Section 84C of the *Electoral Act 1985*, I, Mick Sherry, Electoral Commissioner, hereby determine that the prescribed electronically assisted voting method is not to be used generally in respect of the 2024 Dunstan By-election. Dated: 19 March 2024

MICK SHERRY Electoral Commissioner

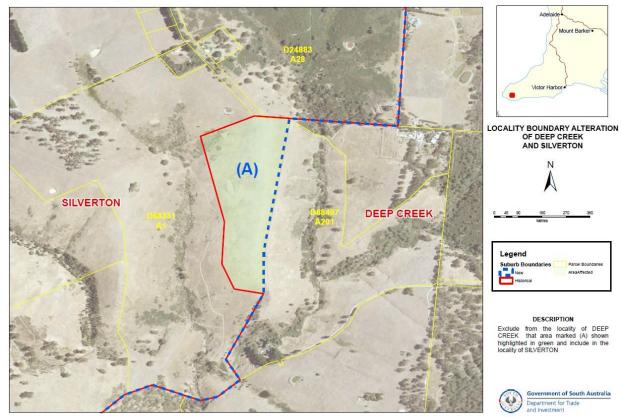
#### GEOGRAPHICAL NAMES ACT 1991

#### Notice to Alter the Boundary of a Place

NOTICE is hereby given that, pursuant to section 11B(1)(b) of the *Geographical Names Act 1991*, I, BRADLEY SLAPE, Surveyor-General and Delegate appointed by the Honourable Nick Champion MP, Minister for Planning, Minister of the Crown to whom the administration of the *Geographical Names Act 1991* is committed, DO HEREBY:

• Alter the locality boundary between Deep Creek and Silverton to exclude that area marked (A), highlighted in green as shown on the plan, from the bounded locality of **DEEP CREEK** and include that area in the locality of **SILVERTON**.

This notice is to take effect immediately upon its publication in the Government Gazette.



B. J. SLAPE Surveyor-General

ton DZ (19/01/2023)

REF: 2022 Deep Creek Silv

Dated: 21 March 2024

DTI: 2023/00525/01

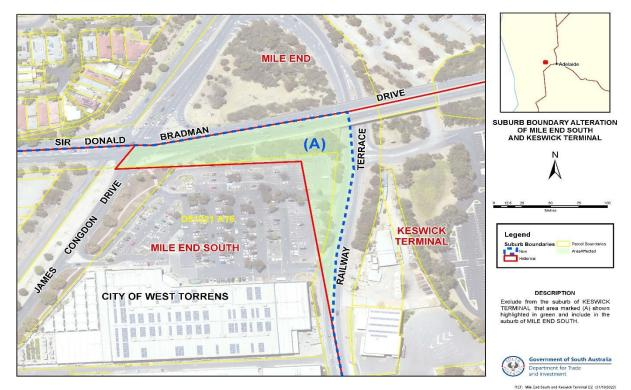
### GEOGRAPHICAL NAMES ACT 1991

#### Notice to Alter the Boundary of a Place

NOTICE is hereby given that, pursuant to section 11B(1)(b) of the *Geographical Names Act 1991*, I, BRADLEY SLAPE, Surveyor-General and Delegate appointed by the Honourable Nick Champion MP, Minister for Planning, Minister of the Crown to whom the administration of the *Geographical Names Act 1991* is committed, DO HEREBY:

• Alter the suburb boundary between Mile End South and Keswick Terminal to exclude that area marked (A), highlighted in green as shown on the plan, from the bounded suburb of **KESWICK TERMINAL** and include that area in the suburb of **MILE END SOUTH**.

This notice is to take effect immediately upon its publication in the Government Gazette.



Dated: 21 March 2024

DTI: 2023/00525/01

B. J. SLAPE Surveyor-General

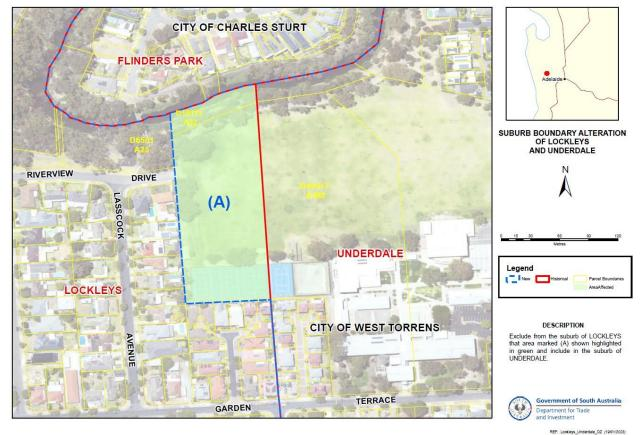
#### GEOGRAPHICAL NAMES ACT 1991

#### Notice to Alter the Boundary of a Place

NOTICE is hereby given that, pursuant to section 11B(1)(b) of the *Geographical Names Act 1991*, I, BRADLEY SLAPE, Surveyor-General and Delegate appointed by the Honourable Nick Champion MP, Minister for Planning, Minister of the Crown to whom the administration of the *Geographical Names Act 1991* is committed, DO HEREBY:

• Alter the suburb boundary between Lockleys and Underdale to exclude that area marked (A), highlighted in green as shown on the plan, from the bounded suburb of LOCKLEYS and include that area in the suburb of UNDERDALE.

This notice is to take effect immediately upon its publication in the Government Gazette.



Dated: 21 March 2024

DTI: 2023/00525/01

B. J. SLAPE Surveyor-General

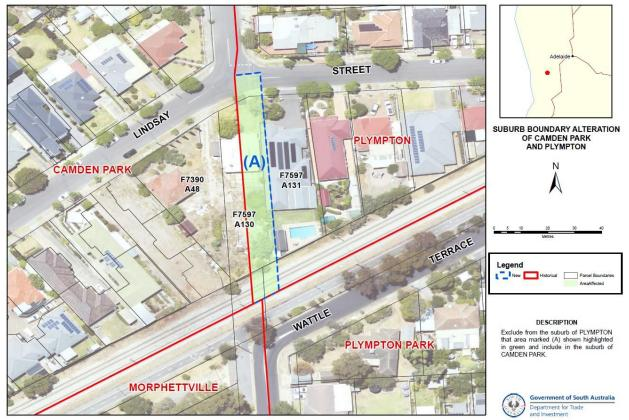
#### GEOGRAPHICAL NAMES ACT 1991

#### Notice to Alter the Boundary of a Place

NOTICE is hereby given that, pursuant to section 11B(1)(b) of the *Geographical Names Act 1991*, I, BRADLEY SLAPE, Surveyor-General and Delegate appointed by the Honourable Nick Champion MP, Minister for Planning, Minister of the Crown to whom the administration of the *Geographical Names Act 1991* is committed, DO HEREBY:

Alter the suburb boundary between Camden Park and Plympton to exclude that area marked (A), highlighted in green as shown on the plan, from the bounded suburb of PLYMPTON and include that area in the suburb of CAMDEN PARK.

This notice is to take effect immediately upon its publication in the Government Gazette.



Dated: 21 March 2024

DTI: 2023/00525/01

#### HERITAGE PLACES ACT 1993

South Australian Heritage Council Appointments

The Hon Susan Close MP, Minister for Climate, Environment and Water was pleased to appoint the undermentioned to the South Australian Heritage Council pursuant to the provisions of the *Heritage Places Act 1993*:

Member: (from 2 April 2024 until 1 April 2027)

- Professor Virginia Ann Lee
- Mr James Robert Botten
- Ms Michelle Mary Toft
- Mr Tim Lloyd Ms Eleanor Walters

Member: (from 2 April 2024 until 1 April 2026)

- Mrs Deborah Michelle Lindsay
- Dr Stephen Geoffrey Schrapel

Acting Member: (from 2 April 2024 until 1 April 2026)

Mr Simon Weidenhofer •

Dated: 14 March 2024

HON SUSAN CLOSE MP Minister for Climate, Environment and Water

an Dat Di

ton DZ (23/01/2023)

B. J. SLAPE Surveyor-General

#### HOUSING IMPROVEMENT ACT 2016

#### Rent Control

The Minister for Human Services Delegate in the exercise of the powers conferred by the *Housing Improvement Act 2016*, does hereby fix the maximum rental per week which shall be payable subject to Section 55 of the *Residential Tenancies Act 1995*, in respect of each house described in the following table. The amount shown in the said table shall come into force on the date of this publication in the *Gazette*.

Address of Premises	Allotment Section	<u>Certificate of Title</u> Volume/Folio Week payable
4 Ernest Terrace, Wallaroo SA 5556	Allotment 1 Filed Plan 131832 Hundred of Wallaroo	CT 5242/443 \$0.00
177 South Road, Ridleyton SA 5008	Allotment 14 Filed Plan 121461 Hundred of Yatala	CT 5221/548 \$160.00
25 Salisbury Avenue, Morphett Vale SA 5162	Allotment 30 Filed Plan 152816 Hundred of Noarlunga	CT 5561/556 \$243.75
Dated: 21 March 2024		CRAIG THOMPSON Housing Regulator and Registrar

Housing Regulator and Registrar Housing Safety Authority, SAHA Delegate of Minister for Human Services

#### HOUSING IMPROVEMENT ACT 2016

#### Rent Control Revocations

Whereas the Minister for Human Services Delegate is satisfied that each of the houses described hereunder has ceased to be unsafe or unsuitable for human habitation for the purposes of the *Housing Improvement Act 2016*, notice is hereby given that, in exercise of the powers conferred by the said Act, the Minister for Human Services Delegate does hereby revoke the said Rent Control in respect of each property.

Address of Premises	Allotment Section	<u>Certificate of Title</u> Volume/Folio
137 Mead Street, Peterhead SA 5016	Allotment 500 Deposited Plan 113479 Hundred of Port Adelaide	CT6178/579
Dated: 21 March 2024		CRAIG THOMPSON Housing Regulator and Registrar Housing Safety Authority, SAHA Delegate of Minister for Human Services

# LAND ACQUISITION ACT 1969 SECTION 16

#### Form 5—Notice of Acquisition

#### 1. Notice of acquisition

The Commissioner of Highways (the Authority), of 83 Pirie Street, Adelaide SA 5000, acquires the following interests in the following land: Comprising an unencumbered estate in fee simple in that piece of land being portion of Allotment 22 in Deposited Plan 38050 comprised in Certificate of Title Volume 5200 Folio 518, and being the whole of the land identified as Allotment 11 in D133956 lodged in the Lands Titles Office.

This notice is given under Section 16 of the Land Acquisition Act 1969.

#### 2. Compensation

A person who has or had an interest consisting of native title or an alienable interest in the land that is divested or diminished by the acquisition or the enjoyment of which is adversely affected by the acquisition who does not receive an offer of compensation from the Authority may apply to the Authority for compensation.

#### 2A. Payment of professional costs relating to acquisition (Section 26B)

If you are the owner in fee simple of the land to which this notice relates, you may be entitled to a payment of up to \$10,000 from the Authority for use towards the payment of professional costs in relation to the acquisition of the land.

Professional costs include legal costs, valuation costs and any other costs prescribed by the Land Acquisition Regulations 2019.

#### 3. Inquiries

Inquiries should be directed to: Daniel Tuk

GPO Box 1533 Adelaide SA 5001 Telephone: 08 7133 2479

#### Dated: 18 March 2024

The Common Seal of the COMMISSIONER OF HIGHWAYS was hereto affixed by authority of the Commissioner in the presence of:

ROCCO CARUSO Manager, Property Acquisition (Authorised Officer) Department for Infrastructure and Transport

#### DIT 2021/15803/01

#### LAND ACQUISITION ACT 1969 SECTION 16

Form 5—Notice of Acquisition

#### 1. Notice of acquisition

The Minister for Infrastructure and Transport (the Authority), of 83 Pirie Street, Adelaide SA 5000, acquires the following interests in the following land:

Comprising an estate in fee simple in that piece of land being portion of Allotment 100 in Deposited Plan 63864 comprised in Certificate of Title Volume 5928 Folio 347, and being the whole of the land identified as Allotment 360 in D133747 lodged in the Lands Titles Office subject to the easement(s) over the land marked A for drainage purposes to the council for the area (RTD 9754598). This notice is given under Section 16 of the *Land Acquisition Act 1969*.

#### 2. Compensation

A person who has or had an interest consisting of native title or an alienable interest in the land that is divested or diminished by the acquisition or the enjoyment of which is adversely affected by the acquisition who does not receive an offer of compensation from the Authority may apply to the Authority for compensation.

#### 2A. Payment of professional costs relating to acquisition (Section 26B)

If you are the owner in fee simple of the land to which this notice relates, you may be entitled to a payment of up to \$10,000 from the Authority for use towards the payment of professional costs in relation to the acquisition of the land.

Professional costs include legal costs, valuation costs and any other costs prescribed by the Land Acquisition Regulations 2019.

#### 3. Inquiries

Inquiries should be directed to: Daniel Tuk

GPO Box 1533 Adelaide SA 5001 Telephone: 08 7133 2479

#### Dated: 19 March 2024

SIGNED for and on behalf of the MINISTER FOR INFRASTRUCTURE AND TRANSPORT by his duly constituted Attorney Pursuant to Power of Attorney No. 13405184, who has not received a notice of the revocation of that Power of Attorney in the presence of:

ROCCO CARUSO Manager, Property Acquisition (Authorised Officer) Department for Infrastructure and Transport

DIT 2023/00529/01

#### LAND ACQUISITION ACT 1969

SECTION 16

Form 5—Notice of Acquisition

#### 1. Notice of acquisition

The Commissioner of Highways (the Authority), of 83 Pirie Street, Adelaide SA 5000, acquires the following interests in the following land: Comprising an estate in fee simple in the whole of the land identified as Allotment 20 in D133201 lodged in the Land Titles Office, being:

First: Portion of Allotment 201 in Filed Plan 41833 comprised in Certificate of Title Volume 5852 Folio 233, expressly excluding the free and unrestricted right of way over the land marked "B", subject only to the free and unrestricted right of way over that portion of land marked "C" in Filed Plan 41833 that is contained within, and forms a portion of, the land identified as Allotment 20 in D133201 lodged in the Land Titles Office.

Secondly: Portion of the land comprised in Certificate of Title Volume 5852 Folio 234, being that portion of the free and unrestricted right(s) of way marked "A" on Filed Plan 41833 that is contained within, and forms a portion of, the land identified as Allotment 20 in D133201 lodged in the Land Titles Office, to the intent that the portion of the right(s) of way will merge and be extinguished in the fee simple in the said land identified as Allotment 20 in D133201.

This notice is given under Section 16 of the Land Acquisition Act 1969.

#### 2. Compensation

A person who has or had an interest consisting of native title or an alienable interest in the land that is divested or diminished by the acquisition or the enjoyment of which is adversely affected by the acquisition who does not receive an offer of compensation from the Authority may apply to the Authority for compensation.

#### 2A. Payment of professional costs relating to acquisition (Section 26B)

If you are the owner in fee simple of the land to which this notice relates, you may be entitled to a payment of up to \$10,000 from the Authority for use towards the payment of professional costs in relation to the acquisition of the land.

Professional costs include legal costs, valuation costs and any other costs prescribed by the Land Acquisition Regulations 2019.

#### 3. Inquiries

Inquiries should be directed to: Daniel Tuk GPO Box 1533 Adelaide SA 5001 Telephone: 08 7133 2479

#### Dated: 19 March 2024

The Common Seal of the COMMISSIONER OF HIGHWAYS was hereto affixed by authority of the Commissioner in the presence of:

ROCCO CARUSO Manager, Property Acquisition (Authorised Officer) Department for Infrastructure and Transport

#### DIT 2023/02648/01

#### LAND ACQUISITION ACT 1969

#### SECTION 16

#### Form 5—Notice of Acquisition

#### 1. Notice of acquisition

The Commissioner of Highways (the Authority), of 83 Pirie Street, Adelaide SA 5000, acquires the following interests in the following land: Comprising an unencumbered estate in fee simple in that piece of land being the whole of Allotment 323 in Filed Plan 19503 comprised in Certificate of Title Volume 5294 Folio 921.

This notice is given under Section 16 of the Land Acquisition Act 1969.

#### 2. Compensation

A person who has or had an interest consisting of native title or an alienable interest in the land that is divested or diminished by the acquisition or the enjoyment of which is adversely affected by the acquisition who does not receive an offer of compensation from the Authority may apply to the Authority for compensation.

#### 2A. Payment of professional costs relating to acquisition (Section 26B)

If you are the owner in fee simple of the land to which this notice relates, you may be entitled to a payment of up to \$10,000 from the Authority for use towards the payment of professional costs in relation to the acquisition of the land.

Professional costs include legal costs, valuation costs and any other costs prescribed by the *Land Acquisition Regulations 2019*.

#### 3. Inquiries

Inquiries should be directed to: Petrula Pettas GPO Box 1533 Adelaide SA 5001 Telephone: 08 7133 2457

Dated: 19 March 2024

The Common Seal of the COMMISSIONER OF HIGHWAYS was hereto affixed by authority of the Commissioner in the presence of:

ROCCO CARUSO Manager, Property Acquisition (Authorised Officer) Department for Infrastructure and Transport

DIT 2022/02714/01

LAND ACQUISITION ACT 1969

SECTION 16

Form 5-Notice of Acquisition

#### 1. Notice of acquisition

The Commissioner of Highways (the Authority), of 83 Pirie Street, Adelaide SA 5000, acquires the following interests in the following land: Comprising an unencumbered estate in fee simple in that piece of land being the whole of Allotments 227, 228 and 229 in Filed Plan 12391 comprised in Certificate of Title Volume 5090 Folio 710.

This notice is given under Section 16 of the Land Acquisition Act 1969.

#### 2. Compensation

A person who has or had an interest consisting of native title or an alienable interest in the land that is divested or diminished by the acquisition or the enjoyment of which is adversely affected by the acquisition who does not receive an offer of compensation from the Authority may apply to the Authority for compensation.

#### 2A. Payment of professional costs relating to acquisition (Section 26B)

If you are the owner in fee simple of the land to which this notice relates, you may be entitled to a payment of up to \$10,000 from the Authority for use towards the payment of professional costs in relation to the acquisition of the land.

Professional costs include legal costs, valuation costs and any other costs prescribed by the Land Acquisition Regulations 2019.

#### 3. Inquiries

Inquiries should be directed to: Rob Gardner GPO Box 1533 Adelaide SA 5001 Telephone: 08 7133 2415

#### Dated: 20 March 2024

The Common Seal of the COMMISSIONER OF HIGHWAYS was hereto affixed by authority of the Commissioner in the presence of:

ROCCO CARUSO Manager, Property Acquisition (Authorised Officer) Department for Infrastructure and Transport

DIT 2022/08316/01

#### LIVESTOCK ACT 1997

#### SECTION 63(1)(A)

#### Appointment of Chief Inspector of Stock

Pursuant to Section 63(1)(a) of the *Livestock Act 1997*, I, Clare Scriven, Minister for Primary Industries and Regional Development, hereby appoint Elise Katherine Spark as Chief Inspector of Stock.

This appointment will remain in force until cessation of employment at the Department of Primary Industries and Regions or unless revoked earlier.

Pursuant to Section 63(3) of the *Livestock Act* 1997 this appointment revokes Elise Katherine Spark's appointment dated 28 September 2023 as a deputy Chief Inspector of Stock.

Dated: 20 March 2024

HON CLARE SCRIVEN MLC Minister for Primary Industries and Regional Development

#### MAJOR EVENTS ACT 2013

#### SECTION 6B

#### Declaration of a Major Event

PURSUANT to section 6B of the *Major Events Act 2013*, I, Hon. Zoe Bettison MP, Minister for Tourism declare the 2024 AFL Gather Round to be held from 4 to 7 April 2024 to be declared a major event.

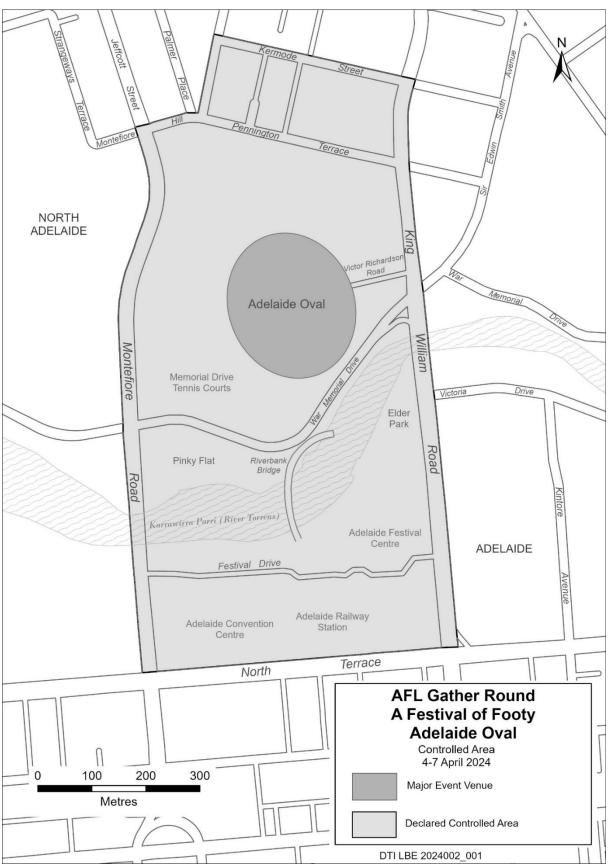
By virtue of the provisions of the Major Events Act 2013, I do hereby:

- 1. Declare the 2024 AFL Gather Round to be a major event for the purposes of the Act.
- 2. Specify the major event period for the event to be 4 April inclusive from 7.00am on 4 April 2024 to 11.59 pm on 7 April 2024.
- 3. Declare Declare the major event venues to be:
  - a) Adelaide Oval, Elder Park, and Pinky Flat 4 to 7 April 2024 as shown as the "Major Event Venue" in the map and specify an area bounded by the northern boundary of North Terrace, King William Road, Kermode Street, Palmer Place (South of Kermode Street), Montefiore Hill and Montefiore Road as a controlled area in relation to the event and shown as "Declared Controlled Area" in the map.
  - b) Norwood Oval 5 to 7 April 2024 as shown as the "Major Event Venue" in the map and specify any public place or part of a public place that is within 250 metres from the boundary of the major event venue as a controlled area in relation to the event and shown as "Declared Controlled Area" in the map.
  - c) Summit Sport and Recreation Park 6 to 7 April 2024 as shown as the "Major Event Venue" in the map and specify any public place or part of a public place that is within 250 metres from the boundary of the major event venue as a controlled area in relation to the event and shown as "Declared Controlled Area" in the map.
  - d) The Parade 7 April 2024 as shown as the "Major Event Venue" in the map and specify any public place or part of a public place that is within 250 metres from The Parade, between Portrush Road and Woods Street as a controlled area in relation to the event and shown as "Declared Controlled Area" in the map.
- 4. Designate the Australian Football League (ABN 97 489 912 318) to be the event organiser as detailed under 3a, 3b and 3c above.
- 5. Designate the South Australian Tourism Commission (ABN 80 485 623 691) to be the event organiser as detailed under 3d above.
- 6. Declare the following provisions of Part 3 of the Act apply to the event, the major event venue for the event and the controlled area for the event:
  - a. Section 8.
  - b. Section 10.
  - c. Section 11.
  - d. Section 12. e. Section 13.
  - f. Section 13.
  - f. Section 14.
- 7. Being satisfied that the title "2024 AFL Gather Round" and the logo as it appears below are sufficiently connected with the identity and conduct of the major event, and that the event has commercial arrangements that are likely to be adversely affected by the unauthorised use of the title and logo, I hereby declare, pursuant to section 14(1) of the Act, that "2024 AFL Gather Round" is an official title and the logo as it appears below is an official logo in respect of the event.

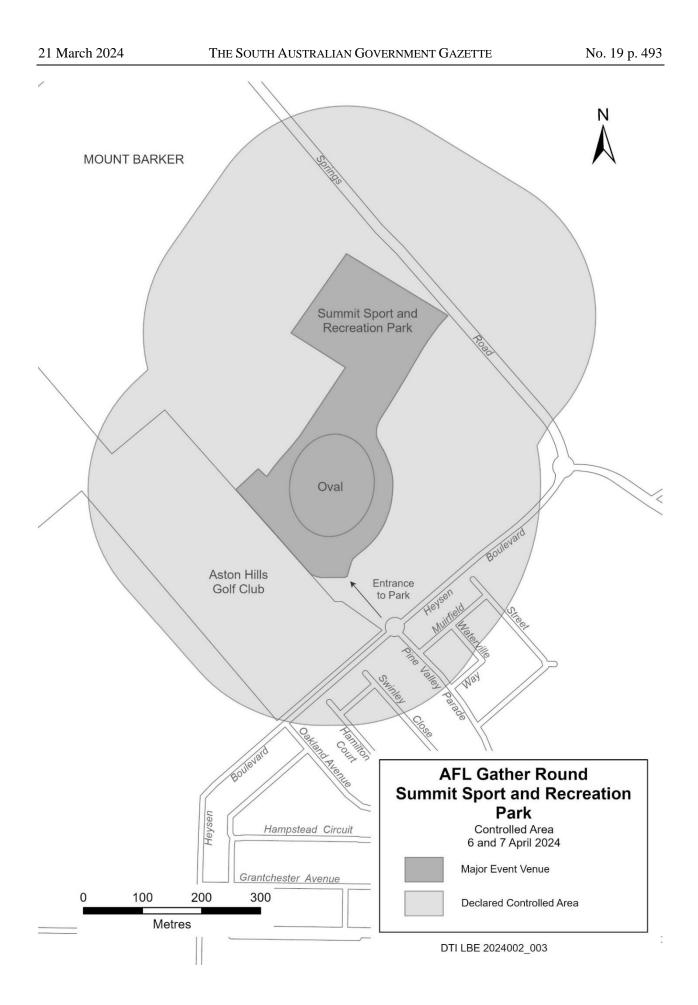


Dated: 17 March 2024

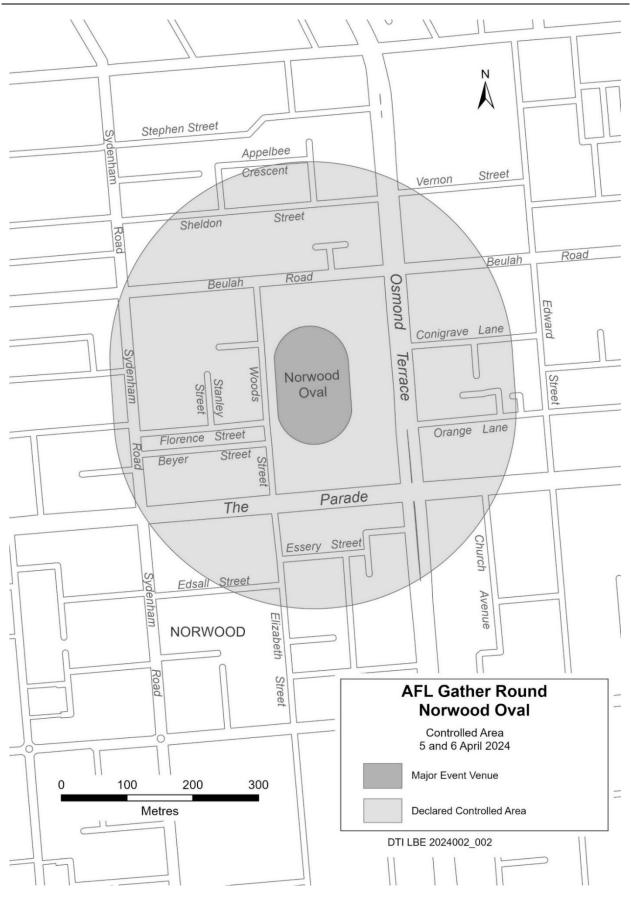
HON ZOE BETTISON MP Minister for Tourism

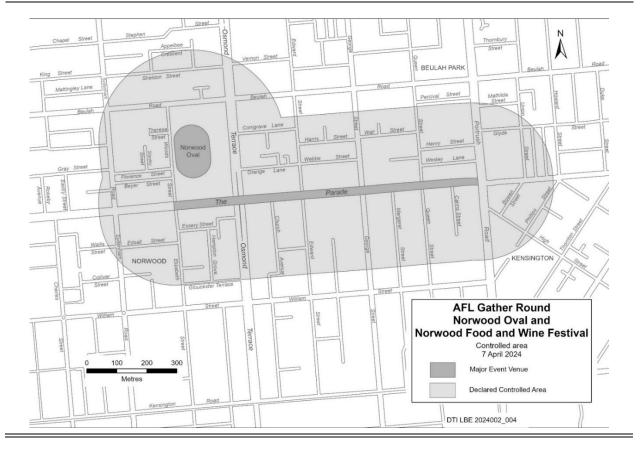


MAPS OF CONTROLLED AREAS FOR 2024 AFL GATHER ROUND



21 March 2024





#### NATIONAL ENERGY RETAIL LAW (SOUTH AUSTRALIA) LAW Section 238AD

Notice of Making of National Energy Retail Amendment (Other Gases) Rule 2024

I, Tom Koutsantonis, Minister for Energy and Mining for the Crown in right of the State of South Australia, as the Minister administering the *National Energy Retail Law (South Australia) Act 2011* of South Australia, hereby make the National Energy Retail Amendment (Other Gases) Rule 2024 under section 238AD of the *National Energy Retail Law (South Australia) Act 2011* on the unanimous recommendation of the Ministers of the participating jurisdictions sitting as the Ministerial Council on Energy for the purposes of that section.

This Rule has been signed by me for the purposes of identification as the National Energy Retail Amendment (Other Gases) Rule 2024 and commences operation on 12 March 2024(the commencement date).

Dated: 12 March 2024

HON TOM KOUTSANTONIS MP Minister for Energy and Mining

#### NATIONAL GAS (SOUTH AUSTRALIA) LAW

SECTION 294FD

Notice of Making of National Gas Amendment (Other Gases) Rule 2024

I, Tom Koutsantonis, Minister for Energy and Mining for the Crown in right of the State of South Australia, as the Minister administering the *National Gas (South Australia) Act 2008* of South Australia, hereby make the National Gas Amendment (Other Gases) Rule 2024 under section 294FD of the National Gas (South Australia) Law on the unanimous recommendation of the Ministers of the participating jurisdictions sitting as the Ministerial Council on Energy for the purposes of that section.

This Rule has been signed by me for the purposes of identification as the National Gas Amendment (Other Gases) Rule 2024 and, unless specified below, commences operation on 12 March 2024(the commencement date).

Schedule 2 commences 20 business days after the commencement date.

Schedule 3 commences two months after the commencement date.

Schedule 4 commences three months after the commencement date.

Schedule 5 commences immediately after the commencement of Schedules 1, 2 and 3 to the National Gas Amendment (DWGM distribution connected facilities) Rule 2022 No. 3.

Schedule 6 commences on 31 July 2024.

Schedule 7 commences on 3 March 2025.

Schedule 8 commences on 3 March 2025.

Dated: 12 March 2024

HON TOM KOUTSANTONIS MP Minister for Energy and Mining

#### PETROLEUM AND GEOTHERMAL ENERGY ACT 2000

#### Application for Renewal of Associated Activities Licence-AAL 224

Pursuant to section 65(6) of the Petroleum and Geothermal Energy Act 2000 and delegation dated 27 November 2023, notice is hereby given that an application for the renewal of associated activities licence (AAL) 224 over the area described below has been received from:

#### Bass Oil Cooper Basin Pty Ltd

The application will be determined on or after 19 April 2024.

#### Description of application area

All that part of the State of South Australia, bounded as follows:

Commencing at a point being the intersection of latitude 27°06'15"S GDA94

and longitude 140°20'00"E AGD66,

thence east to longitude 140°20'20"E GDA94, south to latitude 27°06'35"S GDA94, east to longitude 140°20'35"E GDA94, south to latitude 27°06'45"S GDA94,

east to longitude 140°20'55"E GDA94, south to latitude 27°07'10"S GDA94,

east to longitude 140°21'00"E GDA94, south to latitude 27°07'35"S GDA94, east to longitude 140°21'05"E GDA94, south to latitude 27°07'35"S GDA94, east to longitude 140°21'05"E GDA94, south to latitude 27°07'55"S GDA94, east to longitude 140°21'15"E GDA94, south to latitude 27°08'15"S GDA94, east to longitude 140°21'25"E GDA94, south to latitude 27°09'00"S AGD66,

west to longitude 140°21'05"E GDA94, north to latitude 27°08'25"S GDA94,

west to longitude 140°20'55"E GDA94, north to latitude 27°08'00"S GDA94, west to longitude 140°20'50"E GDA94, north to latitude 27°07'45"S GDA94,

west to longitude 140°20'40"E GDA94, north to latitude 27°07'10"S GDA94,

west to longitude 140°20'35"E GDA94, north to latitude 27°07'00"S GDA94,

west to longitude 140°20'15"E GDA94, north to latitude 27°06'50"S GDA94, west to longitude 140°20'00"E AGD66, and north to the point of commencement.

AREA: 3.12 square kilometres approximately.

Dated: 12 March 2024

BENJAMIN ZAMMIT Executive Director Regulation and Compliance Division Department for Energy and Mining Delegate of the Minister for Energy and Mining

#### PETROLEUM AND GEOTHERMAL ENERGY ACT 2000

#### Grant of Associated Activities Licence-AAL 314

Notice is hereby given that the undermentioned Associated Activities Licence has been granted under the provisions of the Petroleum and Geothermal Energy Act 2000, pursuant to delegated powers dated 27 November 2023.

No of Licence	Licensees	Locality	Area in km2	Reference
AAL 314	Santos QNT Pty Ltd Drillsearch (513) Pty Limited	Cooper Basin	0.06	MER-2023/0261
All that part of the State of South Australia, bounded as follows:				
All coordinates GDA2020, Zone 54				
398121.170777 398101.305068	6885549.778390 6885596.052878			

398101.303008	000000000000000000000000000000000000000
398205.652692	6885633.848382
398307.413462	6885755.079902
398136.009682	6885898.878120
397968.750032	6886056.505282
397849.593302	6886175.584233
397807.859352	6886229.175823
397792.381382	6886259.213343
397779.199302	6886296.104113
397771.583012	6886332.796193
397769.292804	6886359.963160
397820.073296	6886360.397910
397821.156922	6886339.358813
397827.210072	6886310.068593
397837.778542	6886280.219703
397856.382492	6886245.920533
397885.478602	6886210.410003
398004.086482	6886091.879512
398168.122292	6885937.203392
398298.493852	6885827.847442
398377.730101	6885761.127460
398235.359187	6885591.559444
398121.170777	6885549.778390

AREA: 0.06 square kilometres approximately.

Dated: 13 March 2024

BENJAMIN ZAMMIT Executive Director Regulation and Compliance Division Department for Energy and Mining Delegate of the Minister for Energy and Mining

#### ROAD TRAFFIC ACT 1961

#### Authorisation to Operate Breath Analysing Instruments

I, GRANT STEVENS, Commissioner of Police, do hereby notify that on and from 15 March, 2024, the following persons were authorised

by the Commissioner of Police to operate breath analysing instruments as defined in and for the purposes of the:

• Road Traffic Act 1961;

• Harbors and Navigation Act 1993;

· Security and Investigation Industry Act 1995; and

• Rail Safety National Law (South Australia) Act 2012.

PD Number	Officer Name
12241	BERTA, Ashleigh Kate
12373	DAVY, Cole James
11966	KOLLIAS, Panagiotis Michael
13873	MARKHAM, Michael Owen
46585	MCKENZIE, Glen Jarrod
76250	MILNER, Sian Elizabeth
11361	PAECH, Hayley Suzanne
13288	PATERSON, Jared Bruce
76682	PATTERSON, Samuel James
12801	PYLE, Kane Devlin
13869	ROUNTREE, Leah Anne
12806	TAYLOR, Harrison Charles

Dated: 21 March 2024

Reference: 2024-0027

GRANT STEVENS Commissioner of Police

#### SHOP TRADING HOURS ACT 1977

Temporary Exemption

NOTICE is hereby given that pursuant to section 5(9)(b) of the Shop Trading Hours Act 1977 (the Act), I, Kyam Maher MLC, Minister for Industrial Relations and Public Sector, do hereby declare:

Shops within the ambit of sections 13(5a) and 13(5b) of the Act, situated within the Greater Adelaide Shopping District, are exempt • from the provisions of the Act on:

Saturday, 30 March 2024 until 5.00 pm

This exemption is subject to the following conditions:

- Normal trading hours prescribed by section 13 of the Act shall apply at all other times. The shopkeeper of a shop to which this exemption applies is only entitled to open the shop if each employee who works in the shop has voluntarily accepted an offer by the shopkeeper to work on that day.
- Any and all relevant industrial instruments are to be complied with.
- All work health and safety issues (in particular those relating to extended trading hours) must be appropriately addressed.

Dated: 19 March 2024

HON KYAM MAHER MLC Minister for Industrial Relations and Public Sector

# LOCAL GOVERNMENT INSTRUMENTS

#### CITY OF CHARLES STURT

ROADS (OPENING AND CLOSING) ACT 1991

Road Closing—Unmade Public Roads, Grange

NOTICE is hereby given, pursuant to Section 10 of the *Roads (Opening and Closing) Act 1991* that the City of Charles Sturt proposes to make a Road Process Order to close and merge with the adjoining landowner the unmade Public Roads adjoining Section 1659 Hundred of Yatala, more particularly delineated and lettered 'A', 'B' & 'C' on Preliminary Plan 24/0015.

The Preliminary Plan is available for public inspection at the offices of the City of Charles Sturt, 72 Woodville Road Woodville, and the Adelaide Office of the Surveyor-General located at Level 10, 83 Pirie Street Adelaide, during normal office hours. The Preliminary Plan can also be viewed at <u>www.sa.gov.au/roadsactproposals</u>.

Any application for easement or objection must set out the full name, address and details of the submission and must be fully supported by reasons. The application for easement or objection must be made in writing to the City of Charles Sturt, PO Box 1 Woodville SA 5011, within 28 days of this notice and a copy must be forwarded to the Surveyor-General at GPO Box 1815, Adelaide 5001. Where a submission is made, the applicant must be prepared to support their submission in person upon council giving notification of a meeting at which the matter will be considered.

Dated: 21 March 2024

PAUL SUTTON Chief Executive Officer

#### CITY OF NORWOOD PAYNEHAM & ST PETERS

LOCAL GOVERNMENT ACT 1999-SECTION 210(1)

Declaration of a Public Road

Notice is hereby given, pursuant to Section 210(1) of the *Local Government Act 1999*, that the Corporation of the City of Norwood Payneham & St Peters resolved at the Council meeting held on 16 January 2023, that the private road Allotment 37 in Filed Plan 3654 comprised in Certificate of Title Volume 5841 Folio 584 in the area named Kent Town is hereby declared as a public road. Dated: 21 March 2024

MARIO BARONE PSM Chief Executive Officer

#### CITY OF SALISBURY

LOCAL GOVERNMENT ACT 1999

Proposal to Lease or Licence Community Land

The City of Salisbury leases and licences various portions of community land to sporting and community clubs for recreational purposes in accordance with its Community Land Management Plan and relevant legislation. In most cases, these agreements are up to five years in length.

Notice is hereby given that at a meeting held on 26 February 2024, pursuant to Section 202 of the *Local Government Act 1999*, the Council of the City of Salisbury resolved to seek public comment on a proposal to lease portions of the following parcels of community land for sporting and recreational purposes for a period of up to 10 years.

- The land known as Adams Oval, Salisbury North identified as Allotment 64 in Deposited Plan 79579 comprised in Certificate of Title Volume 6139 Folio 470, and Allotment 325 in Deposited Plan 4886 comprised in Certificate of Title Volume 6139 Folio 471
- The land known as Burton Park, Burton identified as Allotment 800 in Deposited Plan 11295 comprised in Certificate of Title Volume 6082 Folio 87
- The land known as Ilberry Green, Valley View identified as Allotment 321 in Deposited Plan 7012 comprised in Certificate of Title Volume 5214 Folio 64
- The land known as Lindblom Park, Pooraka identified as Allotment 82 in Filed Plan 113191 comprised in Certificate of Title Volume 5793 Folio 279, and Allotment 72 in Deposited Plan 7304 comprised in Certificate of Title Volume 2730 Folio 43
- The land known as Manor Farm Oval, Salisbury East identified as Allotment 344 in Deposited Plan 8346 comprised in Certificate of Title Volume 5538 Folio 603, Allotment 195 in Deposited Plan 7406 comprised in Certificate of Title Volume 5532 Folio 980, Allotment 128 in Deposited Plan 7574 comprised in Certificate of Title Volume 5542 Folio 627, and Allotment 199 in Deposited Plan 7956 comprised in Certificate of Title Volume 3499 Folio 71
- The land known as Para Hills Oval, Para Hills identified as Allotment 831 in Deposited Plan 6758 comprised in Certificate of Title Volume 5552 Folio 560, and Allotment 245 in Deposited Plan 7472 comprised in Certificate of Title Volume 5552 Folio 561
- The land known as Pooraka Unity Park, Pooraka identified as Allotment 20 in Deposited Plan 29459 comprised in Certificate of Title Volume 6073 Folio 16
- The land known as Prettejohn Gully, Para Hills identified as Allotment 2001 in Deposited Plan 87012 comprised in Certificate of Title Volume 6084 Folio 459
- The land known as Reg Groth Reserve, Parafield Gardens identified as Allotment 606 in Deposited Plan 20894 comprised in Certificate
  of Title Volume 6134 Folio 960
- The land known as Rowe Park (Upper), Ingle Farm identified as Allotment 1922 in Deposited Plan 9409 comprised in Certificate of Title Volume 5538 Folio 220
- The land known as Rowe Park (Lower), Ingle Farm identified as Allotment 1 in Deposited Plan 9306 comprised in Certificate of Title Volume 5538 Folio 219
- The land known as Salisbury North Oval, Salisbury North identified as Allotment 538 in Deposited Plan 4893 comprised in Certificate of Title Volume 5874 Folio 711, Allotment A in R Plan 5535 comprised in Certificate of Title Volume 6034 Folio 239, and Allotment 4 in Deposited Plan 46887 comprised in Certificate of Title Volume 5848 Folio 774

- The land known as Salisbury Oval, Salisbury identified as Allotment 100 in Deposited Plan 119965 comprised in Certificate of Title Volume 6218 Folio 507
- The land known as Sussex Court Reserve, Salisbury Park identified as Allotment 5 in Filed Plan 9975 comprised in Certificate of Title Volume 5492 Folio 501, and Allotment 27 in Filed Plan 218894 comprised in Certificate of Title Volume 5907 Folio 424
- The land known as The Paddocks, Para Hills West identified as Allotment 12 in Filed Plan 15515 comprised in Certificate of Title Volume 5471 Folio 511, and Allotment 92 in Deposited Plan 11000 comprised in Certificate of Title Volume 5542 Folio 647
- The land known as Twell Green, Para Hills identified as Allotment 198 in Deposited Plan 7567 comprised in Certificate of Title Volume 5552 Folio 456, Allotment 199 in Deposited Plan 7567 comprised in Certificate of Title Volume 5798 Folio 136, Allotment 1 in Deposited Plan 8230 comprised in Certificate of Title Volume 4223 Folio 726, Allotment 194 in Deposited Plan 7588 comprised in Certificate of Title Volume 5798 Folio 137, and Allotment 191 in Deposited Plan 7588 comprised in Certificate of Title Volume 5798 Folio 137, and Allotment 191 in Deposited Plan 7588 comprised in Certificate of Title Volume 5798 Folio 137, and Allotment 191 in Deposited Plan 7588 comprised in Certificate of Title Volume 5740 Folio 149
- The land known as Underdown Park, Salisbury North identified as Allotment 1 in Deposited Plan 9593 comprised in Certificate of Title Volume 6201 Folio 293
- The land known as Yalumba Drive Reserve, Paralowie identified as Allotment 207 in Filed Plan 11354 comprised in Certificate of Title Volume 5541 Folio 794, Allotment 124 in Deposited Plan 10870 comprised in Certificate of Title Volume 5553 Folio 963, and Allotment 34 in Deposited Plan 10215 comprised in Certificate of Title Volume 5823 Folio 754

Feedback on the proposal is welcomed. Feedback must include the full name and address of the person making the submission and must be fully supported by reasoning.

Council invites written submissions on the proposal by close of business on Monday 15 April 2024 and addressed to the Chief Executive Officer, City of Salisbury, PO Box 8, SALISBURY SA 5108 or via email to city@salisbury.sa.gov.au

For further information please visit <u>www.salisbury.sa.gov.au</u> or contact Lavinia Morcoase, Senior Club Leasing Officer, on (08) 8406 8537 or <u>LMorcoase@salisbury.sa.gov.au</u>

Dated: 21 March 2024

JOHN HARRY Chief Executive Officer

#### REGIONAL COUNCIL OF GOYDER

ROADS (OPENING AND CLOSING) ACT 1991

#### Road Closure—Public Road, Farrell Flat

NOTICE is hereby given, pursuant to section 10 of the *Roads (Opening and Closing) Act 1991*, that the Regional Council of Goyder proposes to make a Road Process Order to close and sell to the adjoining land owner a portion of public road adjoining Allotment 100 in D60115 in the Town of Farrell Flat, Hundred of Hanson, more particularly delineated and lettered 'A' in Preliminary Plan PP 24/0014.

The Preliminary Plan and Statement of Persons Affected is available for public inspection at the offices of the Regional Council of Goyder, 1 Market Square, Burra and the Adelaide Office of the Surveyor-General during normal office hours. The Preliminary Plan may also be viewed at <a href="http://www.sa.gov.au/roadsactproposals">www.sa.gov.au/roadsactproposals</a>

Any application for easement or objection must set out the full name, address and details of the submission and must be fully supported by reasons.

The application for easement or objection must be made in writing to the Regional Council of Goyder, 1 Market Square, Burra WITHIN 28 DAYS OF THIS NOTICE and a copy must be forwarded to the Surveyor-General at GPO Box 1815 Adelaide 5001. Where an objection is made, the Council will give notification of a meeting at which the matter will be considered.

Dated: 21 March 2024

DAVID STEVENSON Chief Executive Officer

#### DISTRICT COUNCIL OF LOWER EYRE PENINSULA

ROADS (OPENING AND CLOSING) ACT 1991

Road Opening—Sullivan Drive, Point Boston

NOTICE is hereby given, pursuant to section 10 of the *Roads (Opening and Closing) Act 1991*, that the District Council of Lower Eyre Peninsula proposes to make a Road Process Order to open portions of Common Property in CP 25691 more particularly delineated and numbered 1.3.4.5 & 6 on Preliminary Plan 24/0016.

The Preliminary Plan and Statement of Persons Affected is available for Public inspection at the offices of the District Council of Lower Eyre Peninsula, 32 Railway Terrace, Cummins SA 5631 (PO Box 41) and 38 Washington Street, Port Lincoln SA 5606 (PO Box 130) and the Adelaide Office of the Surveyor-General during normal office hours. The Preliminary Plan can also be viewed at www.sa.gov.au/roadsactproposals.

Any application for easement or objection must set out the full name, address and details of the submission and must be fully supported by reasons. The application for easement or objection must be made in writing to the District Council of Lower Eyre Peninsula, 32 Railway Terrace, Cummins SA 56310r mailed to PO Box 41, Cummins SA 5631 WITHIN 28 DAYS ON THIS NOTICE. And a copy must be forwarded to the Surveyor-General at GPO Box 1815, Adelaide SA 5001. Where a submission is made, the applicant must be prepared to support their submission in person upon Council giving notification of a meeting at which the matter will be considered.

Dated: 21 March 2024

LEITH BLACKER Director, Infrastructure & Development

# **PUBLIC NOTICES**

NATIONAL ELECTRICITY LAW

Notice of Making of Final Rule Determinations and Final Rules

The Australian Energy Market Commission (AEMC) gives notice under the National Electricity Law as follows:

Under ss 102 and 103, the making of the *National Electricity Amendment (Sharing concessional finance benefits with consumers) Rule 2024 No. 7* (Ref. ERC0349) and related final determination. All provisions commence on **29 March 2024.** 

Under ss 102 and 103, the making of the *National Electricity Amendment (Accommodating financeability in the regulatory framework) Rule 2024 No. 8* (Ref. ERC0348) and related final determination. All provisions commence on **29 March 2024**.

Under ss 102 and 103, the making of the *National Electricity Amendment (Enhancing reserve information) Rule 2024 No. 6* (Ref. ERC0295) and related final determination. Schedule 1 of this Rule commences 1 July 2025 and Schedule 2 of this Rule commences 1 July 2027.

Documents referred to above are available on the AEMC's website and are available for inspection at the AEMC's office.

Australian Energy Market Commission Level 15, 60 Castlereagh St Sydney NSW 2000 Telephone: (02) 8296 7800 www.aemc.gov.au

Dated: 21 March 2024

#### TRUSTEE ACT 1936

PUBLIC TRUSTEE

#### Estates of Deceased Persons

In the matter of the estates of the undermentioned deceased persons:

GRAY Betty Mary late of 18 Cudmore Terrace Marleston Of no occupation who died 21 June 2023 KLIMOVA Alevtina Borisovna late of 74 Connell Street Davoren Park Of no occupation who died 5 September 2022 KOZLOWSKI Wendy Maureen late of 16-24 Penneys Hill Road Hackham Retired Cleaner who died 23 September 2023 MARTIN Desiree Joan late of 328 Fullarton Road Fullarton Retired Teacher who died 19 December 2023 SIRED Olive Mary late of 2 Jean Street Oaklands Park retired canteen manager who died 19 August 2023 UPTON Lola Winifrede late of 66 Webb Street Clare retired legal secretary who died 15 December 2023 VEITCH Anne late of 3 Burnley Grove Mitchell Park Of no occupation who died 12 October 2023

Notice is hereby given pursuant to the *Trustee Act 1936*, the *Inheritance (Family Provision) Act 1972* and the *Family Relationships Act 1975* that all creditors, beneficiaries, and other persons having claims against the said estates are required to send, in writing, to the office of Public Trustee at GPO Box 1338, Adelaide SA 5001, full particulars and proof of such claims, on or before 19 April 2024 otherwise they will be excluded from the distribution of the said estate; and notice is also hereby given that all persons indebted to the said estates are required to pay the amount of their debts to the Public Trustee or proceedings will be taken for the recovery thereof; and all persons having any property belonging to the said estates are forthwith to deliver same to the Public Trustee.

Dated: 21 March 2024

N. S. RANTANEN Public Trustee

# **NOTICE SUBMISSION**

The South Australian Government Gazette is published each Thursday afternoon.

Notices must be emailed by 4 p.m. Tuesday, the week of publication.

Submissions are formatted per the gazette style and a proof will be supplied prior to publication, along with a quote if applicable. Please allow one day for processing notices.

Alterations to the proof must be returned by 4 p.m. Wednesday.

### Gazette notices must be submitted as Word files, in the following format:

- Title—the governing legislation
- Subtitle—a summary of the notice content
- Body-structured text, which can include numbered lists, tables, and images
- Date—day, month, and year of authorisation
- Signature block-name, role, and department/organisation authorising the notice

### Please provide the following information in your email:

- Date of intended publication
- Contact details of the person responsible for the notice content
- Name and organisation to be charged for the publication-Local Council and Public notices only
- Purchase order, if required—Local Council and Public notices only

EMAIL:	governmentgazettesa@sa.gov.au
PHONE:	(08) 7133 3552
WEBSITE:	www.governmentgazette.sa.gov.au

All instruments appearing in this gazette are to be considered official, and obeyed as such

Printed and published weekly by authority of T. FORESTO, Government Printer, South Australia \$8.55 per issue (plus postage), \$430.00 per annual subscription—GST inclusive Online publications: <u>www.governmentgazette.sa.gov.au</u>