

THE SOUTH AUSTRALIAN GOVERNMENT GAZETTE

PUBLISHED BY AUTHORITY

Adelaide, Thursday, 12 December 2019

CONTENTS

Appointments, Resignations, Etc. 4252 Corporations and District Councils—Notices. 4305 Environment Protection Act 1993—Notices. 4253 Fisheries Management (Prawn Fisheries) 4255 Regulations 2017—Notice 4255 Gaming Machines Act 1992—Notice 4256 Housing Improvement Act 2016—Notice 4257 Land Acquisition Act 1969—Notice 4257 Land Acquisition Act 1969—Notice 4257 Land Agents Act 1994—Notice 4258 Mining Act 1971—Notices. 4258 National Electricity Law—Notice 4312 National Parks and Wildlife Act 1972—Notices. 4283 National Parks and Wildlife (National Parks) 4283	Acts Assented To	4252
Environment Protection Act 1993—Notices	Appointments, Resignations, Etc	4252
Fisheries Management (Prawn Fisheries) 4255 Regulations 2017—Notice	Corporations and District Councils-Notices	4305
Regulations 2017—Notice	Environment Protection Act 1993-Notices	4253
Gaming Machines Act 1992—Notice 4256 Housing Improvement Act 2016—Notice 4257 Land Acquisition Act 1969—Notice 4257 Land Agents Act 1994—Notice 4258 Mental Health Act 2009—Notices 4258 Mining Act 1971—Notices 4258 National Electricity Law—Notice 4312 National Parks and Wildlife Act 1972—Notices 4283	Fisheries Management (Prawn Fisheries)	
Housing Improvement Act 2016—Notice4257Land Acquisition Act 1969—Notice4257Land Agents Act 1994—Notice4258Mental Health Act 2009—Notices4258Mining Act 1971—Notice4258National Electricity Law—Notice4312National Parks and Wildlife Act 1972—Notices4283	Regulations 2017—Notice	4255
Land Acquisition Act 1969—Notice 4257 Land Agents Act 1994—Notice 4258 Mental Health Act 2009—Notices 4258 Mining Act 1971—Notices 4258 National Electricity Law—Notice 4312 National Parks and Wildlife Act 1972—Notices 4283	Gaming Machines Act 1992-Notice	4256
Land Acquisition Act 1969—Notice 4257 Land Agents Act 1994—Notice 4258 Mental Health Act 2009—Notices 4258 Mining Act 1971—Notices 4258 National Electricity Law—Notice 4312 National Parks and Wildlife Act 1972—Notices 4283	Housing Improvement Act 2016-Notice	4257
Land Agents Act 1994—Notice4258Mental Health Act 2009—Notices4258Mining Act 1971—Notices4258National Electricity Law—Notice4312National Parks and Wildlife Act 1972—Notices4283	Land Acquisition Act 1969-Notice	4257
Mining Act 1971—Notices		
National Electricity Law—Notice	Mental Health Act 2009-Notices	4258
National Parks and Wildlife Act 1972-Notices 4283	Mining Act 1971—Notices	4258
	National Electricity Law-Notice	4312
National Parks and Wildlife (National Parks)	National Parks and Wildlife Act 1972-Notices	4283
	National Parks and Wildlife (National Parks)	
Regulations 2016—Notice	Regulations 2016—Notice	4283

Petroleum and Geothermal Energy Act 2000—Notice	4284
Prices Act 1948—Notice	4285
Proclamations	4291
Return to Work Act 2014—Notice	4285
Road Traffic Act 1961—Notices	4285
Road Traffic (Road Rules—Ancillary and Miscellaneous	
Provisions) Regulations 2014—Notice	4286
Roads (Opening and Closing) Act 1991-Notices	
Rules of Court	
Magistrates Court Rules 1992-(Amendment 80)	4297
Training and Skills Development Act 2008—Notice	4289
Trustee Act 1936—Administration of Estates	4312
Unclaimed Moneys Act 1891—Notice	

All public Acts appearing in this gazette are to be considered official, and obeyed as such

Printed and published weekly by authority of S. SMITH, Government Printer, South Australia \$7.70 per issue (plus postage), \$387.60 per annual subscription—GST inclusive Online publications: <u>www.governmentgazette.sa.gov.au</u>

Department of the Premier and Cabinet Adelaide, 12 December 2019 he name and on behalf of Her Maiesty

His Excellency the Governor directs it to be notified for general information that he has in the name and on behalf of Her Majesty The Queen, this day assented to the undermentioned Acts passed by the Legislative Council and House of Assembly in Parliament assembled, viz.:
No. 40 of 2019—Architectural Practice (Continuing Professional Development) Amendment Act 2019 An Act to amend the Architectural Practice Act 2009.
No. 41 of 2019—Lotteries Act 2019 An Act to regulate the conduct of lotteries in the State, to make related amendments to the Lottery and Gaming Act 1936 and for other purposes.
No. 42 of 2019—Gambling Administration Act 2019 An Act to regulate and control gambling activities in the State, to repeal the Gambling Administration Act 1995 and for other purposes.
No. 43 of 2019—Crown Land Management (Section 78B Leases) Amendment Act 2019 An Act to amend the Crown Land Management Act 2009.
No. 44 of 2019—Statutes Amendment (Gambling Regulation) Act 2019 An Act to amend the Authorised Betting Operations Act 2000, the Casino Act 1997, the Gaming Machines Act 1992, the Liquor Licensing Act 1997, the Problem Gambling Family Protection Orders Act 2004 and the State Lotteries Act 1966.
By command, STEVEN SPENCE MARSHALL
Premier
Department of the Premier and Cabinet Adelaide, 12 December 2019
His Excellency the Governor in Executive Council revoked the appointment of Carolyn Jennifer Adlam as a Member and Charles Samuel Thomas as a Deputy Member to Carolyn Jennifer Adlam, of the South Australian Fire and Emergency Services Commission Board, effective from 12 December 2019 - pursuant to the provisions of the Fire and Emergency Services Act 2005 and Section 36 of the Acts Interpretation Act 1915.
By command, STEVEN SPENCE MARSHALL
19EMS004CS Premier
Department of the Premier and Cabinet
Adelaide, 12 December 2019 His Excellency the Governor in Executive Council has been pleased to appoint the undermentioned to the South Australian Film
Corporation, pursuant to the provisions of the South Australian Film Corporation Act 1972: Member: from 12 December 2019 until 11 December 2022
Rebecca Elaine Summerton By command, STELIDE SPENCE MARGUAL
19IS/019CS STEVEN SPENCE MARSHALL Premier
Department of the Premier and Cabinet Adelaide, 12 December 2019
His Excellency the Governor in Executive Council has been pleased to appoint the undermentioned to the Construction Industry Long Service Leave Board, pursuant to the provisions of the Construction Industry Long Service Leave Act 1987:
Member: from 12 December 2019 until 30 June 2022 Derek Martin Stapleton
Deputy Member: from 12 December 2019 until 30 June 2022 Alexandra Russell (Deputy to Stapleton) Demi Brown (Deputy to Moore)
By command, STEVEN SPENCE MARSHALL
T&F19/111CS
Department of the Premier and Cabinet
Adelaide, 12 December 2019
His Excellency the Governor in Executive Council has been pleased to appoint the undermentioned to the South Australian Fire and Emergency Services Commission Board, pursuant to the provisions of the Fire and Emergency Services Act 2005: Member: from 12 December 2019 until 30 October 2021
Max Adlam
Deputy Member: from 12 December 2019 until 30 October 2021 Charles Samuel Thomas (Deputy to Adlam)
By command, STEVEN SPENCE MARSHALL
19EMS004CS Premier

Member: from 18 December 2019 until 17 December 2022 Eleanor Frances Nelson Belinda Jane Powell Nora Ann Bloor Garth Dodd Susan Joan MacDonald Deputy Member: from 18 December 2019 until 17 December 2022 Kevin John Hill (Deputy to Bloor) Presiding Member: from 18 December 2019 until 17 December 2022 Eleanor Frances Nelson First Deputy Presiding Member: from 18 December 2019 until 17 December 2022 Belinda Jane Powell By command, STEVEN SPENCE MARSHALL Premier 19COR010CS

His Excellency the Governor in Executive Council has been pleased to appoint the undermentioned to the Parole Board of South Australia,

His Excellency the Governor in Executive Council has been pleased to appoint Ian Douglas Press as a Judge of the District Court of South Australia from 20 January 2020 - pursuant to Section 12 of the District Court Act 1991. By command,

STEVEN SPENCE MARSHALL Premier

Department of the Premier and Cabinet Adelaide, 12 December 2019

Department of the Premier and Cabinet Adelaide, 12 December 2019

Department of the Premier and Cabinet Adelaide, 12 December 2019

His Excellency the Governor in Executive Council has been pleased to designate Ian Douglas Press as a Judge of the Environment, Resources and Development Court of South Australia from 20 January 2020 - pursuant to Section 8 (6) of the Environment, Resources and Development Court Act 1993.

By command,

STEVEN SPENCE MARSHALL Premier

Department of the Premier and Cabinet Adelaide, 12 December 2019

His Excellency the Governor in Executive Council has been pleased to appoint Helen Tracey Scott as the Commissioner of the Lotteries Commission of South Australia for a term commencing on 1 January 2020 and expiring on 19 March 2022, or whenever she ceases to hold an executive level position in the Department of Treasury and Finance, whichever is the earlier - pursuant to the provisions of the State Lotteries Act 1966.

By command.

STEVEN SPENCE MARSHALL Premier

Legislative Council Office Adelaide, 4 December 2019

Forwarded to the Honourable the Premier, the following Resolution, passed by the Legislative Council on 4 December 2019:

That the Regulations made under the Planning, Development and Infrastructure Act 2016 concerning Development Assessment, made on 27 June 2019 and laid on the Table of this Council on 2 July 2019, be disallowed.

CHRIS SCHWARZ Clerk of the Legislative Council

ENVIRONMENT PROTECTION ACT 1993

Prohibition on Taking Water affected by Site Contamination

I, ANDREW WALTER PRUSZINSKI, Manager of Site Contamination and Delegate of the Environment Protection Authority ('the Authority'), being satisfied that site contamination exists that affects or threatens groundwater and that action is necessary pursuant to section 103S of the Environment Protection Act 1993 to prevent actual or potential harm to human health or safety hereby prohibit the taking of groundwater from the 1st Quaternary aquifer (as defined below) within the area specified in the map to this notice, other than for environmental assessment or environmental monitoring purposes or as approved in writing by the Authority.

This Notice relates to groundwater in:

(i) The 1st Quaternary aquifer, being the body of groundwater 0 to approximately 17 metres below the ground surface within the specified area

T&F19/115CS

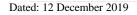
AGO0169-19CS

AG00169-19CS

pursuant to the provisions of the Correctional Services Act 1982:

NORTH ADELAIDE HINDMARSH ADAM STRE WINWOOD STREET REID STREE ANDERSON STREET STREET ANDERSON STREET PN ING TREE TIRI TREE WEST THEBARTON ROAD TRE OSMAN PLACE ASHWIN PARADE THEBARTON ADELAIDE STREET AMES STREET DEW STREET SMITH STREET NDOLPH STREET DOVE STREE LIGHT TERRACE ASHLEY STREET CHAPEL STREET GEORGE STREET TORRENSVILLE MARIA STREET INTORE ST MILE END UNCTION EPA Groundwater Prohibition Area Suburb EPA GIS19_0022

The site contamination affecting the groundwater is in the form of chlorinated hydrocarbons, petroleum hydrocarbons and metals which represent actual or potential harm to human health or safety. This prohibition becomes official upon the gazettal of this notice.



A. PRUSZINSKI Manager, Site Contamination Environment Protection Authority

ENVIRONMENT PROTECTION ACT 1993

SECTION 69

Revocation of Collection Depot Approval

I, ANDREA KAYE WOODS, Delegate of the Environment Protection Authority ('the Authority'), pursuant to Section 69 of the Environment Protection Act 1993 (SA) ('the Act') hereby:

1. Revocation of collection depot approval:

Revoke the approval of the collection depot identified by reference to the following matters, which previously received all containers belonging to a class of containers that were approved as Category B Containers:

- (a) the name of the collection depot described in Column 1 of Schedule 1 of this Notice;
- (b) the name of the proprietor of the depot identified in Column 3 of Schedule 1 of this Notice;
- (c) the location of the depot described in Columns 4-6 of Schedule 1 of this Notice.
 - SCHEDULE 1

Column 1 Depot Name	Column 2 Company Name	Column 3 Proprietors	Column 4 Depot Location Street	Column 5 Depot Location Suburb	Column 6 Cert of Title Volume	Column 7 Collection Area
Parham Feeding Services	Parham Feeding Services	Michael Parham	Birdwood Road	GUMERACHA	5157/526	Regional
Dated: 12 December 2019					ANDREA K	AVE WOODS

Delegate of the Environment Protection Authority

FISHERIES MANAGEMENT (PRAWN FISHERIES) REGULATIONS 2017

Fishing Activities in the Spencer Gulf Prawn Fishery

TAKE NOTE that pursuant to regulation 10 of the *Fisheries Management (Prawn Fisheries) Regulations 2017*, the notice dated 26 March 2019 on page 986 of the South Australian Government Gazette on 4 April 2019 prohibiting fishing activities in the Spencer Gulf Prawn Fishery, is hereby varied such that it will not be unlawful for a person fishing pursuant to a Spencer Gulf Prawn Fishery licence to use prawn trawl nets in the areas specified in Schedule 1, during the period specified in Schedule 2, and under the conditions specified in Schedule 3.

SCHEDULE 1

The waters of the Spencer Gulf Prawn Fishery:

a) Except the Northern Closure area, which is defined as the area north of the following index points:

1.	33	0	31.70	S	137	0	16.00	Е
2.	33	0	31.70	S	137	0	29.50	Е
3.	33	0	27.00	S	137	0	29.50	Е
4.	33	0	27.00	S	137	0	32.40	Е
5.	33	0	31.00	S	137	0	35.80	Е
6.	33	0	40.00	S	137	0	32.50	Е
7.	33	0	47.70	S	137	0	41.80	Е

b) Except the Wallaroo Closure area, which is defined as the waters contained within the following index points:

1	33	0	47.50	S	137	0	26.50	Е
2.	33	0	50.50	š	137	0	31.70	Ē
3.	33	0	52.50	ŝ	137	0	30.00	Ē
4.	33	0	49.50	S	137	0	24.70	Е
	Then	back	to point	1				

c) Except the Southern Closure area, which is defined as the waters contained within the following index points:

1.	33	0	41.00	S	137	0	06.00	Е
2.	33	0	51.80	S	137	0	14.90	Е
3.	33	0	56.40	S	137	0	17.00	Е
4.	34	0	14.00	S	136	0	57.00	Е
5.	34	0	23.00	S	136	0	57.00	E
6.	34	0	36.00	S	136	0	44.00	Е
7.	34	0	36.00	S	136	0	34.00	E
8.	34	0	19.00	S	136	0	38.50	Е
9.	34	0	17.00	S	136	0	42.00	Е
10.	34	0	08.20	S	136	0	46.40	E
11.	33	0	55.00	S	136	0	34.00	Е
Exce	pt the I	llusi	on closur	e area	a, which is	defi	ned as the	e wat

d) Except the Illusion closure area, which is defined as the waters contained within the following closure index points:

1.	33	0	28.8	S	137	0	32.2	Е
2.	33	0	28.3	S	137	0	33.2	Е
3.	33	0	28.85	S	137	0	33.5	Ε
4.	33	0	29.4	S	137	0	32.5	Ε
	Then	back	to point	1				

e) Except the Jurassic Park closure area, which is defined as the waters contained within the following closure index points:

1.	33	0	54.90	S	137	0	17.60	Е
2.	33	0	54.40	S	137	0	19.40	Е
3.	33	0	54.70	S	137	0	19.60	Е
4.	33	0	55.20	S	137	0	17.80	Е
	These	h a a 1.	to maint	1				

Then back to point 1

f) Except the Wardang Closure area, which is defined as the waters contained within the following index points:

1.	34	0	10.00	S	137	0	28.00	Е
2.	34	0	21.00	S	137	0	12.00	Е
3.	34	0	45.00	S	137	0	15.00	Е
4.	34	0	48.53	S	137	0	09.45	Е
5.	34	0	48.53	S	137	0	06.00	Е
6.	34	0	50.75	S	137	0	06.00	Е
7.	34	0	54.00	S	137	0	01.00	Е
-		~				C *		

g) Except the Corny closure area, which is defined as the waters within and bounded by the following closure index points:

1.	34	0	27.00	S	136	0	53.00	Е
2.	34	0	27.00	S	137	0	02.00	E
3.	34	0	35.00	S	136	0	56.00	Е
4.	34	0	48.60	S	136	0	52.00	Е
5.	34	0	54.00	S	136	0	52.00	E
6.	34	0	54.00	S	136	0	48.50	Е
7.	34	0	49.50	S	136	0	48.50	Е
8.	34	0	49.50	S	136	0	40.50	E
9.	34	0	39.50	S	136	0	40.50	Е
	Then	back	to point	1				

SCHEDULE 2

Commencing at sunset on 5 December 2019 and ending at sunrise on 7 December 2019.

SCHEDULE 3

- 1. The coordinates in Schedule 1 are defined as degrees decimal minutes and are based on the World Geodetic System 1984 (WGS 84).
- 2. No fishing activity may be undertaken between the prescribed times of sunrise and sunset for Adelaide (as published in the South Australian Government Gazette pursuant to the requirements of the Proof of Sunrise and Sunset Act 1923) during the period specified in Schedule 2.
- 3. Based on the best information available from the fleet, fishing must cease in an area in the Mid/North Gulf if the average prawn bucket count exceeds 260 prawns per 7kg; or in an area in the Southern Gulf if the average prawn bucket count exceeds 260 prawns/7kg.
- 4. No fishing activity may occur without the authorisation of Coordinator at Sea, Paul Watson, or other nominated Coordinator at Sea appointed by the Spencer Gulf and West Coast Prawn Fishermen's Association.
- 5. The authorisation of the Coordinator at Sea must be in writing, signed and record the day, date and permitted fishing area within the waters of Schedule 1 in the form of a notice sent to the fishing fleet or vary an earlier authorisation issued by the Coordinator at Sea.
- 6. The Coordinator at Sea must cause a copy of any authorisation for fishing activity or variation of same, made under this notice to be emailed to the Prawn Fisheries Manager immediately after it is made.
- 7. The Spencer Gulf and West Coast Prawn Fishermen's Association must keep records of all authorisations issued pursuant to this notice.

Dated: 5 December 2019

STEVE SHANKS Prawn Fisheries Manager Delegate of the Minister for Primary Industries and Regional Development

GAMING MACHINES ACT 1992

GR NOTICE NO. 12 OF 2019

Gaming Machines—Club Safe and Gaming Care—Recognition Notice December 2019

The Liquor and Gambling Commissioner publishes this notice under section 10B of the Gaming Machines Act 1992:

1 Citation, commencement, authorising provisions

- (1) This notice may be cited as the Gaming Machines—Club Safe and Gaming Care—Recognition Notice December 2019.
- (2) This notice comes into operation on 1 January 2020.
- (3) This notice is authorised by section 10B(1)(a) of the Gaming Machines Act 1992.

2 Recognised industry body—Club Safe

- (1) Club Safe Limited, ACN 120 845 365, is recognised as an industry body with which a licensee may enter into a responsible gambling agreement.
- (2) The recognition granted by this clause continues in force until midnight on 31 December 2020.

3 Recognised industry body—Gaming Care

- (1) Hotels Responsible Gambling Early Intervention Agency Limited (also known as Gaming Care), ACN 117 158 282, is recognised as an industry body with which a licensee may enter into a responsible gambling agreement.
- (2) The recognition granted by this clause continues in force until midnight on 31 December 2020.

Dated: 12 December 2018

MARTHA SAVVA Delegate of the Liquor and Gambling Commissioner

HOUSING IMPROVEMENT ACT 2016

Rent Control

The Minister for Human Services Delegate in the exercise of the powers conferred by the *Housing Improvement Act 2016*, does hereby fix the maximum rental per week which shall be payable subject to Section 55 of the *Residential Tenancies Act 1995*, in respect of each house described in the following table. The amount shown in the said table shall come into force on the date of this publication in the Gazette.

Address of Premises	Allotment Section	<u>Certificate of Title</u> Volume/Folio	Maximum Rental per week payable
98 Horsnells Gully Road, Horsnell Gully SA 5141	QP 8 & 9 Filed Plan 130671, Hundred of Adelaide	CT3419/165, CT5258/250	\$140.00
21 Horsnells Gully Road, Horsnell Gully SA 5141	Allotment 26 Filed Plan 130080, Hundred of Adelaide	CT4059/418, CT5761/579	\$110.00
Dated: 12 December 2019		Acting Housing Reg Housing Safe	CRAIG THOMPSON ulator and Registrar ty Authority, SAHA

Delegate of Minister for Human Services

HOUSING IMPROVEMENT ACT 2016

Rent Control Revocations

Whereas the Minister for Human Services Delegate is satisfied that each of the houses described hereunder has ceased to be unsafe or unsuitable for human habitation for the purposes of the *Housing Improvement Act 2016*, notice is hereby given that, in exercise of the powers conferred by the said Act, the Minister for Human Services Delegate does hereby revoke the said Rent Control in respect of each property.

Address of Premises	Allotment Section	<u>Certificate of Title</u> Volume/Folio
33 Provost Street, North Adelaide SA 5006	Allotment 618 Filed Plan 183890, Hundred of Yatala	CT2605/110, CT5845/135
18 Maesbury Street, Kensington SA 5068	Allotment 65 Filed Plan 139245, Hundred of Adelaide	CT5732/524
2 Union Street, Stepney SA 5069	Allotment 13 Deposited Plan 636, Hundred of Adelaide	CT5513/870
787 North East Road, Valley View SA 5093	Allotment 7 Deposited Plan 7448, Hundred of Yatala	CT 5495/868
20 Maesbury Street, Kensington SA 5068	Allotment 10 Filed Plan 29268, Hundred of Adelaide	CT5089/110

Dated: 12 December 2019

CRAIG THOMPSON Acting Housing Regulator and Registrar Housing Safety Authority, SAHA Delegate of Minister for Human Services

LAND ACQUISITION ACT 1969 SECTION 16

Form 5—Notice of Acquisition

1. Notice of acquisition

The SOUTH AUSTRALIAN WATER CORPORATION (the Authority) of GPO Box 1751, Adelaide SA 5000, acquires the following interests in the following land:

- *First:* an estate in fee simple in those pieces of land marked Reserve being portion of Allotment 1123 in Deposited Plan 10435 as comprised in Certificate of Title Volume 5737 Folio 635 and portion of Allotment 1127 in Deposited Plan 10604 as comprised in Certificate of Title Volume 5553 Folio 976 and being the whole of the land identified as Allotment 202 in approved Deposited Plan 121408 lodged in the Lands Titles Office subject to:
 - service easement for electricity supply purposes marked D/(T/F) to Distribution Lessor Corporation (subject to Lease 8890000) (223LG RPA)
 - service easement for sewerage purposes marked F to South Australian Water Corporation (223LG RPA)
- Secondly: A service easement for sewerage purposes to the South Australian Water Corporation over that portion of Allotment 203 (Reserve) marked 'H' on the said approved Deposited Plan 121408 lodged in the Lands Titles Office being portion of the land in Certificate of Title Volume 5737 Folio 635.

This notice is given under section 16 of the Land Acquisition Act 1969.

2. Compensation

A person who has or had an interest in the land that is divested or diminished by the acquisition or the enjoyment of which is adversely affected by the acquisition who does not receive an offer of compensation from the Authority may apply to the authority for compensation.

3. Inquiries

Inquiries should be directed to:

Blake Wegener SA Water Corporation 250 Victoria Square Adelaide, SA 5000 Telephone: (08) 7424 2954

Dated: 12 December 2019 SIGNED for and on behalf of the AUTHORITY

ANNE WESTLEY General Manager Governance Planning & Regulations BELINDA ANDERSON Property Operation Manager

SAW Ref 16/00127

LAND AGENTS ACT 1994

Exemption

TAKE notice that I, Dini Soulio, Commissioner for Consumer Affairs, as delegate for the Attorney-General, pursuant to section 51 of the Land Agents Act 1994, hereby exempt Renee Lee Cannon from compliance with section 8BA(c)(ii)(B) of the Land Agents Act 1994, with respect to offences for which she was convicted on 28 January 2011.

Dated: 29 November 2019

DINI SOULIO Commissioner for Consumer Affairs Delegate for the Attorney-General

MENTAL HEALTH ACT 2009

Authorised Medical Practitioner

NOTICE is hereby given in accordance with Section 93(1) of the *Mental Health Act 2009*, that the Chief Psychiatrist has determined the following person as an Authorised Medical Practitioner:

Savannah Hoopmann

A determination will be automatically revoked upon the person being registered as a specialist psychiatrist with the Australian Health Practitioner Regulation Agency and as a fellow of the Royal Australian and New Zealand College of Psychiatrists. Dated: 12 December 2019

DR J. BRAYLEY Chief Psychiatrist

MENTAL HEALTH ACT 2009

Authorised Mental Health Professionals

NOTICE is hereby given in accordance with Section 94(1) of the *Mental Health Act 2009*, that the Chief Psychiatrist has determined the following persons an Authorised Mental Health Professionals commencing from date of Gazettal:

Samuel Adejo Suzanne Baker Amy Colman Tim Crowley Leigh Peterson

A person's determination as an Authorised Mental Health Professional expires three years after the commencement date. Dated: 12 December 2019

> DR J BRAYLEY Chief Psychiatrist

MENTAL HEALTH ACT 2009

Variation of the Determination of The Adelaide Clinic as an Approved Treatment Centre, Made by the Chief Psychiatrist Pursuant to Section 96 of the Mental Health Act 2009

NOTICE is hereby given of the variation of the previous determination, published in the Government Gazette on 30 May 2017, of the Adelaide Clinic, 33 Park Terrace, Gilberton, SA 5081 as an Approved Treatment Centre.

The new Rose Ward at The Adelaide Clinic at 33 Park Terrace, Gilberton, SA 5081, will be included in the facility's determination as an Approved Treatment Centre.

This variation commences 18 December 2019.

Dated: 12 December 2019

DR JOHN BRAYLEY Chief Psychiatrist

MINING ACT 1971

Determination for a PEPR for Metallic and Industrial Minerals

NOTICE is hereby given in accordance with Regulation 65 (7) of the *Mining Regulations 2011* determining the minimum information required to be provided in a program for environment protection and rehabilitation (PEPR) for a mineral lease (ML) and any associated miscellaneous purposes licence (MPL) for metallic and industrial minerals (excluding coal and uranium).

1. REQUIREMENT FOR DECLARATION OF ACCURACY

The PEPR must include a signed statement by the tenement holder (or their agent) in accordance with Regulation 65 (8) that the content of the PEPR has been reviewed and is accurate.

Provide a summary of the steps undertaken to review the PEPR and ensure its accuracy.

2. DESCRIPTION OF THE ENVIRONMENT

Identify any changes to the environment, or updates to information about the environment, since the previous description of the environment was provided (be it as a mining proposal, management plan or current approved PEPR).

Where changes to the environment are identified, provide an updated description of the environment to describe the changes. Include any new baseline environmental data relevant to the control strategies or criteria set out in Section 5.

Provide a description of any applicable exempt land under Section 9 of the Mining Act 1971 and the status of waivers of exemption required.

Note: Where the current approved PEPR does not include a set of environmental outcomes, the additional information described in Section 10 must also be included.

3. DESCRIPTION OF THE MINING OPERATIONS

Each of the elements listed in Sections 3.1-3.10 must be described only to the extent that they apply to the mining operation. If the element (or part of the element) is not applicable to the mining operation, a statement to that effect must be made and the element (or part of the element) description may be omitted.

3.1 General Description and Maps/Plans of Operations

Provide:

3.2.1

3.2.3

a summary description of all elements of the operation, including mining, processing and waste management (include maps/plans).

3.2 Reserves, Products and Market

Ore Reserves and Mineral Resources

Provide:

- a statement of the current ore reserve and mineral resource estimates in the tenement area and a brief description of the basis of this estimate; include Australasian Joint Ore Reserves Committee (JORC) compliant reserve and resource estimates (and categories) if available; and
- a statement of what reserve and/or resource forms the basis for the mining operation; or
- an estimate of the resource to be mined, the basis of this estimate, and demonstrate that the resource can be economically mined at current commodity prices; and
- steps that have been taken to ensure mining operations will not sterilise/prevent future extraction of mineral resources.
- 3.2.2 Production Rate and Products

Provide:

- a statement of the relevant commodities listed in Section 3.2.3 below that are to be extracted, processed and sold, and the expected market or end use;
- a statement of any other commodities present in the tenement area that are not to be recovered for sale, and the reasons for this decision;
- a quantitative estimate of production of mine gate product(s) for the life of mine, and a schedule of the annual production of mine gate product(s); and
- a statement if any extractive minerals (as defined by Section 6 of the *Mining Act 1971*) will leave the lease.
- Commodities List

Refined Metals

Cobalt; Copper; Gold; Iron; Lead; Silver; Steel/pig iron; Thorium; Zinc

Mineral ores and concentrates

Iron ore—hematite direct shipping ore (DSO); Iron ore—magnetite DSO; Iron ore—magnetite concentrate; Heavy mineral concentrate; Rare earth elements; Contained copper in ore, concentrate or cement; Contained gold in ore or concentrate; Contained silver in ore or concentrate; Contained lead in ore or concentrate; Contained zinc in ore or concentrate

Gems and Semi Precious Stones

Amethyst; Calcite; Chrysoprase; Diamond; Jade; Opal; Quartz; Sapphire; Scholzite; Talc; Staurolite; Topaz

Industrial Minerals

Alunite; Andalusite; Anatase; Barite; Calcrete (agricultural purposes); Celestite; Cement shale; Diamond; Dolomite (use either industrial or agricultural); Diatomite; Feldspar; Garnet; Graphite; Gypsum (use either plaster, cement or agricultural); Ilmenite; Kaolin; Kyanite; Leucoxene; Lime sand (calcareous dune sands; use either chemical, agricultural or flux); Limestone (use either chemical, agricultural, cement, flux or whiting); Magnesite; Marble (use either chemical, agricultural, cement, sagricultural, cement or flux); Mica; Micaceous hematite; Monazite; Palygorskite; Peat; Phosphate; Potash; Rutile; Salt; Shell grit (use either industrial or agricultural); Silica (rocks containing mainly silica-quartzite, flint, vein quartz etc.); Silica sand (use either filter, foundry or glass); Sillimanite; Talc (use either pharmaceutical or filler); Vermiculite; Wollastonite; Xenotime; Zircon

3.3 Exploration Activities

Provide information that details all exploration activities to be undertaken within the tenement area as a part of the mining operation, including:

- purpose of the activities (i.e. resource drill-out or resource extension);
- types of drilling;
- geophysical techniques likely to be used;
- earthworks required to conduct exploration activities;
- equipment required to conduct exploration activities; and
- rehabilitation methods for exploration works (including that not yet rehabilitated from previous tenure).

Any clearance of native vegetation due to exploration activities that had not been rehabilitated at the grant of the mining lease or licence must be included within the significant environmental benefit calculations detailed within the native vegetation management plan.

3.4 Mining Activities

3.4.1 Type or Types of Mining Operation to be Carried Out

Provide a clear statement on the type or types of mining operation to be carried out, such as:

- the mining method(s) to be adopted.
- 3.4.2 Open Pit

Describe, for the life of mine from inception to cessation, all open pit workings, including (but not limited to):

- overall pit wall angles, bench height, berm width;
- dimensions and depth of pit;
- access ramps; and
- maps, plans and cross-sections.

3.4.3 Underground Workings

Describe underground workings, including (but not limited to):

- stoping methods;
- potential surface disturbance resulting from underground mining;
- declines, shafts, tunnels, bore holes, ventilation intakes and exhausts; and
- maps, plans and cross-sections. Where underground fill is used, describe:
- type of fill to be used;
- the volume percentage of underground void to be filled;
- sequence of filling;
- source and proportion of fill; and
- maps, plans and cross-sections showing the fill.

3.4.4 Material Movements

Provide:

- expected life of mine (including scope for extension);
- annual mine production rates and mine production schedule of ore and waste rock over the life of mine; and
- life of mine and annual strip ratios.

3.4.5 Stockpiles

Describe:

- location, size, shape and height of ore, product, subsoil and topsoil stockpiles;
- method of placement;
- method of stabilisation and erosion control of all stockpiles; and
- water movement through stockpiles.
- The location, maximum height and extent of all stockpiles must be shown on a map.
- 3.4.6 Use of Explosives

If explosives are used, describe:

- type of explosives used on the site;
- timing and frequency of blasting;
- size of blasts; and
- storage of explosives (amount, type, detailed location and method of storage).
- 3.4.7 Type of Mining Equipment

Provide a description of the equipment (fixed and mobile) to be used in the mining operation in terms of:

- type, size and capacity of machines;
- approximate number of units;
- noise outputs;
- exhaust outputs; and
- fire ignition sources.
- 3.4.8 Mine Dewatering

Provide:

- estimated inflows of groundwater and stormwater and water from any other mining activities into mine workings;
- details of mine dewatering infrastructure, and mine water management and disposal;
 - contingency measures for greater than planned water inflows into mine workings; and
- a mine water balance of water inflows and water outflows during operations and at mine completion (if not included in the water balance in Section 3.5.4).

3.4.9 Sequence of Mining and Rehabilitation Operations

Provide the following information on the sequence of operations in both text and map form:

- description of the sequence of mining stages;
- sequencing of progressive and final rehabilitation, including demonstration that progressive rehabilitation has been integrated with the mining plan;
- an estimation of the quantities of sulfide minerals that have the potential to generate acid or mobilise metals, or other hazardous minerals to be mined at each mining stage; and
- any mineral resource that may be sterilised from future mining by the planned mining operations.
- 3.4.9.1 Rehabilitation Strategies and Timing

Describe all activities, strategies and designs relating to mine closure for rehabilitation of open pit and/or underground workings, stockpiles, explosives storage, mining equipment and mine dewatering infrastructure. Include timing of these activities and all opportunities for progressive rehabilitation. Include (but not limited to) the maximum area of land disturbed by mining operations at any time, battering of mining faces and other earthworks, mine void backfilling, abandonment bunds, sealing of portals and ventilation shafts, soil management, revegetation and expected water infill rates. 3.4.10 Modes and Hours of Operation

State if the operation will be worked on a continuous (24 hour, 7 days a week), regular periodical or campaign basis.

If the operation is to be worked on a regular periodical basis, specify:

- period(s) (daily, weekly and public holidays) to be worked; and start and finish hours the site is to be worked per period. If the operation is to be worked on a campaign basis, specify:
 - minimum hours the site is to be worked per year;
- the minimum time of each campaign;
- the maximum and minimum time between campaigns;
- define the beginning and end of each campaign;
- hours of mining operations during campaign; days of mining operations during campaign;
- determining factors for initiating and ceasing a campaign;
- maximum and minimum tonnage of each campaign; and maximum and minimum tonnage of production per year.
- 3.4.11 Care and Maintenance

Detail all activities and strategies required for care and maintenance of the mine, should the mine suspend production, but not progress immediately to closure.

3.5 **Crushing, Grinding, Processing and Product Transport**

Crushing and Grinding Plant 3.5.1

Provide a description of the crushing / grinding plant including:

- area, size, type of construction and location;
- throughput rate;
- a description of ore preparation for processing;
- grind size of the ore;
- noise sources:
- dust sources and composition;
- fire ignition sources; and
- maps and plans.
- 3.5.2 Processing Plant

Provide a description of the processing plant including:

- the methods and details of processing and value adding;
- number, location, area, size, type of construction (including lining and drainage systems, as appropriate) of processing plant;
- any ancillary plant and infrastructure to be used for processing the minerals on site; examples of associated structures are concrete batching plants, wheel wash facilities, silos, fuel tanks, water tanks, chemical storage/use, reverse osmosis plants and bore fields;
- if chemicals are to be used in the beneficiation or processing of ore, describe the nature and quantities of the chemicals to be used, their reactions with ore and their ultimate fate;
- noise sources:
- dust sources and composition; fire ignition sources;
- other potential air emissions (including odour) and their composition; and
- maps and plans.
- 3.5.3 Heap Leach

Provide a description of the Heap Leach Pad and process including:

- type, size and location of the Heap Leach Pad;
- construction and operating specifications for the Heap Leach Pad and process, including solution containment measures
- geochemical and geotechnical assessment of the material placed on the Heap Leach Pad before and after leaching;
- method and rate of ore deposition and removal;
- chemical characteristics of the leach solution, pregnant liquor and raffinate solutions;
- solution application rates, and method of application;
- removal (where proposed) of the Heap Leach Pad at cessation of production and the method/location of disposal of leached material;
- method of stabilisation and erosion control of Heap Leach Pad;
- an assessment of the long term chemical and physical stability of the Heap Leach Pad post mine completion;
- the source, pathway and ultimate fate of any potential mobile contaminants; and
- maps and plans.

3.5.4 Process Water Management

If processing water is to be used, provide a water balance including:

- approximate water volumes required;
- a summary of the inputs and outputs (with consideration of any purge requirements);
- determination of net surplus or deficit; and
- process flowsheet showing all streams including stormwater management and mine dewatering where these are connected to the processing circuit.

Provide a description of all process water ponds, including:

- size, capacity, layout and location of ponds;
- design and construction methods;
- chemical composition of the solution to be stored in each pond; and
- minimum freeboard to be maintained.

3.5.5 Type of Mobile Equipment

For mobile equipment to be used in crushing / grinding, processing ore and in transporting the mine product to the point of sale, describe:

- type, size and capacity of machines;
- approximate number of units;
- noise outputs;
- exhaust outputs; and
- fire ignition sources.

3.5.6 Conveyors and Pipelines

Provide a description of any conveyors or pipelines to be used for transporting material to or from the mine, processing facilities and the point of sale including:

- length, size (volumes to be transported), design and type of construction and location;
- the material being transported;
- leak detection strategies for pipelines;
- noise sources:
- dust sources and composition;
- fire ignition sources; and
- maps, plans and cross-sections.

3.5.7 Hours of Operation

Describe the hours of operation of crushing / grinding, processing and transport activities.

3.5.8 Care and Maintenance

> Detail all activities and strategies required for care and maintenance of processing facilities, and material transport systems, should the mine suspend production, but not progress immediately to closure.

3.5.9 Rehabilitation Strategies and Timing

> Detail all activities, strategies and designs relating to mine closure for removal, disposal, and rehabilitation of processing facilities, and material transport systems, including timing of these activities.

For rehabilitation strategies and timing related to Heap Leach, provide:

- a Heap Leach detoxification strategy;
- identification of the volumes of process solution and flush water to be disposed of at closure; and
- a methodology for the disposal of residual process solution and flush water at closure.

3.6 Wastes

3.6.1 Waste Rock and Tailings Storage Facilities

For waste rock and tailings storage facilities (TSF) provide:

- the estimated tonnes and volumes of all waste rock and tailings to be stored;
- the reserve and any resource or potential resource that the estimated tonnes and volumes of waste rock and tailings is based on:
- the type, location, size, shape, height and method of construction of permanent and temporary waste storage facilities;
- a geochemical and geotechnical assessment of the waste rock and tailings based on the geochemical and geotechnical properties determined from the analysis of representative sampling of all waste rock types and tailings to be disposed;
- an assessment on the weathering and erosive potential of waste rock to be disposed;
- specifications, drawings and plans for the design, construction, operation and completion of all facilities; the method and rate of waste rock/tailings disposal;
- where relevant, a description of the placement and encapsulation of waste material deemed to be hazardous, including potentially acid forming material (PAF); the method of stabilisation and erosion control of waste storage facilities, both during operations and post
- completion;
- surface water runoff control on disturbed and rehabilitated areas;
- a geotechnical stability assessment and a factor of safety analysis;
- an assessment of seepage of liquids through the waste rock and tailings storage facilities;
- strategies for the containment of any seepage that has the potential to impact the environment; an assessment of the post completion chemical and physical stability of the structure following rehabilitation, including the expected extent of erosion;
- an assessment of the source, pathway and ultimate fate of any potential mobile contaminants; and
- a description of the governance arrangements for the design, construction, operation and closure including when it is proposed to use third party verification.

Include a water balance for the TSF (if not included in the water balance in Section 3.5.4).

3.6.2 Other Processing Wastes

Provide:

- the volumes and composition of all solid and liquid wastes produced;
- estimated volumes of waste processing water, reverse osmosis reject water, water content of solid wastes, and method of disposal or recycling;
- waste water composition;
- disposal and management of any hazardous material or contaminants within waste including radioactive, toxic, corrosive or flammable materials; and
- the source, pathway and ultimate fate of any potential mobile contaminants. .

363 Industrial and Commercial Wastes

List any industrial and commercial wastes generated including, but not limited to:

- putrescible waste, including sewage;
- oils and other hydrocarbons; and
- tvres.

For each waste type, describe the method of disposal including:

- offsite disposal;
- on site waste disposal (including size, location and construction details);
- recycling (either on or offsite);
- the type, area and layout of sewage systems to be installed at the site; and
- describe what, if any approvals are required for the disposal of waste.

For each type of waste, describe any potential contaminants that may be generated from onsite storage, and the ultimate fate of those contaminants.

3.6.4 Care and Maintenance

> Detail all activities and strategies required for care and maintenance of waste rock and tailings and any other waste left on site, should the mine suspend production, but not progress immediately to closure.

3.6.5 Rehabilitation Strategies and Timing

> Detail all activities, strategies and designs relating to mine closure, including timing of these activities and all opportunities for progressive rehabilitation of waste rock and tailings and any other waste to be left on site.

3.7 Supporting Surface Infrastructure

3.7.1 Access

- Describe:
 - access route to the mining operations;
 - indicate if any new roads are to be constructed, or if existing roads or intersections (public and private) are to be upgraded;
 - transport system(s) used to and from the mining operations and the estimated number of vehicle movements per day; and
 - airport/airstrips to be constructed.
- 3.7.2 Accommodation and Offices

Describe:

- number, area, size, type of construction and location of accommodation buildings, caravans or camp, and associated structures to be used on site; and
- state if temporary or permanent.

Public Services and Utilities Used by the Operation

Describe:

373

- sources of external services that are supplied to the mining operations;
- routes for connection if any new connections to public infrastructure are required; and any existing surface infrastructure that has been and/or the extent it may be affected by the mining operations.

3.7.4 Visual Screening

Describe the type of screening, including existing or planned vegetation (i.e. species and density of plantings).

3.7.5 Fuel and Chemical Storage

For all fuels and chemicals stored on site, detail:

- types of bulk chemicals and the volumes of each; and
- details on storage, bunding and containment for all chemical and fuel storage vessels. ٠
- 3.7.6 Site Security

Describe infrastructure and measures that will be adopted to prevent unauthorised access by the public, including fencing, signage etc.

3.7.7 Stormwater, Silt Control and Drainage

Describe:

- location and design of silt management structures;
- runoff control on disturbed and rehabilitated areas;
- storage, diversion and disposal of clean water (discharge water must comply with the applicable Environment Protection Authority South Australia water quality policy); and
- a whole of site stormwater balance, if not included in the water balance in Section 3.5.4. Provide a plan showing the surface water movement for the whole mine site.
- 3.7.8 Care and Maintenance

Detail all activities and strategies required for care and maintenance of supporting surface infrastructure, should the mine suspend production, but not progress immediately to closure.

3.7.9 Rehabilitation Strategies and Timing

> Detail all activities, strategies and designs relating to mine closure for rehabilitation of supporting surface infrastructure. Provide details for timing of closure activities, including all opportunities for progressive rehabilitation.

3.8 Vegetation Clearance

3.8.1 Description of Vegetation Clearance

> If clearing of native vegetation is to be undertaken, a plan and description of the vegetation present in the tenement area must be provided, showing:

- the extent of any vegetation clearance; and
- the likelihood of the presence of threatened flora.

3.9 Mine Completion

3.9.1 Description of Mine Site at Completion Provide a description of the mine site as it will be at completion after all rehabilitation and closure activities have been completed, including:

- final post completion land use;
- landforms;
- vegetation covers (including native vegetation that will not be disturbed due to mining operations);
 - natural contours of land not to be disturbed by mining operations;
- any mining infrastructure that will remain on site and will become the responsibility of the landowner;
- location, description and management of waste disposal areas;
- location of reshaped and rehabilitated areas showing surface contours and revegetation;
- mine voids (open pit and/or underground);
- location of stored and/or exposed PAF material and/or other hazardous materials;
- expected final water level and time to reach this level, and water quality of mine voids; location of surface water infrastructure including ponds and diversions; and
- representative plans and cross-sections that show:
 - pre-mining natural surface
 - emplacement areas, waste disposal areas and disturbed areas
 - final rehabilitated surface
 - where relevant, backfilled and remaining underground workings
 - predicted final groundwater levels interpreted geology including all rock types.

Provide a description of the mechanism for transferring responsibility for any potential residual liability (i.e. ongoing maintenance or monitoring) subsequent to surrender of the tenement.

3.9.2 Rehabilitation Liability Estimate

> Provide the maximum third party cost of rehabilitation at any time over the life of mine covered by the PEPR. The estimate must be based on reasonable third party costs of undertaking the rehabilitation strategies as outlined in Section 3 and include costs for project management, inflation, normal project variation, and contingency provision for risk associated with the strategies and uncertainty in the cost estimates.

3.10 **Resource Inputs**

3.10.1 Workforce

For the workforce for all mining operations (mining, processing, waste management and supporting surface infrastructure), describe:

- how operations on the site will be managed;
- number and workforce breakdown by job type; and
- source of employees.
- 3.10.2 Energy Sources

For the energy sources and usage provide:

- estimates of total annual energy usage (from all sources, including personnel transport and ore transport to point of sale); expected sources of energy;
- potential for efficiency gains;
- amount and percentage of zero emission energy to be utilised;
- equivalent annual CO2 generated; and any carbon offsets proposed.
- 3.10.3 Water Sources

Provided details on the source(s) of water to be used at the mine, expected usage and any discharge, including:

- expected annual water usage by source;
- indicate if any water usage by source will be more than 5% of the total annual water withdrawal for that source;
- percentage of water that will be recycled; and
- water discharge by quality and destination.

4. CONSULTATION

This section must summarise the results of any attempted consultation that has been undertaken on the mining operation.

The summary must list:

- a description of the process undertaken for identifying stakeholders with an interest in, or stakeholders likely to be directly affected by the mining operation;
- a description of the process undertaken for the delivery of information to, gathering of feedback from, and responding to those identified stakeholders;
 - the results of the consultation undertaken with those identified stakeholders, including:
 - the concerns / issues raised: and
 - the steps taken, or that are proposed to be taken to address those concerns.
- if any individual or group of similar impacted persons were not able to be consulted, what steps were taken to consult with them.

An ongoing engagement plan with the landowner must be provided (if the landowner is not the tenement holder). If required by the lease or licence, an ongoing community engagement plan must be provided that:

- identifies any community likely to be affected by mining operations authorised by the lease or licence;
- includes processes for:
 - identifying community attitudes and expectations;
 - providing information to the community;
 - receiving feedback from the community; and
 - analysing community feedback and considering community concerns or expectations in relation to mining operations authorised by the lease or licence.

 includes a process for registering, documenting and responding to complaints and other communications from members of the community in relation to mining operations authorised by the lease or licence.

5. ENVIRONMENTAL OUTCOMES, STRATEGIES, CRITERIA AND MONITORING

5.1 Environmental Outcomes

Set out environmental outcomes (including mine completion outcomes) as required by Section 70B (2) (b) (i) of the *Mining Act* 1971 and Regulation 65 (2) (b), or as required by the lease/licence, or determined as a result of a review of a PEPR in accordance with Regulation 114 (9).

For each environmental outcome, the information described in Sections 5.2, 5.3, 5.4 and 5.5 must be provided.

5.2 Control and Management Strategies

5.2.1 Control and Management Strategies

Set out the control and management strategies adopted to demonstrate that the environmental outcomes can be and will continue to be achieved.

Demonstrate that the control and management strategies are commensurate with the impacts, achieve compliance with other applicable statutory requirements and promote progressive rehabilitation.

5.2.2 Uncertainty Assessment

Describe any significant degree of uncertainty pertaining to the likely effectiveness of control and management strategies, including (but not limited to) lack of site specific information, limitations on modelling and quality of data. Describe any assumptions connected with the identified uncertainty.

So far as is relevant, identify the sensitivity to change of any assumption that has been made and assess the likelihood of an outcome not being achieved if an assumption is later found to be incorrect.

Provide a description and list of current and future works (for example (but not limited to) trials, test work, studies, modelling, validations) that are to be undertaken to address the identified uncertainty or assumption.

Provide a schedule of the timing that the future works will be undertaken and completed.

Based on the schedule of future works, state the timing for review of the PEPR in accordance with Section 70C (1) of the *Mining Act 1971*.

5.3 Measurement Criteria

Set out measurement criteria for each environmental outcome (including mine completion outcomes) and for each measurement criteria include all details listed in Regulation 65 (2) (d).

Measurement criteria must be developed separately for construction, operation and mine completion, as appropriate.

Where appropriate, recognised industry standards, codes of practice or legislative provisions from other Acts can be used as criteria.

All point-related measurement criteria, such as water bores, sampling points and photo points (including direction) must be included on a map.

When control or baseline data is used, this must be included in the PEPR.

Where groundwater modelling is to be relied upon to demonstrate achievement of groundwater completion outcomes, a process must be provided for validation of predictive modelling, including a description of the model and assumptions used.

Where native vegetation clearance is planned, criteria must demonstrate the successful implementation of the native vegetation management plan.

5.4 Leading Indicator Criteria

If required by the lease/licence and/or where there is a high level of reliance on control strategies to achieve an environmental outcome, set out leading indicator criteria as required by Regulation 65 (2) (e) that will be used to give an early warning that a control strategy may fail or be failing.

5.5 Operator Compliance Monitoring Plan

Provide a monitoring program which directly addresses the measurement criteria and leading indicator criteria in Sections 5.3 and 5.4 (as per Regulation 65 (2) (d) and 65 (2) (e)) and include:

- responsibility (who will measure);
- record keeping; and
- frequency of reporting to management and any external parties.

5.6 New Environmental Impacts

Where there has been a change in the description of the environment or a change in the description of operations from those detailed in the mining proposal, management plan or currently approved PEPR, the tenement holder must undertake an assessment of the environmental impacts for the site to determine if the current environmental outcomes (as included in the lease/licence and/or the currently approved PEPR) are appropriate and if new or modified environmental outcomes are required.

If new or modified environmental outcomes are required, additional information (as appropriate for the new environmental impact(s)) must be provided as specified in Section 11 and Section 5.5 of this Determination.

6. OPERATOR CAPABILITY

Sufficient information must be provided on each of the factors listed under Regulation 89 (1) (a–j) to demonstrate these have been implemented to an appropriate standard to provide confidence that the operator has appropriate experience, processes and procedures in place to be able to operate the tenement(s) to achieve compliance with the regulatory requirements and relevant environmental outcomes under the Act.

7. LEASE/LICENCE

Where the lease or licence includes specific conditions or requirements that are not environmental outcomes, a section must be included that demonstrates where these have been addressed in the PEPR (if relevant) or demonstrates how otherwise they have or will be complied with.

8. FORMAT OF THE PEPR

Unless otherwise specified by the Director of Mines or (delegate):

- an electronic version of the PEPR must be submitted online through the DEM website;
- each page, plan or other separate sheet must include the tenement number(s), date of the PEPR preparation and sequential page numbering;
- the electronic version must be submitted in one single Acrobat PDF file;
- the submitted PEPR must be accompanied by the relevant fee payable in accordance with legislation; Microsoft WORD compatible files must be submitted if requested by the Director of Mines (or delegate), or other authorised officer; and
- the PEPR must be submitted by email or hard copy if requested by the Director of Mines (or delegate) or other authorised officer.

If the PEPR being submitted is a review of an approved PEPR, provide a description or summary of all content changes made to the submitted PEPR.

The PEPR must be submitted by the holder(s) of the related mining tenements, or by a person acting on behalf of the tenement holder when accompanied by either a signed statement from the tenement holder endorsing the content, or a signed agency agreement that authorises the agent to provide a PEPR on behalf of the tenement holder.

PEPRs must be submitted online through the Department for Energy and Mining Website. PEPRs may be submitted via email, post or courier and should be marked 'Attention: Mining Assessments' only if authorised by the Director of Mines (or delegate), or other authorised officer.

9. MAPS AND PLANS

Unless otherwise specified by the Director of Mines or delegate, the elements described in Sections 9.1-9.4 must be included where applicable to the mining operation.

9.1 General Requirements for Maps, Plans and Cross-Sections

All maps and plans must conform to the following standards:

- Australian Height Datum (AHD);
- State and show the relevant datum;
- metric units:
- title, north arrow, scale bar, text and legend;
- date prepared and author;
- be of appropriate resolution and scale for represented information; and
- be legible in both the hardcopy and electronic versions of the submission. All cross-sections must conform to the following standards:
- Australian Height Datum (AHD);
- State and show the relevant datum;
- metric units:
- title, scale bar, text and legend; date prepared and author;
- be of appropriate resolution and scale for represented information; and be legible in both the hardcopy and electronic versions of the submission.

9.2 Location Plan(s)

Provide location plan(s) of the existing environment showing:

- tenement boundaries;
- cadastral information;
- location of existing roads, rails, fences, transmission lines, buildings and pipelines;
- land titles and ownership;
- existing surface contours;
- existing vegetation;
- location of watercourses, including ephemeral and permanent rivers, creeks, swamps, streams and any man-made water management structures:
- location and extent of all previously disturbed areas, including those associated with previous mining; and location and extent of any adjacent conservation reserves, Aboriginal and/or European heritage sites (in so far as may be permitted by the relevant legislation) or any other significant areas.

9.3 Mining Operations Plan(s)

Provide plan(s) of mining operations showing:

- tenement boundaries:
- existing or modified surface contours;
- geology within the tenement area, including but not limited to; location, dimensions and orientation (dip and strike), and extent of the mineral resource and ore reserve;
- location of all extraction areas;
- location of existing ephemeral and permanent rivers, watercourses, creeks, dams and water management structures;
- location and extent of all areas to be disturbed from mining (including waste rock and soil/subsoil stockpiles, silt/slime dams, mine infrastructure, processing plant, waste disposal facilities and pits);
- location and extent of all areas to be progressively rehabilitated during mining;
- sequence of mining and rehabilitation in appropriate time intervals, or per stages (depicting progressive rehabilitation); and
- final open pit and/or underground workings.

9.4 Vertical Sections/Cross-Sections

Provide a series of representative cross-sections at appropriate time intervals or stages that adequately represent:

- pre-mining natural surface;
- the staged profile indicating the location and shape of the active mining area, emplacement areas and rehabilitated areas;
- the final rehabilitated surface;
- final open pit and/or underground workings; and Show where the cross-sections are oriented to the mine plan.

In accordance with Regulation 114 (9), where the current approved PEPR does not include a set of environmental outcomes, the additional information described in Sections 10 and 11 must also be included.

10. DESCRIPTION OF THE ENVIRONMENT

Each of the elements of the environment listed in Sections 10.1-10.19 must be described only to the extent that they may need to be considered in assessing the potential impacts of the operations. If the element is not likely to be affected by the operation, a statement to that effect must be included (note: the environment is defined in Section 6 (4) of the *Mining Act 1971*).

10.1 Topography and Landscape

Provide a description and map of the topography and landscape of the:

- tenement area; and
- general surroundings.

10.2 Climate

Provide

- a summary of rainfall and temperature patterns, evaporation rates, and wind directions and speed (including maximum wind gusts); and
- details of the maximum average recurrence interval or annual exceedance probability rainfall event used for the operational and closure design of the project, and the justification for the value(s) selected.

10.3 Topsoil and Subsoil

Provide:

- a description of the soil profile (type and depth), and the characteristics and/or productivity of all soils on the tenement area (show this information on a map if there is a variation in soils over the tenement area); and
- identify any soil characteristics, including (but not limited to) erodibility, acid sulfate, sodic or non-wettable soils, that may require control measures to reduce environmental impacts during operations or rehabilitation.

10.4 Geology

Provide a description of the following, as a minimum:

- regional geology;
- geology within the tenement area, including but not limited to;
 - location, dimensions and orientation (dip and strike), and extent of the mineral resource and ore reserve;
 - composition of all rock types that are to be disturbed;
 - interpretation of the stratigraphy of the rocks hosting the deposit as well as any overlying and adjacent rock units; and
 a description and plan of potential for extension to the orebody.
- representative cross-sections, long projection and a geological map of the tenement area showing the location of rock types and rock units present; and
- the exploration data on which the geological interpretation was based on.

10.5 Geochemistry and Geohazards

Provide:

- a geochemical assessment of all rock types that are to be disturbed, based on representative sampling and analysis that includes the identification and quantification of, but not limited to, sulfide minerals that have the potential to generate acid or mobilise metals into the environment; and
- a mineralogical assessment of all the rock types that are to be disturbed, based on representative sampling and analysis for the presence and quantification of (but not limited to) radioactive minerals, asbestos or minerals that have the potential to produce respirable silica.

Describe the potential for any of the following natural geohazards to be present in the tenement area:

- structural instability, including slips, faults, karst features or geological discontinuities; and
- major seismic events (based on historical data).

10.6 Hydrogeology

Provide:

- a description of the local and regional hydrogeology, detailing both the stratigraphy and hydrostratigraphy;
- details of local groundwater systems, including information on water quality and static water level (including seasonal fluctuations, recharge and discharge mechanisms, aquifer hydraulic properties, location of any aquifer (shown on a plan) and static water level of any other known drillholes;
- the environmental value of the water resource(s) determined according to Australian and New Zealand guidelines for fresh and marine water quality (Australian and New Zealand Environment and Conservation Council & Agriculture and Resource Management Council of Australia and New Zealand, National Water Quality Management Strategy Paper No. 4, 2000) or as amended;
- a description of the existence, location and value of all Groundwater Dependent Ecosystems (GDEs) within the tenement area and within and immediately surrounding the extent of predicted hydrogeological impact of the mine operations;
- an assessment of any current or historical use of local groundwater by the landowner(s) and other users which includes a baseline survey of bores, including water level, groundwater quality, bore construction details, status and purpose and collar/ground elevations;
- a statement describing if the tenement area is within an area where the water resources are prescribed under the *Natural Resources Management Act 2004*, and provide details on the current availability of water resources within the prescribed area;
- a plan, to scale, identifying the tenement, all drillholes and boreholes relevant to the identification of hydrogeology, GDEs, direction of groundwater flow, any potential paleochannels and recharge zones;
- if mining operations are likely to intersect one or more aquifer units, provide a diagram of the potentiometric groundwater elevation contours for each aquifer and include the location of all drillholes and boreholes and supporting tabulated data used in developing the contours; and
- cross-section(s) of the interpreted hydrostratigraphy showing the known and inferred groundwater levels, and groundwater flow direction, recharge and discharge mechanisms (if applicable), water levels within each aquifer unit, tenement area, mining operations, and relevant drillholes and boreholes used in developing the cross-section(s).

10.7 Hydrology

Provide a description and map of the current drainage patterns for the tenement and water catchment including:

- location of watercourses, drains and dams;
- surface water catchment boundaries;
- direction of drainage and discharge from the tenement;
- a statement describing if the application area is within an area where the water resources are prescribed under the Natural Resources Management Act 2004, and provide details on the current availability of water resources within the prescribed area:
- a statement describing if the application area is within a water protection area including areas under the River Murray Act 2003: and
- groundwater-surface water interactions.

Provide water quality data for identified watercourses, where there is potential for discharge into that watercourse from the mining operation (whether intentional or not). Should identified watercourses be ephemeral, and it is not possible to collect water samples, provide a characterisation of sediments sampled from the watercourse bed upstream and downstream of the application area.

If there is potential for changing a flow regime (including change in flow volume) or discharge into these watercourses from the operations, an assessment of the use of this water by the landowner, downstream users and water dependent ecosystems must be included.

10.8 Vegetation, Weeds and Plant Pathogens

Provide

- a description of existing flora (native and introduced) in the tenement area and surroundings, and display on a map;
- the State conservation status and habitat value of native vegetation present in the tenement area;
- a description of the presence of Commonwealth Environment Protection and Biodiversity Conservation Act 1999 listed species and ecological communities;
- a description of the extent the tenement area and adjoining land is affected or potentially affected by pathogens and weeds, including phytophthora and broomrape; and
- if known, the history of land use to identify if the existing vegetation is the result of deliberate cultivation.

10.9 Fauna

Describe the native and feral fauna that may be present in the tenement area noting State or Commonwealth conservation status of all species, in particular if they are species of conservation significance or feral.

10.10 Caves

Describe the presence of any caves in karst (limestone) areas within, or near to, the tenement area. A survey for the presence of caves must be performed if the tenement area is within, or near to, known caves or significant limestone formations. Provide a summary of the results of the survey.

10.11 Local Community

Provide:

- a description of the local population, the economy, services and employment; and
- details of nearest town or urban areas, with a summary of the demographics of the local population.

10.12 Landowners and Land Use

Provide a description of:

- land ownership for all titles within and adjacent to the tenement area;
- land use (historical, current and potential) for the tenement area and the surrounding areas;
- the zoning as defined by relevant council (or out of council) development plans;
- any policies relevant to the tenement area, including council wide, zone specific and sub areas within a zone;
- known plans for future land use changes by other parties;
- a statement as to whether the tenement area falls within the Murray Darling Basin, Adelaide Dolphin Sanctuary or a Marine Park; and
- any other interests or restrictions on the tenement area, including:

 - public utility easements; if the tenement is within land used for defence purposes, including the Woomera Prohibited Area or the Cultana Army Training Area;

 - any overlapping or adjacent tenements under the *Mining Act 1971* or *Petroleum and Geothermal Energy Act 2000*; and any applicable exempt land under Section 9 of the *Mining Act 1971*, and any waivers of exemption obtained, and/or information on the status of waivers of exemption yet to be negotiated/finalised under Section 9AA of the Mining Act 1971.
- Provide information relating to the prospect of obtaining access to land required for the mining operation.

10.13 Proximity to Infrastructure and Housing

Provide:

- information and maps identifying residences within and near the tenement area;
- information and maps identifying other human infrastructure such as (but not limited to) schools, hospitals, commercial or industrial sites, roads, sheds, bores, dams, ruins, pumps, cemeteries, scenic lookouts, roads, railway lines, fences, transmission lines, gas and water pipelines, and telephone lines (both underground and above ground); and
- information and maps identifying public roads to be utilised or affected as part of operations, including an estimate of the existing traffic movements.

10.14 Amenity

Provide a description of scenic or aesthetic values for the tenement area and immediate surrounds, including caves or karst features or other features of tourist or visitor interest.

10.15 Air Oualit

Provide a description of the existing levels of dust and contributors to air quality including odour (both natural and anthropogenic).

10.16 Noise

Provide a description and measurement data of the existing levels of noise and contributors to noise (both natural and anthropogenic).

10.17 Heritage (Aboriginal, European, Geological)

Detail:

- any registered heritage sites in or adjacent to the tenement areas that are protected under legislation (in so far as may be permitted under the relevant legislation); and
- include a statement concerning whether or not an Aboriginal cultural heritage survey has been conducted by the tenement holder and, if so, the results of the survey.

10.18 Proximity to Conservation Areas

Provide information on proximity to national parks and reserves, private conservation areas, Commonwealth recognised conservation areas, heritage agreement areas and geological heritage sites.

10.19 Pre-Existing Site Contamination and Previous Disturbance

Provide information on any known existing contamination of the site and of any disturbance by previous mining operations or other activities.

11. MANAGEMENT OF ENVIRONMENTAL IMPACTS

11.1 Assessment of Environmental Impacts

11.1.1 Elements of the Environment

Describe the specific elements of the environment (the environment is defined in Section 6 (4) of the *Mining Act 1971*) that may reasonably be expected to be impacted by the operation during construction, operation, and indefinitely post mine completion.

For each element of the environment identified:

- provide a summary of any issues or considerations raised by stakeholders, including relevant legislated or recognised standards in relation to the element of the environment;
- describe all potential environmental receptors; and
- undertake an impact assessment of how the element could be potentially impacted by mining operations (during construction, operation and post mine completion) through the provision of the information listed in the following Section 11.1.2.

11.1.2 Potential Impact Events

Describe potential impact events associated with each phase of the mining operations (construction, operation and post mine completion) and relevant to each element of the environment.

For the purpose of the impact assessment, a potential impact event is the combination of a source, a pathway and an environmental receptor.

The source, pathway and environmental receptor of each potential impact event must be described prior to the implementation of engineering or administrative control measures.

For each potential impact event identified in Section 11.1.2, provide:

11.1.2.1 Source

A description of the source of the potential impact event which alone or in combination has the potential to cause harm to an environmental receptor.

11.1.2.2 Pathway

A description of the potential pathway, means or route (with consideration of any natural barriers) by which an identified environmental receptor can be exposed to, or may reasonably be expected to be impacted by an identified source.

11.1.2.3 Environmental Receptor

A description of the environmental receptors that may reasonably be expected to be impacted by the source, taking into account the considerations for the element of the environment described under 11.1.1.

11.1.2.4 Description of Uncertainty

Describe any significant degree of uncertainty pertaining to the evaluation of sources, pathways and environmental receptors, including (but not limited to) lack of site specific information, limitations on modelling and quality of data. Describe any assumptions connected with the identified uncertainty.

So far as is relevant, identify the sensitivity to change of any assumption that has been made, including whether a change in assumption may result in a new environmental impact.

11.1.2.5 Confirmation of Impact Events

For each potential impact event provide:

- an analysis of whether a source, pathway and receptor does exist (and if not, provide an explanation for the conclusion); and
- a description of the likely impact from the source on the environmental receptor.

11.2 Control Measures, Uncertainty Assessment, Statement of Environmental Outcomes and Criteria

For each impact event confirmed in Section 11.1.2.5, the information listed in Sections 11.2.1–11.2.5 must be provided.

11.2.1 Control Measures

Describe the measures to manage, limit or remedy each impact event. Demonstrate that the measures are commensurate with the potential impacts, achieve compliance with other applicable statutory requirements and promote progressive rehabilitation wherever possible.

If native vegetation is to be cleared, state the estimated quantum of significant environmental benefit (SEB) to be gained in exchange for the clearance and describe how the SEB will be provided.

11.2.2 Description of Uncertainty

Describe any significant degree of uncertainty pertaining to the likely effectiveness of proposed control measures, including (but not limited to) lack of site specific information, limitations on modelling and quality of data. Describe any assumptions connected with the identified uncertainty.

So far as is relevant, identify the sensitivity to change of any assumption that has been made and assess the likelihood of an outcome not being achieved if an assumption is later found to be incorrect.

11.2.3 Statement of Proposed Environmental Out

Provide a statement of the proposed environmental outcome or outcomes (including mine completion outcomes) for each impact event confirmed in Section 11.1.2.5.

The statement of environmental outcome(s) must describe the likely consequence of the expected impact on the environment by the mining operations subsequent to the implementation of the control measures described in Section 11.2.1.

Environmental outcomes must meet other applicable legislative requirements.

Provide evidence that reasonable steps have been taken to consult with the owners of any land on which mining operations are planned, and third parties who may be directly affected by the planned mining operations in the development of each environmental outcome.

Where clearance to native vegetation is planned, the environmental outcome must state a commitment to compliance with the *Native Vegetation Act 1991* and *Native Vegetation Regulations 2003*.

Mine completion outcomes must at least address the issues listed under Regulation 30 (1) (d).

11.2.4 Measurement Criteria

Provide the information specified in Section 5.3 of this Determination.

11.2.5 Leading Indicator Criteria

Provide the information specified in Section 5.4 of this Determination.

In accordance with Regulation 65 (7) of the Mining Regulations 2011 this notice will have effect from 1 January 2020.

Dated: 12 December 2019

G. MARSHALL **Director Mining Regulation**

MINING ACT 1971

Program for Environment Protection and Rehabilitation Requirements

NOTICE is hereby given in accordance with Regulation 65 (7) of the *Mining Regulations 2011*, determining the format of and minimum information required to be provided in a program for environment protection and rehabilitation (PEPR) for exploration operations on an endperiod be provided in a program for environment protection and rehabilitation (PEPR) for exploration operations on an endperiod be provided in a program for environment protection and rehabilitation (PEPR) for exploration operations on an endperiod be provided in a program for environment protection and rehabilitation (PEPR) for exploration operations on an endperiod be provided by the provided be provided by the provided be provided by the pro exploration licence (EL), retention lease (RL) and mineral claim (MC) not within the scope of the *Generic program for environment* protection and rehabilitation-low impact mineral exploration in South Australia (generic PEPR; Ministerial Determination 001, available on the Department for Energy and Mining, (DEM) Minerals website).

GENERAL INFORMATION

An exploration PEPR can be submitted for up to 12 months, or for an ongoing period of time. The general information required for each of these options is outlined below

PEPR general information

Provide general details of the proposal including:

- tenement number(s);
- tenement holder(s) name:
- operating company (name, address and contact details); •
- state the PEPR approval period (12 months or for the ongoing life of a tenement(s));
- contact person(s) (phone, email, qualifications/job title) responsible for preparation of the PEPR and person(s) (or contractor if applicable) in charge of field supervision and implementing compliance monitoring requirements (including details of experience, qualifications etc.):
- proposed start and end dates of the program (for 12 month approval period only); location details of the proposed program, including a general locality plan indicating the proposed activity in relation to tenement and landowner boundaries, and areas with environmental classifications or sensitivities;
- 1:250 000 scale map sheet;
- description of the project, including a general summary of all the elements of the proposed program, together with the commodity type and mineralisation model.

For PEPRs requesting ongoing approval, the following additional information must also be provided:

- scope of the proposed exploration activities:
 - all exploration methods to be covered by the PEPR;

 - extent of exploration activities (e.g. drillhole spacing and drill line density); geographic extent of the area covered by the PEPR, including a general locality plan with tenement details, landowner boundaries and areas with environmental classifications or sensitivities; and
- specific exploration activities and environments not within the scope of the proposed program (e.g. parks, reserves and salt lakes that may be excluded).

Program notification

Program notifications must only be submitted for PEPRs approved for an ongoing period of time.

A program notification must be provided to DEM for each new program of works conducted. Program notifications can last for a period of up to 12 months and must be submitted 21 days prior to commencement of the program. DEM will assess the program notification to determine if the proposed activities are within scope of the approved ongoing PEPR.

The following information must be included within a program notification:

- E-PEPR number (e.g. 'E-PEPR2000-123');
- relevant tenement number(s);
- length of the program (maximum period of 12 months) including start and end dates;
- how stakeholders will be appropriately engaged and updated on the program and staff/contractor movements;
- 1:250 000 map sheet;
- description of the proposed exploration activities (including ancillary activities and groundwater investigation activities described within the approved PEPR);
- activities must be consistent with those described in Section 4:
- land use and land tenure details (as per Section 2.2);
- landowner details and results of consultation conducted (as per Section 2.4);
- number of drillholes, spacing, drill line density and proposed metres of drilling, if applicable; vegetation clearance (estimation in hectares), if applicable;
- number and dimensions of costeans, if applicable;
- number and length and width of any new tracks, drill traverses, seismic lines etc., if applicable;
- map showing the location of exploration activities (includes camps), EL boundary(s) and any areas of environmental significance;
- contact details of affected landowners:
- additional approvals required (e.g. water affecting activity permits, local council approval to drill on road side verges);
- any other relevant information.

Note: All rehabilitation is to be completed within 3 months after the expiry of the 12-month approval period for work program PEPRs, and 3 months after the expiry of the program notification for ongoing PEPRs.

PROGRAM PREPARATION AND ACCESS TO LAND

Work undertaken in preparing the proposal

Summarise the research and fieldwork undertaken in preparing the proposal including:

- desktop reviews of existing information;
- field visits for reconnaissance and landowner consultation purposes;
- contractor consultation (i.e. equipment scale, type);
- other information used when planning the proposed program.

Land use and tenure

Describe the land tenure (i.e. freehold, pastoral lease, perpetual lease etc.) and type of land use for the activity site and surrounding areas (i.e. national park, conservation park, conservation reserve, regional reserve, grazing, cropping, Defence land, Aboriginal land, tourism, etc.)

Native title

Provide the following information:

- indicate if the proposed area of exploration occurs within native title land (as defined in the Native Title (South Australia) Act 1994);
- identify if any registered native title claimants occur in the area;
- describe how you have complied with the requirements of part 9B of the Mining Act 1971.

Landowner details and consultation (r. 65(1)(c))

This section must provide relevant landowner details, including occupier and land manager details, and summarise the results of consultation that has been undertaken on the proposed operation (including submission of statutory forms). The summary should list:

- individual or group of similarly affected persons;
- type of interested or affected party (resident, council, government agency etc.);
- any concerns/issues raised;
- response to any concerns/issues raised;
- if any individual or group of similar affected persons were not able to be consulted, what steps were taken to consult with them;
- any additional land access approvals/permits required to conduct the proposed exploration program.

Where PEPRs are submitted in accordance with Section 1.2, consultation with all stakeholders at the PEPR submission stage may not be practicable. If so, a plan must be provided demonstrating how the above requirements will be achieved.

DESCRIPTION OF THE ENVIRONMENT (r. 65(1)(a))

Each of the elements of the environment must be described only to the extent that they may need to be considered in assessing the potential impacts of the proposed operations. If the element is not likely to be affected by the operation, a statement to that effect must be included.

Where possible, photographs and other relevant information obtained during site visits should be used when describing relevant environmental aspects.

Proximity to infrastructure and housing

Information is required to determine if existing infrastructure (both public and private) may be affected by the program, and to determine the extent of impact on the public from noise/dust etc. The following information is required:

- settlements indicate the name and distance of the nearest town, and distance to houses and homesteads from the proposed exploration activity;
- roads and tracks indicate existing fence lines, roads and tracks, including those which are to be used in the exploration program;
- other human infrastructure such as schools, hospitals, commercial or industrial sites, roads, sheds, bores, dams, ruins, pumps, scenic lookouts:
- railway lines, transmission lines, gas and water pipelines, communication lines (e.g. fibre optic cables) etc. if these may be impacted by the exploration activity.

Provide this information on a locality plan, where possible.

Landform and topography

Describe the topography of the general area affected by the exploration program. Include the susceptibility to erosion and visual attributes (steep or undulating slopes, plains, rocky outcrops, dunes, saltpans, claypans, etc.).

Soil and surface cover

Describe the soil types and surface cover (e.g. gibber, rocky) in the general area affected by the exploration program. Include the susceptibility to compaction, erosion, dust, runoff and any other aspects that may be an issue for disturbance and rehabilitation.

Hydrology

Describe the potential interference with natural drainage (e.g. the presence of drainage lines, creeks, floodplains) and identify whether the area is within any water protection areas defined under the River Murray Act 2003, or any prescribed watercourse, or surface water areas under the Natural Resources Management Act 2004.

Groundwater

Describe the expected hydrogeological conditions, and identify groundwater aquifers in the exploration area(s) that may be affected, including the following information:

- approximate depth of drillholes;
- formation age and/or stratigraphy likely to be intersected within the proposed exploration area;
- number, depth and stratigraphic location of aquifers likely to be intersected;

- type of aquifers likely to be intersected, (e.g. confined, unconfined, artesian); aquifer salinity, standing water level and depth to water level, where possible; if activities are located within a prescribed wells area or prescribed water resource area.

Vegetation, weeds, plants and pathogens

Provide the following information when describing vegetation cover that is likely to be impacted by the proposed exploration activities:

- description of the formation and structure of vegetation in the area (e.g. woodland, shrubland, grassland);
- list of the dominant species;
- the extent to which the area is affected, or potentially affected by pathogens and weeds (e.g. Phytophthora; Buffel grass Cenchrus ciliaris); the presence of significant habitats and any rare, or endangered species located, or reported to have been identified in the area;
- include any known sightings of rare and endangered species on a locality plan/map where possible.

Fauna

Describe the native and feral fauna that may be present in the application area, noting the conservation status, in particular endangered, threatened or feral species. Include known sightings of rare and endangered species on a locality plan/map, where possible.

Environmentally sensitive locations

Identify any environmentally sensitive locations within, or close to the proposed exploration area (e.g. areas having particular ecological, cultural, scientific, aesthetic or conservation value). Mark these on a locality plan to identify any areas of conflict so that access roads or other activities can be planned and located effectively.

This section should also detail the likely effects the proposed program may have on any identified areas of environmental sensitivity.

DESCRIPTION OF EXPLORATION OPERATIONS (s. 70B(2)(a))

The document should provide a detailed description of proposed exploration operations and any activities ancillary to exploration (e.g. drilling water bores, or conducting pump tests).

The following elements must be described only to the extent that they apply to the particular proposal. If the element is not applicable, the element description may be omitted.

Equipment and personnel requirements

Describe the equipment (size, number and contractor details), number and composition of field crews (contractors, geologists, field assistants), and proposed working hours/days required to conduct the proposed program.

For a PEPR approved for an ongoing period, describe the equipment and personnel required for each activity that may be undertaken.

Low impact exploration activities

Where low impact exploration activities are not covered by the generic PEPR (e.g. activities in a park or reserve), describe the low impact exploration activities to be conducted during the proposed program.

For PEPRs approved for 12 months, indicate the maximum number, location, size and depth of drillholes. Indicate drillsite locations, preparation methods, drilling method(s) and requirements for drilling sumps (number and size of sumps at each drillsite). State whether levelling or vegetation removal is required. If drill pad construction is required, detail the volume of material to be excavated at each site.

For PEPRs approved for an ongoing period of time, describe in detail all drilling methods that may be used and methods used to prepare sites, including vegetation clearance requirements, site levelling and digging of sumps.

For both 12 month and ongoing approval periods, describe how drillholes will be constructed, including casing material to be used, depth of casing, if the casing will be cemented, cementing intervals and the class of driller that will install the casing

Describe drillhole decommissioning requirements, including the materials to be used, stratigraphic intervals where cement plugs will be placed, if the casing will be removed and when decommissioning will occur after drilling is completed.

Where confined or artesian conditions are expected, include a schematic diagram demonstrating how drillholes will be constructed and decommissioned.

Note: Construction and abandonment requirements must be compliant with *Mineral exploration drillholes — general specifications for construction and backfilling*, Earth Resources Information Sheet M21, available on the DEM Minerals website.

Costeans and bulk sample disposal pits

For PEPRs approved for 12 months, indicate the number and location, size (length, width and depth), excavation method, and maintenance and safety requirements for proposed costeans or bulk sample disposal pits. State whether vegetation removal is required and include the total area of disturbance.

For PEPRs approved for an ongoing period of time, indicate the maximum dimensions (length, width and depth) of costeans or bulk sample disposal pits and describe site preparation methods, vegetation clearance, and safety and maintenance requirements.

Sample management

Describe the size of samples collected (including bulk sampling), collection methods, materials used when collecting the sample, sample disposal methods (including removal of sample bags) and any other sample management requirements at the exploration site (e.g. tarps or matting used to contain cuttings). Include requirements for on-site geological sample management (splitting of archive samples, bag farms, core processing and storage).

Access routes to work areas

Indicate planned access routes on a locality plan and distinguish between existing and proposed new access tracks. Detail the method for gaining access if existing tracks are not available. Indicate if vegetation clearance is required and the method to be used to clear the vegetation. Include the total area of disturbance for all new access tracks (i.e. length and width).

Campsites, storage and equipment laydown areas

Describe the layout and the number of facilities such as tents, caravans, transportables, amenities, waste disposal and management procedures (including sewage and hydrocarbon management). Indicate whether any vegetation clearance and/or earthworks are required and include the total area of disturbance (environmental footprint). For camps, include the maximum number of people that will use the site.

Show the location of laydown areas and campsites on the locality plan, where possible.

Campsites that are outside of the scope defined in the generic PEPR must use ablution facilities endorsed by the Department of Health. Confirmation of this must be included within the PEPR.

Other exploration methods and/or ancillary activities

Describe in detail any other proposed exploration methods (e.g. seismic) and/or ancillary exploration activities, including site preparation, vegetation clearance and safety and maintenance requirements.

Water supply and management

Describe how and where water will be sourced for drilling, track maintenance and camping purposes (e.g. groundwater, surface water, mains). Provide details on the volume of water required and how wastewater or runoff water will be managed.

Groundwater drilling and investigation activities

Describe any proposed water drilling and investigation activities (e.g. pump testing, water monitoring sites, water storage, turkey nests/dams), including site preparation, vegetation clearance, safety and maintenance requirements and permits/licences required in accordance with the *Natural Resources Management Act 2004*.

Water affecting activities

Indicate if any water affecting activities (refer to s. 127 of the *Natural Resources Management Act 2004*) will be undertaken and whether permits have been obtained. Where water affecting activity permits are required, outline site preparation, vegetation clearance and safety and maintenance requirements.

Management of hazardous material

Indicate if exploration activities will be conducted in areas of known uranium or thorium mineralisation and identify other hazardous materials that are likely to be encountered.

Where exploration is located within an area of known uranium or thorium mineralisation a radiation management plan endorsed by the Environment Protection Authority (SA) (EPA) must be submitted to DEM along with the PEPR. Confirmation of EPA endorsement must also be provided with the PEPR.

For all other hazardous material identified, provide a plan on how the materials will be managed.

RETENTION LEASES

Where the RL includes specific conditions that are not environmental outcomes, a section must be included that demonstrates where these have been addressed in the PEPR (if relevant), or demonstrates how otherwise they have, or will be complied with.

MANAGEMENT OF ENVIRONMENTAL IMPACTS (r. 65(1))

The applicant is required to conduct an impact assessment to identify all of the environmental, social and economic potential impact events that are likely to occur as a result of the proposed exploration activities, how each of the identified impacts will be managed, and the level of risk remaining (residual risk) after implementing control and management strategies. Identified potential impact events should be developed based on the aspects of the environment that may be impacted on and the proposed operational details.

Potential impact events

Identify the actual and/or credible potential impact events associated with the proposed mineral exploration program based on the environment components identified in Section 3 (includes all environmental factors, i.e. social, natural and economic) and proposed exploration activities described in Section 4.

The impact event analysis should take into account the:

- Source the source of the potential impact event which alone, or in combination, has the potential to cause harm to an environmental receptor.
- Pathway the potential pathway, means or route (with consideration of any natural barriers) by which an identified environmental receptor can be exposed to, or may reasonably be expected to be affected by an identified source.
- Environmental receptor the environmental receptors that may reasonably be expected to be adversely affected by the source, taking into account considerations for the aspect of the environment (i.e. who or what could be affected).
- Impact likelihood and consequences.

Control and management strategies

Describe the measures proposed to manage, limit or remedy each impact event. Demonstrate that the measures proposed are commensurate with the potential impacts, achieve compliance with other applicable statutory requirements and promote progressive rehabilitation where necessary.

Where uncertainty exists regarding the effectiveness of proposed control measures, provide a description of the degree of uncertainty, including (but not limited to) the lack of site-specific information and quality of data.

The description of rehabilitation measures must demonstrate that final rehabilitation will be completed within 3 months after the time allocated to complete the approved program, or 3 months after the time allocated in the program notification.

Risk assessment

Where a potential impact event has been identified, determine the risk after the implementation of control and management strategies. Both the likelihood and severity of the consequences of impact events must be estimated.

The risk of the potential must take into account any uncertainty pertaining to the likely effectiveness of proposed control measures.

Where risks are moderate to extreme, justify why the level of risk is acceptable, or develop additional control strategies to further lower the risk.

Proposed environmental outcome(s)

An outcome(s) must be developed to address each identified potential impact event.

These must describe the expected impact on the environment caused by the proposed or current exploration activities subsequent to control strategies being implemented and must meet other applicable legislative requirements.

Measurement criteria

Provide a draft statement of the criteria to be adopted to measure each of the proposed environmental outcomes. The draft criteria must, as far as practical, comply with Regulation 65(1)(e).

Where appropriate, recognised industry standards, codes of practice or legislative provisions from other Acts can be used as criteria.

Outcome measurement criteria must identify the following key aspects:

- what will be measured:
- how it will be measured;
- frequency of measurement.

Note: DEM has developed an environmental management table within the exploration PEPR template which includes potential impacts, outcomes and measurement criteria common to most exploration programs. Proponents are required to conduct an impact assessment, including a risk analysis of each potential impact event and how each impact will be managed (i.e. control and management strategies). In some cases additional potential impacts events may be identified which require corresponding environmental outcomes and measurement criteria to be developed. Instructions on how to fill out the table are provided in the template.

Alternate or modified potential impacts events (and their receptors), environmental outcomes and measurement criteria may be provided by the proponent; however, this may increase the time DEM requires to assess the PEPR.

PUBLIC RELEASE (r. 88(3)(a))

Indicate if you consent to the public release of the approved PEPR. Where consent is not provided, clearly specify with reasons each section of the PEPR that should not be released in the public interest. Objections will be considered by the Minister (or delegate) before a determination is made on the release of the PEPR.

Determinations allowing for the public release of a PEPR will be made in accordance with the procedures outlined within the *Guidelines* for conducting mineral exploration in South Australia, Minerals Regulatory Guidelines MG22, available on the DEM Minerals website.

The following information required in an application is already deemed not to be in the public interest and will not be released:

- maps, plans or GPS coordinates identifying the exact location of specific exploration sites;
 any attachments in addition to those outlined within the exploration PEPR determination (e.g. tenement holder and/or operator policies, procedures, agreements and management plans);
- landowner and third party contact details and the results of any consultation undertaken;
- program notifications.

DECLARATION OF ACCURACY (r. 65(8))

The exploration proposal must include a signed (digital signatures allowed) statement by the applicant in accordance with Regulation 65 (8) declaring that the content of the PEPR has been reviewed and is accurate.

MAPS AND PLANS

All maps and sections must conform to the following standards:

• state the relevant datum (e.g. GDA2020, GDA94, WGS84);

- use metric units;
- include a title, north arrow, scale bar, text and legend;
- state the date prepared and author;
- be of appropriate resolution and scale to show the represented information.

The exploration proposal must be accompanied by a map(s) showing the following information, where applicable:

- tenement boundaries;
- cadastral information;
- existing surface contours;
- existing vegetation;
- proposed exploration operations (includes drillholes, existing and new access tracks, drill traverses, campsites, laydown areas and other applicable information) and/or the target exploration area(s);
- existing ephemeral and permanent rivers, creeks, swamps, streams or watercourses and water management structures;
- towns, houses and homesteads, existing roads, rails, fences, transmission lines, buildings, dams and pipelines;
- known sightings of listed species;
- location and extent of all environmentally sensitive areas;
- any relevant land use types (e.g. parks and reserves, Aboriginal freehold land, Woomera Prohibited Area).

FORMAT AND SUBMISSION OF APPLICATIONS (r. 65(9))

Unless otherwise specified by the Director of Mines or delegate:

- an electronic version of the PEPR must be submitted; using the exploration PEPR template(s) provided on the DEM Minerals website;
- the electronic version must be submitted online through the DEM website;
- the electronic version must be submitted in one single Acrobat PDF file;
- the submitted PEPR must be accompanied by the relevant fee payable in accordance with the Mining Regulation 2011;
- Microsoft WORD compatible files must be submitted if requested by the Director of Mines (or delegate), or other authorised officer; and
- the PEPR must be submitted by email or hard copy if requested by the Director of Mines (or delegate), or other authorised officer.

If the PEPR being submitted is a review of an approved PEPR, provide a description or summary of all content changes made to the submitted PEPR.

Unless an agency agreement or other document evidencing a legal authority is provided:

- the mining operator (tenement holder) must lodge all PEPR applications;
- all correspondence regarding the proposal will be through the mining operator; and
- PEPR approvals will be issued to the mining operator.

PEPRs must be submitted online through the Department for Energy and Mining Website. PEPRs may be submitted via email, post or courier and should be marked 'Attention: Exploration Regulation' only if authorised by the Director of Mines (or delegate), or other authorised officer.

Online

Submit online through the Department for Energy and Mining Website *Email*

DEM.Exploration@sa.gov.au

Mail

Mineral Exploration Branch Department for Energy and Mining G.P.O. Box 320 Adelaide, SA 5001

Hand Deliver/Courier

Mineral Exploration Branch Department for Energy and Mining Level 4, 11 Waymouth Street, Adelaide, SA 5000

In accordance with Regulation 65 (7) of the *Mining Regulations 2011*, this notice will have effect from 1 January 2020.

Dated: 12 December 2019

PRU FREEMAN Deputy Executive Director

MINING ACT 1971

Program for Environment Protection and Rehabilitation Requirements

NOTICE is hereby given in accordance with Regulation 65 (7) of the *Mining Regulations 2011*, determining the minimum information required to be provided in a Program for Environment Protection and Rehabilitation (PEPR) for an Extractive Minerals Lease (EML) and any associated Miscellaneous Purposes Licence (MPL).

1 REQUIREMENT FOR DECLARATION OF ACCURACY

The PEPR must include a signed statement by the tenement holder in accordance with Regulation 65 (8).

2 DESCRIPTION OF THE ENVIRONMENT

Any changes to the environment or information about the environment since the previous description of the environment was provided (be it as a mining proposal or management plan or PEPR) must be included.

This must include an update in relation to the status of all waivers of exemption required for exempt land. This must include any new baseline data relevant to the measurement criteria set out in Section 5.

3 DESCRIPTION OF MINING OPERATIONS

Each of the elements listed in Sections 3.1-3.10 must be described only to the extent that they apply to the mining operation. If the element (or part of the element) is not applicable to the mining operation, a statement to that effect must be made and the element (or part of the element) description may be omitted.

3.1 General description and maps/plans of operations

A summary description and maps of all elements of the quarrying operation must be included.

3.2 Resource and Products

3.2.1 Resource

Provide:

A statement of the current estimated resource and a brief description of the basis of this estimate.

A statement of all the following standard extractive minerals proposed to be extracted and sold:

- Basalt;
- Calcrete
 - Clay (other than fire clay, bentonite or kaolin);
- Dolerite;
- Dolomite;Gabbro;
- Gneiss;
- Granite;
- Gravel (natural);
- Ironstone;
- Limestone;
- Marble;
- Pegmatite;Quartzite;
- Qualizité:
 Rhyolite;
- Sand;
- Sandstone;
- Schist;
- Shale;
- Shell Grit;
- Siltstone; and
- Slate.

3.2.2 Production Rate and Products

State:

- the end use for all extractive minerals proposed to be sold. Provide estimates of the:
- annual production rate (product and overburden);
- life of the quarry; and
- material movement over life of quarry (product and overburden).

3.3 Quarrying Activities

3.3.1 Type or types of quarry operation to be carried out

Provide:

- a summary and map (as per 9.1.2.1) of the site layout;
- a description of the proposed quarrying method; and
- dimensions and depth of proposed pit(s).

3.3.2 Sequence of quarrying and progressive rehabilitation

Describe and show on a map (as per 9.1.2.2):

- staging and description of each progressive quarrying stage;
- milestones that will instigate progressive rehabilitation; and
- staging and description of each progressive rehabilitation stage including:
 - use of overburden;
 - battering of mining faces and other earthworks;
 - topsoil management; and
 revegetation.
- 3.3.3 Stockpiles
 - 3.3.3.1 Topsoil and Subsoil Stockpiles
 - Describe and show on a map (as per 9.1.2.1):
 - location, size, shape and height of product of topsoil/subsoil stockpiles.
 - 3.3.3.2 Product Stockpile
 - Describe and show on a map (as per 9.1.2.2):

· location and height of product of product stockpiles.

3.3.4 Use of explosives

If explosives are used, describe:

- estimated frequency of blasting; and
- whether explosives will be stored onsite.

3.3.5 Modes and hours of operation

State if the quarry operation will be operated on a continuous (24 hour, 7 days a week), regular periodical or campaign basis.

- If the quarry operation is to be operated on a regular periodical basis or campaign basis, specify:
 - period(s) (daily, weekly and public holidays) to be worked
 - start and finish hours the site is to be worked per period.

3.4 Crushing, processing and product transport

3.4.1 Fixed plant

The following information must be provided on the specifications of fixed plant:

- area, size, and location of fixed plant and associated structures including as applicable concrete batching plant, wheel wash facilities, silos, fuel tanks, water tanks, chemical storage proposed to be used for processing the extractive minerals on site;
- a description of rock or sand processing; in particular crushing, washing, drying, screening and separation; and
- the type(s) of processing/value adding used on the raw material and conducted onsite including as applicable concrete, bitumen, separation and drying.

3.4.2 Hours of operation

The hours of crushing, processing and product transport activities must be provided.

3.4.3 Processing wastes

If processing wastes are to be generated provide a description of:

- management of any proposed chemical additives to prevent environmental harm;
- management and disposal of processing wastes;
 - construction and/or geotechnical details of proposed storage facilities; and
- construction details/design of evaporation ponds and proposed use of waste material.

3.4.4 Industrial and domestic wastes

A description of management of any of the following industrial and domestic wastes must be provided:

- putrescible waste;
- oil:
- other onsite waste disposal or recycling; e.g. workshop waste, tyres, drums, oil filters;
- offsite disposal; and
- a description of the type, area and layout of sewage systems installed at the site, and if the system is required to be approved by the relevant authority.

3.5 Supporting surface infrastructure

3.5.1 Access and Roads

Describe:

- access route to the site and show on a map (as per 8.1.2.3);
- indicate if any new roads are to be constructed, or if existing roads or intersections (public and private) are to be upgraded; and
 - transport system(s) used to and from the site and the estimated number of vehicle movements per day.

3.5.2 Accommodation and offices

The following information must be provided regarding onsite personnel accommodation and offices:

- number, area, size, type of construction and location of accommodation building, caravans or camp, and associated structures (e.g. car parks, office buildings, water tanks, etc.) to be used on site; and
- if temporary or permanent.

3.5.3 Public services and utilities used by the operation

Describe:

- sources of public services or utilities that are supplied to the proposed site, such as power, water, telecommunications etc.;
- if new connections to public services and utilities are required, the proposed routes for connection; and
- the effects to any existing public services or utilities that have been or may be affected by the mining operations.

3.5.4 Visual screening

Describe the type of screening, including existing or proposed vegetation (i.e. species and density of plantings) and show on a map (as per 8.1.2.1).

3.5.5 Fuel and chemical storage

For all fuels and chemicals stored on site show the proposed location of storage on a map (as per 9.1.2.1) and provide detail on:

- types of bulk chemicals and the volumes of each; and
 - proposed bunding and containment for all chemical and fuel storage vessels.

3.5.6 Site security

Describe infrastructure and measures that will be adopted to prevent unauthorised access by the public, including, but not limited to:

- fencing; and
- signage.

3.5.7 Erosion, Sediment and Silt Control

Describe and show on a map (as per 9.1.2.1):

• location and design of sediment management structures;

- management and disposal of silt;
- strategies to control runoff on disturbed areas and rehabilitated areas; and
- storage, diversion and disposal of clean water.

3.6 Vegetation clearance

If clearance of native vegetation is to occur, a description of the vegetation type to be cleared and map (as per 9.1.2.2) showing the proposed clearance area must be provided.

State the estimated quantum of significant environmental benefit (SEB) to be gained in exchange for the clearance and describe how the SEB will be provided.

3.7 Description of Quarry Site at Completion

Provide a map (as per 9.1.2.4), cross-section (as per 9.3.1.2) and a description of the quarry site as it will be at completion after all rehabilitation and closure activities have been completed, including:

- potential land use options;
- landforms;
- proposed vegetation covers (including native vegetation that will not be disturbed due to proposed quarrying operations);
- any quarrying infrastructure that may remain on site and become the responsibility of the landowner;
- location, description and management of waste disposal areas;
- · location of reshaped and rehabilitated areas, proposed surface contours and revegetation; and
- location of surface water infrastructure including ponds and diversions.

Provide a description of the proposed mechanism for transferring responsibility for any potential residual liability (i.e. ongoing maintenance or monitoring) subsequent to surrender of the tenement.

3.8 Site Water Management

Provide an estimate of the quantity of water to be used and the source of that water. If processing water is to be used, provide a water balance including:

- · approximate water volumes required for processing; and
- a summary of all water inputs and outputs.

Provide a description of all process water ponds, including:

- size, capacity, layout and location of ponds;
- design and construction methods; and
- minimum freeboard to be maintained.

4 CONSULTATION

This section must summarise the results of any attempted consultation that has been undertaken on the proposed mining operation. The summary must include:

- a description of the process undertaken for identifying stakeholders with an interest in, or stakeholders likely to be directly affected by the proposed mining operation; a description of the process undertaken for the delivery of information to, gathering of feedback from, and responding to those
- identified stakeholders; and
 - the results of the consultation undertaken with those identified stakeholders, including:
 - the concerns / issues raised;
 - the response (if any) that is proposed to address those concerns;
 - if any individual or group of similar affected persons were not able to be consulted, what steps were taken to consult with them; and
 - the extent to which the outcomes proposed in Section 11.2.3 have been developed in consultation with the landowner and any other person who may be directly affected by the proposed mining operations.

5 ENVIRONMENTAL OUTCOMES, STRATEGIES, CRITERIA AND MONITORING

5.1 Environmental Outcomes

Set out environmental outcomes (including mine completion outcomes) as required by Section 70B (2) (b) (i) of the Mining Act 1971 and Regulation 65 (2) (b), and/or as required by the lease/licence, and/or determined as a result of a review of a PEPR in accordance with Regulation 114 (9).

For each environmental outcome, the information described in Sections 5.2, 5.3, 5.4 and 5.5 must be provided.

5.2 Control and Management Strategies

5.2.1 Control and Management Strategies

Set out the control and management strategies adopted to demonstrate that the environmental outcomes can be and will continue to be achieved. Demonstrate that the control and management strategies are commensurate with the impacts, achieve compliance with other applicable statutory requirements and promote progressive rehabilitation.

5.2.2 Uncertainty Assessment

Describe any significant degree of uncertainty pertaining to the likely effectiveness of control and management strategies, including (but not limited to) lack of site specific information, limitations on modelling and quality of data.

Describe any assumptions connected with the identified uncertainty.

So far as is relevant, identify the sensitivity to change of any assumption that has been made and assess the likelihood of an outcome not being achieved if an assumption is later found to be incorrect.

5.3 Measurement Criteria

Set out the measurement criteria for each environmental outcome (including quarry completion outcomes). The measurement criteria must comply with Regulation 65 (2) (d), including details about:

- what is to be measured and the form of the measurements that are to be used;
- the locations where the relevant measurements are to be taken, or how such locations are to be determined;
- what is proposed to be taken to constitute the achievement of the relevant outcomes (with consideration given to any inherent errors of measurement);
- the frequency of any measuring or monitoring; and
- any background or control data that is to be used, or how any such data is to be acquired.

The measurement criteria must also include details about:

- responsibility (who will measure); •
- record keeping; and
- frequency of reporting to management and any external parties.

Where groundwater modelling is to be relied upon to demonstrate achievement of groundwater completion outcomes, a process must be provided for validation of predictive modelling, including a description of the model and assumptions used.

Where native vegetation clearance is planned, criteria must demonstrate the successful implementation of the native vegetation management plan.

5.4 New Environmental Impacts

Where there has been a change in the description of the environment or a change in the description of operations from those detailed in the mining proposal, management plan or currently approved PEPR, the tenement holder must undertake an assessment of the environmental impacts for the site to determine if the current environmental outcomes (as included in the lease/licence and/or the currently approved PEPR) are appropriate and if new or modified environmental outcomes are required. If new or modified environmental outcomes are required, additional information (as appropriate for the new environmental impact(s)) must be provided as specified in Section 11 of this Determination.

6 OPERATOR CAPABILITY

This section must include sufficient information to demonstrate that the operator has appropriate experience, processes and procedures in place to be able to operate the tenement to meet the environmental outcomes.

7 LEASE/LICENCE

Where the lease or licence includes specific conditions or requirements that are not environmental outcomes, a section must be included that demonstrates where these have been addressed in the PEPR (if relevant) or demonstrates how otherwise they have or will be complied with.

8 FORMAT OF THE PEPR

Unless otherwise specified by the Director of Mines (or delegate):

- an electronic version of the PEPR must be submitted online through the DEM website;
- each page, plan or other separate sheet must include the tenement number(s), date of the PEPR preparation and sequential page numbering;
- the electronic version must be submitted in one single Acrobat PDF file;
- the submitted PEPR must be accompanied by the relevant fee payable in accordance with legislation;
- Microsoft WORD compatible files must be submitted if requested by the Director of Mines (or delegate), or other authorised officer; and
- the PEPR must be submitted by email or hard copy if requested by the Director of Mines (or delegate) or other authorised officer.

If the PEPR being submitted is a review of an approved PEPR, provide a description or summary of all content changes made to the submitted PEPR.

The PEPR must be submitted by the holder(s) of the related mining tenements, or by a person acting on behalf of the tenement holder when accompanied by either a signed statement from the tenement holder endorsing the content, or a signed agency agreement that authorises the agent to provide a PEPR on behalf of the tenement holder.

PEPRs must be submitted online through the Department for Energy and Mining Website. PEPRs may be submitted via email, post or courier and should be marked 'Attention: Mining Assessments' only if authorised by the Director of Mines (or delegate), or other authorised officer.

9 MAPS AND CROSS-SECTIONS

All maps and plans must conform to the following standards:

- state and show the relevant datum (Australian Height Datum (AHD) is preferred);
- metric units;
- title, north arrow, scale bar, text and legend;
- date prepared and author;
- be of appropriate resolution and scale for represented information; and

• be legible in both the hardcopy and electronic versions of the submission.

All cross-sections must conform to the following standards:

- state and show the relevant datum (Australian Height Datum (AHD) is preferred);
- metric units;
- title, north arrow, scale bar, text and legend;
- date prepared and author;
- be of appropriate resolution and scale for represented information; and
- be legible in both the hardcopy and electronic versions of the submission.

9.1 List of Maps

Following is a list of all maps required in the PEPR based on the relevant sections of this determination:

9.1.1 Maps required for Description of the Existing Environment (as per 10)

- 9.1.1.1 Topographic Map showing:
 - Tenement boundaries:
 - existing surface contours;
 - existing vegetation;
 - location of watercourses, including ephemeral and permanent rivers, creeks, swamps, streams, wetlands and any man-made water management structures;
 - surface water catchment boundaries;
 - direction of drainage and discharge from the application area;
 - location and extent of all previously disturbed areas associated with previous mining; and
 - location and extent of any adjacent conservation reserves, heritage sites or any other significant areas.

9.1.1.2 Local Geological Map showing:

- Tenement boundaries;
- location and dimensions of the deposit; and
- topsoil/subsoil variation if there is a variation in soils over the application area.
- 9.1.1.3 Groundwater Map showing:
 - groundwater wells in the surrounding area highlighting those used to determine the groundwater level.
- 9.1.1.4 Land Access Map showing:
 - Tenement boundaries:
 - any exempt land;
 - location of residences within and near the application area; and
 - human infrastructure as per 10.14.
 - If relevant
- 9.1.1.5 Caves Map showing:
 - Tenement boundaries; and
 - location of the cave(s).

9.1.2 Maps required for Description of the Proposed Quarrying Operations (as per 2)

- 9.1.2.1 Site Layout Map showing all components of the quarry operation including (but not limited to):
 - Tenement boundaries;
 - location of sediment management infrastructure;
 - if relevant location of process water dams;
 - location of haul roads;
 - if relevant location of fixed plant;
 - location of mobile plant for stage 1 of mining;
 - location and extent of topsoil/subsoil and product stockpiles.
 - 9.1.2.2 Sequence of Quarrying and Progressive Rehabilitation Map showing:
 - Tenement boundaries;
 - staging of each progressive mining stage;
 - proposed native vegetation clearance; and
 - staging of each progressive rehabilitation stage.
 - 9.1.2.3 Access Route Map showing:
 - access route for heavy vehicles;
 - exit route for heavy vehicles; and
 - new roads to be constructed if relevant.

9.1.2.4 Mine Completion Map showing:

- final landforms (including rehabilitated and non-disturbed areas); and
- proposed topographical contours of the entire site (including rehabilitated and non-disturbed areas).

9.2 Summary of Cross-Sections

Following is a summary of all cross-sections required in the PEPR:

9.2.1 Cross-Sections required for Description of the Existing Environment (as per 10)

- 9.2.1.1 Geological Cross-Section(s) showing:
 - a representation of the geological profile within the application area; and
 - depth of the resource and any overlying overburden.
- 9.2.1.2 Groundwater Cross-Section(s) showing:
 - the proposed depth of mining; and the depth to groundwater.

9.2.2 Cross-Sections required for Description of Mining Operations (as per 3)

9.2.2.1 Quarry Operation Cross-Section(s) showing:

- Proposed pit depth; and
- Proposed pit dimensions (length and width).
- 9.2.2.2 Quarry Completion Cross Section(s) showing:
 - Pre quarrying natural surface; and
 - Proposed final rehabilitated surface.

In accordance with Regulation 114 (9), where the current approved PEPR does not include a set of environmental outcomes, the additional information described in Sections 10 and 11 must be included.

10 DESCRIPTION OF THE EXISTING ENVIRONMENT

Each of the elements of the existing environment listed in Sections 10.1-10.19 must be described only to the extent that they may need to be considered in assessing the potential impacts of the proposed quarry operations. If the element is not likely to be impacted by the operation, a statement to that effect must be included (note: the environment is defined in Section 6 (4) of the *Mining Act 1971*).

10.1 Topography and landscape

Provide a description and map (as per 9.1.1.1) of the topography and landscape, detailing the:

- application area; and
- general surroundings.

10.2 Climate

- Provide a summary from the nearest weather station of:
 - annual rainfall and temperature patterns; and
 - prevailing wind directions and speed (including maximum wind gusts).

10.3 Topsoil and subsoil

Provide:

- a description of the soil profile (type and depth), and the characteristics and/or productivity of all soils on the application area (show this information on a map as per 9.1.1.2 if there is a variation in soils over the application area); and
- identify any soil characteristics that may be an issue for disturbance or rehabilitation.

10.4 Geological Environment

Provide:

- local geological or site map as per 9.1.1.2, showing location and dimensions of the deposit and structure (dip and strike where appropriate);
- representative cross sections as per 9.2.1.1 of the proposed quarry area that identify the extent of the resource and estimates of any overlying overburden; and
- a description and results of any geological evaluation work carried out.

10.5 Geohazards

Provide detail on the potential for any of the following natural geohazards to be present in the application area:

- structural instability including slips, faults, karst features or geological unit boundaries;
- minerals that may occur in the material to be quarried (including overburden) and are hazardous to human health specifically radioactive minerals, asbestiform minerals or have the potential to produce respirable silica; and
- minerals that may occur in the material to be quarried (including overburden) that may have the potential to pollute the environment in particular sulphide minerals that may generate acid.

10.6 Groundwater

Provide:

- a statement describing if the application area is within an area where the water resources are prescribed under the Natural Resources Management Act 2004;
- a map (as per 9.1.1.3) showing groundwater wells in the surrounding area, highlighting those used to determine the groundwater level;
- a cross section (as per 9.2.1.2) showing the proposed depth of mining and the depth to groundwater in metres Australian Height Datum (AHD); and
 avidence to validate the estimated donth to groundwater
- evidence to validate the estimated depth to groundwater.

If the proposed quarry has the potential to intersect the water table the following must be provided:

- details of local groundwater systems, including information on water quality and static water level (including seasonal fluctuations), recharge and discharge mechanisms, aquifer hydraulic properties, location of any aquifer (shown on a plan) and static water level of any other known drill holes; and
- an assessment of any current use of this water by the landowner (including adjacent landowners) and groundwater dependent ecosystems.

10.7 Hydrology

Provide a Topographic Map (as per 9.1.1.1) and description of the current drainage patterns for the application area and water catchment including:

- location of watercourses, drains, dams and wetlands;
- surface water catchment boundaries;
- direction of drainage and discharge from the application area;
- a statement describing if the application area is within an area where the water resources are prescribed under the Natural Resources Management Act 2004, and provide details on the current availability of water resources within the prescribed area;
- a statement describing if the application area is within a water protection area including areas under the River Murray Act 2003; and
- a statement as to whether the application area falls within the Murray Darling Basin.

If there is potential for changing a flow regime (including change in flow volume) or discharge into these watercourses from the proposed mining operations, an assessment of the use of this water by the landowner, downstream users and water dependent ecosystems must be included.

10.8 Vegetation, weeds and plant pathogens

Provide:

- a description and map (as per 9.1.1.1) of existing flora (native and introduced) in the application area and surroundings;
- the State conservation status and habitat value of native vegetation present in the application area;
 a description of the presence of Commonwealth Environment Protection and Biodiversity Conservation Act 1999
- a description of the presence of Commonwealth Environment Protection and Biodiversity Conservation Act 1999 listed species and ecological communities;
- a description of the extent the application area and adjoining land is affected or potentially affected by pathogens and prescribed weeds, including phytophthora and broomrape, and
- if known, the history of land use to identify if the existing vegetation is the result of deliberate cultivation or natural regrowth arising from previous clearance.

10.9 Fauna

Describe the native and feral fauna that may be present in the application area noting State or Commonwealth conservation status of all species, in particular if they are species of conservation significance or feral.

10.10 Caves

If the application area is within, or near to, known caves or significant limestone formations a survey for the presence of caves must be performed.

Provide a summary of the results of the survey and describe the presence of any caves in karst (limestone) areas within, or near to, the application area and show on a map (as per 9.1.1.5).

10.11 Land use

Provide a description of:

- land use (historical, current and potential) for the application area and the surrounding areas;
- the zoning as defined by relevant council (or out of council) development plans;
- policies relevant to the application area, including council wide, zone specific and sub areas within a zone;
- known plans for future land use changes by other parties;
- other interests or restrictions on the application area, including:
- public utility easements;
 - if the application is within land used for defence purposes, including the Woomera Prohibited Area or the Cultana Army Training Area;
 - any overlapping or adjacent tenements under the Mining Act 1971 or Petroleum and Geothermal Energy Act 2000; and
 - the status of negotiations with Native Title holders or claimants, if the application area includes non-freehold land.

10.12 Proximity to infrastructure and housing

Provide information and a map (as per 9.1.1.4):

- identifying residences within and near the application area;
- identifying other human infrastructure such as (but not limited to) schools, hospitals, commercial or industrial sites, roads, sheds, bores, dams, ruins, pumps, cemeteries, scenic lookouts, roads, railway lines, fences, transmission lines, gas and water pipelines, and telephone lines (both underground and above ground); and
- identifying public roads to be utilised or affected as part of proposed mining operations, including an estimate of the existing traffic movements.

10.13 Exempt Land

Provide a description and map (as per 9.1.1.4) of any applicable:

- exempt land under Section 9 of the Mining Act 1971; and
- any waivers of exemption obtained, and/or information on the status of waivers of exemption yet to be negotiated/finalised under Section 9AA of the Mining Act 1971.

10.14 Amenity

Provide a summary description of scenic or aesthetic values for the application area and immediate surrounds, where relevant including caves or karst features.

10.15 Air quality

Provide a description of the existing levels of dust and contributors to air quality (both natural and anthropogenic).

10.16 Noise

Provide a description of existing noise levels and contributors to noise (both natural and anthropogenic).

10.17 Heritage (Aboriginal, European, Geological)

Detail and show on a map (as per 9.1.1.1):

any registered heritage sites in or adjacent to the application areas that are protected under legislation (in so far as may be permitted under the relevant legislation).

10.18 Proximity to conservation areas

Provide information and a map (as per 9.1.1.1) showing:

 proximity to national parks and reserves, private conservation areas, Commonwealth recognised conservation areas, heritage agreement areas and geological heritage sites.

10.19 Pre-existing site contamination and previous disturbance

Provide information and show on a map (as per 9.1.1.1) any known existing contamination of the site and/or any disturbance by previous mining operations or other activities.

11 MANAGEMENT OF ENVIRONMENTAL IMPACTS

11.1 Assessment of environmental impacts

11.1.1 Elements of the environment

Describe the specific elements of the environment (the environment is defined in Section 6 (4) of *the Mining Act* 1971) that may reasonably be expected to be impacted on by the proposed quarry operation during construction, operation, and indefinitely post mine completion.

For each element of the environment identified:

- provide a summary of any issues or considerations raised by stakeholders, and any relevant legislated or recognised standards in relation to the element of the environment
- describe all potential environmental receptors
- undertake an impact assessment of how the element could be potentially impacted by proposed quarrying operations (during construction, operation and post mine completion) through the provision of the information listed in the following Section 11.1.2.

11.1.2 Potential impact events

Describe potential impact events associated with each phase of the proposed mining operations (construction, operation and post quarry completion) and relevant to each element of the environment.

For the purpose of the impact assessment, a potential impact event is the combination of a source, a pathway and an environmental receptor.

The source, pathway and environmental receptor of each potential impact event must be described prior to the implementation of engineering or administrative control measures.

For each potential impact event identified in Section 11.1.2, provide:

11.1.2.1 Source

A description of the source of the potential impact event, which alone or in combination has the potential to cause harm to an environmental receptor.

11.1.2.2 Pathway

A description of the potential pathway, (with consideration of any natural barriers) by which an identified environmental receptor can be exposed to, or may reasonably be expected to be impacted by an identified source.

11.1.2.3 Environmental receptor

A description of the environmental receptors that may reasonably be expected to be adversely impacted by the source, taking into account the considerations for the element of the environment described under 11.1.1

11.1.2.4 Description of uncertainty

Describe any significant degree of uncertainty pertaining to the evaluation of sources, pathways and environmental receptors, including (but not limited to) lack of site specific information, limitations on modelling and quality of data.

Describe any assumptions connected with the identified uncertainty.

So far as is relevant, identify the sensitivity to change of any assumption that has been made, including whether a change in assumption may result in a new environmental impact.

11.1.2.5 Confirmation of potential impact events

For each potential impact event provide:

- an analysis of whether a source, pathway and receptor does exist (and if not, or if it remains uncertain,
- provide an explanation for the conclusion); and
- a description of the likely impact from the source on the environmental receptor.

11.2 Control measures, uncertainty assessment, statement of environmental outcomes and criteria

For each impact event confirmed in Section 11.1.2.5, the information listed in Sections 11.2.1 - 11.2.5 must be provided:

11.2.1 Control measures

Describe the measures proposed to manage, limit or remedy each impact event. Demonstrate that the measures proposed are commensurate with the potential impacts, achieve compliance with other applicable statutory requirements and promote progressive rehabilitation.

11.2.2 Description of uncertainty

Describe any significant degree of uncertainty pertaining to the likely effectiveness of proposed control measures, including (but not limited to) lack of site specific information, limitations on modelling and quality of data.

Describe any assumptions connected with the identified uncertainty.

So far as is relevant, identify the sensitivity to change of any assumption that has been made and assess the likelihood of an outcome not being achieved if an assumption is later found to be incorrect.

11.2.3 Statement of proposed environmental outcomes

Provide a statement of the proposed environmental outcome(s) (including mine completion outcomes) for each impact event confirmed in Section 11.1.2.5.

The statement of proposed environmental outcome(s) must describe the likely consequence of the expected impact on the environment by the proposed mining operations subsequent to the implementation of the control measures described in Section 11.2.1.

Environmental outcomes must meet other applicable legislative requirements.

Provide evidence that reasonable steps have been taken to consult with the owners of any land on which mining operations are proposed, and third parties who may be directly affected by the proposed mining operations in the development of each environmental outcome.

Where clearance to native vegetation is proposed, the environmental outcome must state a commitment to compliance with the Native Vegetation Act 1991 and Native Vegetation Regulations 2017.

Mine completion outcomes must at least address the following issues listed under Regulation 30 (1) (d):

- external visual amenity:
- risks to the health and safety of the public and fauna;
- physical, ecological and chemical stability;
- surface and groundwater quality and quantity

11.2.4 Measurement criteria

Provide the information specified in Section 5.3 of this Determination.

In accordance with Regulation 65 (7) of the Mining Regulations 2011, this notice will have effect from 1 January 2020. Dated: 12 December 2019

> GREG MARSHALL Director, Mining Regulation

NATIONAL PARKS AND WILDLIFE ACT 1972

National Parks and Wildlife (Kangaroo Harvesting) Regulations 2018

I, Michael Joseph Williams, Director of National Parks and Wildlife, hereby give notice under regulation 9(1)(iv) of the National Parks and Wildlife (Kangaroo Harvesting) Regulations 2018 that as of 1 January 2020, commercial use sealed tags for kangaroos of the following species will be of the colour specified for that species:

- Eastern Grey Kangaroos (Macropus giganteus) green
- Tammar Wallabies (Macropus eugenii) red

Dated: 12 December 2019

M. J. WILLIAMS Director of National Parks and Wildlife

NATIONAL PARKS AND WILDLIFE ACT 1972

South Australian Commercial Kangaroo Management Plan 2020-2024

I, DAVID JAMES SPEIRS, Minister for Environment and Water, hereby give notice under the provisions of section 60I of the National Parks and Wildlife Act 1972, that a kangaroo management plan has been adopted for 2020-2024.

The plan is available online from the Department of Environment and Water (DEW) at:

- DEW Kangaroo Conservation and Management website http://www.environment.sa.gov.au/managing-natural-resources/plantsand-animals/Abundant-species/kangaroo-conservation-and-management, and The South Australian Government's YourSAy website https://www.yoursay.sa.gov.au.

Hard copies of the plan are available on request.

Dated: 12 December 2019

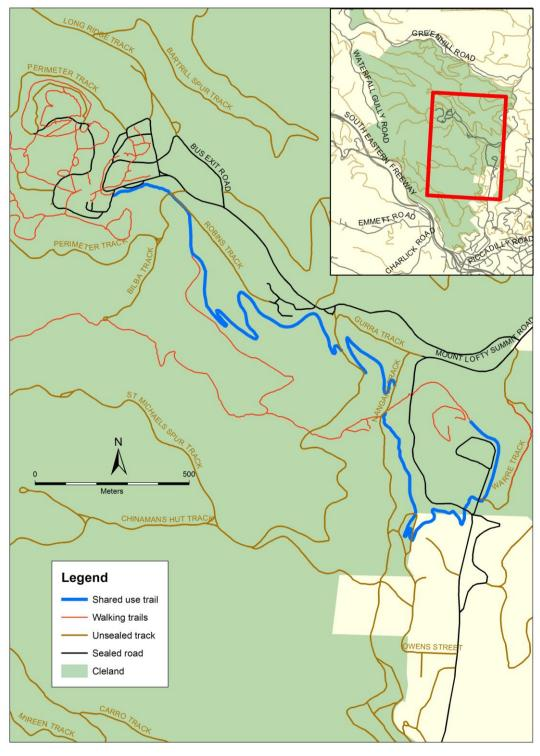
D. J. SPEIRS Minister for Environment and Water

NATIONAL PARKS AND WILDLIFE (NATIONAL PARKS) REGULATIONS 2016

Cycling Within Reserves

PURSUANT of Regulations 9 and 10 (1) of the National Parks and Wildlife (National Parks) Regulations 2016, I Michael Joseph Williams, Director of National Parks and Wildlife, hereby grant permission for the riding of bicycles on the designated trail within Cleland Conservation Park proclaimed under the National Parks and Wildlife Act 1972:

The designated trail is shown in the map below.



Dated: 29 November 2019

M. J. WILLIAMS Director of National Parks and Wildlife

PETROLEUM AND GEOTHERMAL ENERGY ACT 2000

Surrender of Petroleum Retention Licence-PRL 107

Notice is hereby given that I have accepted the surrender of the abovementioned petroleum retention licence under the provisions of the Petroleum and Geothermal Energy Act 2000, pursuant to delegated powers dated 29 June 2018:

No of Licence	Licensee	Locality	Effective Date of Surrender	Reference
PRL 107	Victoria Oil Exploration (1977) Pty Ltd Stuart Petroleum Pty Ltd	Cooper Basin	18/10/2019	F2013/002362
ted: 10 December 2019				BARRY A. GOLDS Executive Dir
			Departm	Energy Resources Div nent for Energy and Mi ster for Energy and Mi

PRICES ACT 1948

SECTION 12 (2)

Records Required to be Kept in Relation to Recovery, Towing, Storage and Quotation

for Repair of Motor Vehicles Damaged in Accidents within the Declared Area—Notice of the Commissioner for Prices

PURSUANT to Section 12 (2) of the Prices Act 1948, I, Dini Soulio, Commissioner for Prices, require persons who in the course of a business supply a declared service to which Prices Order No. 1140 (S.A.) applies to keep, in respect of each service so supplied, a record setting out:

- (a) the time and date when the service was ordered;
- (b) the name of the person who ordered the service or other information sufficient to identify that person;
- (c) the number of running kilometres travelled for the purposes of supplying the service;
- (d) the time and date of arrival at the place of storage or repair of the vehicle to which the service relates and of return to the registered premises of the person supplying the service;
- (e) if the work involved in supplying the service was carried out partly during normal hours and partly outside normal hours—details of the work carried out during normal hours and outside normal hours;
- (f) if more than one tow truck was used in supplying the service or more than one person was engaged in supplying the service the number of tow trucks used or persons engaged; and

(g) how the total charge for supplying the service was calculated.

Words and expressions used in this notice have the same meaning as in Prices Order No. 1140 (S.A.).

This notice will take effect on the day on which Prices Order No. 1140 (S.A.) comes into operation.

Dated: 4 December 2019

D. SOULIO Commissioner for Prices

RETURN TO WORK ACT 2014

Notice of Travel Allowance

Preamble

Section 33 (8) of the Return to Work Act 2014 (the Act) states that:

If a worker travels in a private vehicle to or from any place for the purpose of receiving medical services, hospitalisation or approved recovery/return to work services, and the travel is reasonably necessary in the circumstances of the case, the worker is entitled to a travel allowance at rates fixed by a scale published by the Minister under this section.

NOTICE

I DECLARE that the rate for travel allowance in 2020 is hereby fixed for the purposes of Section 33 (8) of the Act at 45.9 cents per kilometre, and this notice supersedes all previous notices of the travel allowance rate published under Section 33 (8) of the Act.

This Notice is effective for travel on or after 1 January 2020.

Dated: 5 December 2019

HON ROB LUCAS MLC Treasurer

ROAD TRAFFIC ACT 1961

Operate Breath Analysing Instruments

I, GRANT STEVENS, Commissioner of Police, do hereby notify that on and from 16 October, 2019, the following persons were authorised by the Commissioner of Police to operate breath analysing instruments as defined in and for the purposes of the:

- Road Traffic Act 1961;

- Harbors and Navigation Act 1993;

- Security and Investigation Industry Act 1995; and

- Rail Safety National Law (South Australia) Act 2012.

PD Nun	nber Officer Name
77190 76062	AIKMAN, Daniel Robert BRYANT, Timothy Craig
76827	CHAPMAN, Lane Jacob
76383 77010	EDWARDS, Kerry Anne FREEMAN, Madeline Jade
76023 77050	HAMMOND, Paula Louise HEATH, Jack Alexander
11050	TILATTI, Jack Alexander

12 December 2019

GRANT STEVENS Commissioner of Police

	PD Number	Officer Name	
	77120	KONING, Ayrton Brady	
	76539	MARKS, Emily Louise	
	74637	MILSOM, Brett Gregory	
	72832	PRICE, Antony Angelo	
	76510	THOMPSON, Leah Rachel	
Dated: 16 October 2019			~ ~ ~
			GRANT STEVENS
D 6 0010 0116			Commissioner of Police
Reference: 2019-0116			
	ROA	AD TRAFFIC ACT 1961	
	Operate	Breath Analysing Instruments	
		eby notify that on and from 2 December, 2 h analysing instruments as defined in and for	
	on Act 1993; ation Industry Act 1995; and		
 Rail Safety National I 	Law (South Australia) Act 2012.		
	PD Number	Officer Name	
	77054	BEYER, Mason Peter Martin	
	76724	COLES, Amanda Jessica	
	77025	CONLAV Haudan Loo	

FOSTER, Carrie Anne FRANKLIN, Hayley Janet

MORGAN, Holly Ann

PLAUDE, Max WELLS, Leah Rebekah

O'LEARY, Brydie Jayne

HOLDEN, Roslyn Kerry MCROSTIE, Caitlin Paige

72870

76903

76721 76637

75507

77044

77049 76547

Reference: 2019-0136

South Australia

Road Traffic (Exemption for Feral Animal Control Operations) Notice 2019

issued pursuant to Regulation 6 of the Road Traffic (Road Rules—Ancillary and Miscellaneous Provisions) Regulations 2014

1 INTERPRETATION

In this Notice-

Ground-based shooting operations refers to operations whereby two passengers (one operating a spotlight and the other in control of a firearm) stand on the rear tray of a vehicle to search for target animals.

2 EXEMPTION

In accordance with my powers conferred on me as the Minister for Transport, Infrastructure and Local Government in South Australia, under Regulation 6 of the Road Traffic (Road Rules—Ancillary and Miscellaneous Provisions) Regulations 2014, I hereby exempt the Department of Environment and Water (South Australia) from Australian Road Rule 268, subject to the following conditions:

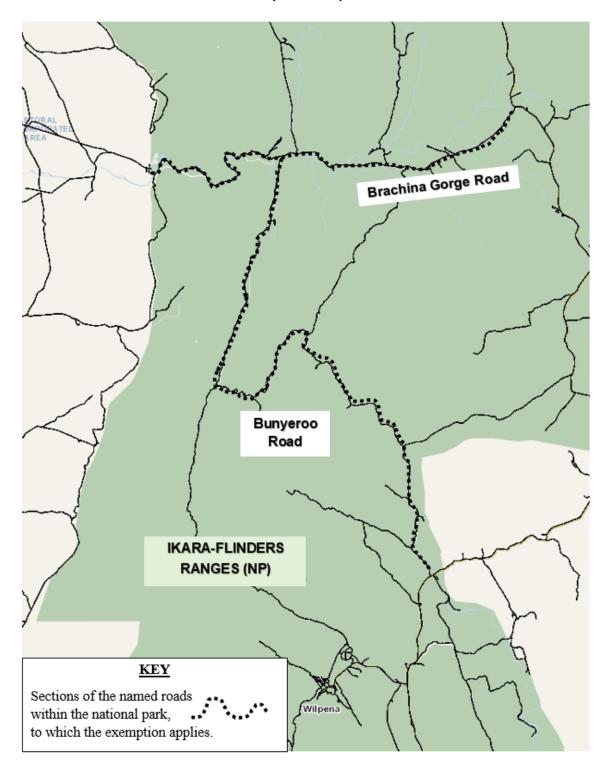
- 1. The exemption is granted for the sole purpose of feral animal control within Ikara—Flinders Ranges National Park via ground-based shooting operations;
- 2. This exemption only applies:
 - a. to any employee, contractor or other person authorised by the Department of Environment and Water to undertake the aforesaid feral animal control in accordance

with any relevant work instructions and procedures required for this activity by the Department of Environment and Water from time to time;

- b. For vehicles travelling
 - i. on the portions of Bunyeroo Road and Brachina Gorge Road within Ikara Flinders Ranges National Park (as specified on the attached map); and
 - ii. At 0 kilometres per hour (i.e. at a complete stop) while shooting target animals, and at all other times, no faster than 25 kilometres per hour.

3 COMMENCEMENT AND OPERATION

This Notice will come into operation on the day on which it is published in the *South Australia Government Gazette* and expire on 31 January 2021.



Area of Exemption Operation

Dated: 9 December 2019

HON STEPHAN KNOLL MP

Minister for Transport, Infrastructure and Local Government

ROADS (OPENING AND CLOSING) ACT 1991

SECTION 24

Notice of Confirmation of Road Process Order Road Closure—Palmer Road, Beetaloo Valley

BY Road Process Order made on 30 September 2019, the Northern Areas Council ordered that:

- 1. Portion of Palmer Road, Beetaloo Valley, situated adjoining Sections 132, 133, 149, 150, 151, 168, 169, 171 and 172, Hundred of Howe, more particularly delineated and marked 'A', 'B', 'C', 'D' and 'E' in Preliminary Plan 18/0027 be closed.
- 2. Transfer the whole of the land subject to closure to Springford Farm Pty Ltd in accordance with the Agreements for Transfer dated 17 September 2019 entered into between the Northern Areas Council and Springford Farm Pty Ltd.
- 3. The following easement is to be granted over portion of the land subject to that closure:

Grant a free and unrestricted Right of Way over the land marked 'A' in favour of Allotment 2 in Deposited Plan 122789.

On 5 December 2019 that order was confirmed by the Minister for Transport, Infrastructure and Local Government conditionally upon the deposit by the Registrar-General of Deposited Plan 122789 being the authority for the new boundaries.

Pursuant to section 24 of the Roads (Opening and Closing) Act 1991, NOTICE of the order referred to above and its confirmation is hereby given.

Dated: 12 December 2019

DPTI: 2018/18870/01

M. P. BURDETT Surveyor-General

M. P. BURDETT Surveyor-General

ROADS (OPENING AND CLOSING) ACT 1991

SECTION 24

Notice of Confirmation of Road Process Order Road Closure—Public Road adjacent Spencer Highway, North Moonta

BY Road Process Order made on 14 November 2019, the Copper Coast Council ordered that:

- The Public Road, North Moonta, situated adjoining Sections 1277 to 1281 and Sections 1284 to 1286, Hundred of Wallaroo, more particularly delineated and lettered 'A' and 'B' in Preliminary Plan 19/0012 be closed.
- 2. Transfer the whole of the land subject to closure to Brian John Goldsworthy in accordance with the Agreement for Transfer dated 2 September 2019 entered into between the Copper Coast Council and Brian John Goldsworthy.

On 5 December 2019 that order was confirmed by the Minister for Transport, Infrastructure and Local Government conditionally upon the deposit by the Registrar-General of Deposited Plan 122727 being the authority for the new boundaries.

Pursuant to section 24 of the Roads (Opening and Closing) Act 1991, NOTICE of the Order referred to above and its confirmation is hereby given.

Dated: 12 December 2019

DPTI: 2019/06171/01

TRAINING AND SKILLS DEVELOPMENT ACT 2008

Part 4 – Apprenticeships/Traineeships

PURSUANT to the provision of the Training and Skills Development Act 2008, the Training and Skills Commission (TaSC) gives notice that determines the following Trades or Declared Vocations in addition to the *gazette* notices of:

notice	that determines the ronowing	, mac	tes of Declared Vocations in	uaan	to the succine notices of.		
1.	25 September 2008	2.	23 October 2008	3.	13 November 2008	4.	4 December 2008
5.	18 December 2008	6.	29 January 2009	7.	12 February 2009	8.	5 March 2009
9.	12 March 2009	10.	26 March 2009	11.	30 April 2009	12.	18 June 2009
13.	25 June 2009	14.	27 August 2009	15.	17 September 2009	16.	24 September 2009
17.	9 October 2009	18.	22 October 2009	19.	3 December 2009	20.	17 December 2009
21.	4 February 2010	22.	11 February 2010	23.	18 February 2010	24.	18 March 2010
25.	8 April 2010	26.	6 May 2010	27.	20 May 2010	28.	3 June 2010
29.	17 June 2010	30.	24 June 2010	31.	8 July 2010	32.	9 September 2010
33.	23 September 2010	34.	4 November 2010	35.	25 November 2010	36.	16 December 2010
37.	23 December 2010	38.	17 March 2011	39.	7 April 2011	40.	21 April 2011
41.	19 May 2011	42.	30 June 2011	43.	21 July 2011	44.	8 September 2011
45.	10 November 2011	46.	24 November 2011	47.	1 December 2011	48.	8 December 2011
49.	16 December 2011	50.	22 December 2011	51.	5 January 2012	52.	19 January 2012
53.	1 March 2012	54.	29 March 2012	55.	24 May 2012	56.	31 May 2012
57.	7 June 2012	58.	14 June 2012	59.	21 June 2012	60.	28 June 2012
61.	5 July 2012	62.	12 July 2012	63.	19 July 2012	64.	2 August 2012
65.	9 August 2012	66.	30 August 2012	67.	13 September 2012	68.	4 October 2012
69.	18 October 2012	70.	25 October 2012	71.	8 November 2012	72.	29 November 2012
73.	13 December 2012	74.	25 January 2013	75.	14 February 2013	76.	21 February 2013
77.	28 February 2013	78.	7 March 2013	79.	14 March 2013	80.	21 March 2013
81.	28 March 2013	82.	26 April 2013	83.	23 May 2013	84.	30 May 2013
85.	13 June 2013	86.	20 June 2013	87.	11 July 2013	88.	1 August 2013

89. 8 August 2013	90. 15 August 2013	91. 29 August 2013	92. 6 February 2014
93. 12 June 2014	94. 28 August 2014	95. 4 September 2014	96. 16 October 2014
97. 23 October 2014	98. 5 February 2015	99. 26 March 2015	100. 16 April 2015
101. 27 May 2015	102. 18 June 2015	103. 3 December 2015	104. 7 April 2016
105. 30 June 2016	106. 28 July 2016	107. 8 September 2016	108. 22 September 2016
109. 27 October 2016	110. 1 December 2016	111. 15 December 2016	112. 7 March 2017
113. 21 March 2017	114. 23 May 2017	115. 13 June 2017	116. 18 July 2017
117. 19 September 2017	118. 26 September 2017	119. 17 October 2017	120. 3 January 2018
121. 23 January 2018	122. 14 March 2018	123. 14 June 2018	124. 5 July 2018
125. 2 August 2018	126. 9 August 2018	127. 16 August 2018	128. 30 August 2018
129. 27 September 2018	130. 4 October 2018	131. 18 October 2018	132. 1 November 2018
133. 15 November 2018	134. 22 November 2018	135. 29 November 2018	136. 6 December 2018
137. 20 December 2018	138. 24 January 2019	139. 14 February 2019	140. 30 May 2019
141. 6 June 2019	142. 13 June 2019	143. 20 June 2019	144. 27 June 2019
145. 11 July 2019	146. 8 August 2019	147. 22 August 2019	148. 12 September 2019
149. 19 September 2019	150. 14 November 2019	151. 28 November 2019	152. 12 December 2019
			~

TRADES OR DECLARED VOCATIONS AND REQUIRED QUALIFICATIONS AND TRAINING CONTRACT CONDITIONS FOR THE ANIMAL CARE AND MANAGEMENT TRAINING PACKAGE ACM

*Trade/ #Declared Vocation/ Other Occupation	Qualification Code	Qualification Title	Nominal Term of Training Contract	Probationary Period
Animal Technician #	ACM30219	Certificate III in Animal Technology	24 Months	60 Days
Animal Technician #	ACM50119	Diploma of Animal Technology	48 Months	90 Days
Veterinary Nursing (Level 1)	ACM40418	Certificate IV in Veterinary Nursing	36 Months	90 Days
Veterinary Nursing (Level 2)	ACM50219	Diploma of Veterinary Nursing	48 Months	90 Days

South Australia

Health Care (Local Health Networks—Transfer of Assets, Rights and Liabilities) Proclamation 2019

under section 32A of the Health Care Act 2008

1—Short title

This proclamation may be cited as the *Health Care (Local Health Networks—Transfer of Assets, Rights and Liabilities) Proclamation 2019.*

2—Commencement

This proclamation comes into operation on the day on which it is made.

3—Interpretation

In this Proclamation-

PCMS contract number, in respect of a contract or agreement, means the contract number assigned to the contract or agreement and recorded in the Procurement and Contract Management System under the *Procurement and Contract Management System (PCMS) Policy Directive* (ISBN No 978-1-76083-049-6).

4—Transfer of contracts and agreements from Barossa Hills Fleurieu Local Health Network Incorporated to Eyre and Far North Local Health Network Incorporated

The assets, rights and liabilities of the Barossa Hills Fleurieu Local Health Network Incorporated in existence immediately before the commencement of this proclamation in respect of the contracts and agreements listed, by reference to the assigned PCMS contract number, in Schedule 1 clause 1 are transferred to, and vested in, the Eyre and Far North Local Health Network Incorporated.

5—Transfer of contracts and agreements from Barossa Hills Fleurieu Local Health Network Incorporated to Flinders and Upper North Local Health Network Incorporated

The assets, rights and liabilities of the Barossa Hills Fleurieu Local Health Network Incorporated in existence immediately before the commencement of this proclamation in respect of the contracts and agreements listed, by reference to the assigned PCMS contract number, in Schedule 1 clause 2 are transferred to, and vested in, the Flinders and Upper North Local Health Network Incorporated.

6—Transfer of contracts and agreements from Barossa Hills Fleurieu Local Health Network Incorporated to Limestone Coast Local Health Network Incorporated

The assets, rights and liabilities of the Barossa Hills Fleurieu Local Health Network Incorporated in existence immediately before the commencement of this proclamation in respect of the contracts and agreements listed, by reference to the assigned PCMS contract number, in Schedule 1 clause 3 are transferred to, and vested in, the Limestone Coast Local Health Network Incorporated.

7—Transfer of contracts and agreements from Barossa Hills Fleurieu Local Health Network Incorporated to Riverland Mallee Coorong Local Health Network Incorporated

The assets, rights and liabilities of the Barossa Hills Fleurieu Local Health Network Incorporated in existence immediately before the commencement of this proclamation in respect of the contracts and agreements listed, by reference to the assigned PCMS contract number, in Schedule 1 clause 4 are transferred to, and vested in, the Riverland Mallee Coorong Local Health Network Incorporated.

8—Transfer of contracts and agreements from Barossa Hills Fleurieu Local Health Network Incorporated to Yorke and Northern Local Health Network Incorporated

The assets, rights and liabilities of the Barossa Hills Fleurieu Local Health Network Incorporated in existence immediately before the commencement of this proclamation in respect of the contracts and agreements listed, by reference to the assigned PCMS contract number, in Schedule 1 clause 5 are transferred to, and vested in, the Yorke and Northern Local Health Network Incorporated.

9—Transfer of contracts and agreements from Flinders and Upper North Local Health Network Incorporated to Eyre and Far North Local Health Network Incorporated

The assets, rights and liabilities of the Flinders and Upper North Local Health Network Incorporated in existence immediately before the commencement of this proclamation in respect of the contracts and agreements listed, by reference to the assigned PCMS contract number, in Schedule 1 clause 6 are transferred to, and vested in, the Eyre and Far North Local Health Network Incorporated.

Schedule 1—Contracts and agreements for transfer

1—Contracts and agreements for transfer from Barossa Hills Fleurieu Local Health Network Incorporated to Eyre and Far North Local Health Network Incorporated

PCMS contract number GPA.2017.0011 GPA.2017.0055 GPA.2017.0056 GPA.2017.0089 GPA.2017.0113 GPA.2017.0183 GPA.2017.0282 GPA.2017.0305 GPA.2017.0346 LA2010-126 LA2014-0160 LA2014-0208

PCMS contract number

LA2014-0272 LA2014-0273 LA2014-0303 SAH2013-9991 SAH2013-11995 SAH2015-1702 SAH2017-1968 SAH2018-103 SAH2018-119 SAH2018-120 SAH2018-121 SAH2018-178 SH2018-2020 SAH2019-520 SAH2019-549 SAH2019-652 SAH2019-708 SAH2019-810 SAH2019-811 SAH2019-812 SAH2019-968

2—Contracts and agreements for transfer from Barossa Hills Fleurieu Local Health Network Incorporated to Flinders and Upper North Local Health Network Incorporated

PCMS contract number

GPA.2017.0015 GPA.2017.0097 GPA.2017.0150 GPA.2017.0185 GPA.2017.0194 GPA.2017.0218 GPA.2017.0240 GPA.2017.0299 GPA.2017.0306 GPA.2017.0320 GPA.2017.0340 GPA.2017.0362 GPA.2017.0363

PCMS contract number

GPA.2017.0370 GPA.2017.0379 GPA.2017.0385 GPA.2017.0395 SAH2013-10276 SAH2013-12098 SAH2014-206 SAH2016-362 SAH2016-862 SAH2016-1476 SAH2017-1151 SAH2018-119 SAH2018-1261 SAH2018-1686 SAH2019-396 SAH2019-709 SAH2019-713

- 3—Contracts and agreements for transfer from Barossa Hills Fleurieu Local Health Network Incorporated to Limestone Coast Local Health Network Incorporated
 - PCMS contract number GPA.2017.0100 GPA.2017-0287 SAH2013-57 SAH2018-271 SAH2018-1520 SAH2019-363 SAH2019-970
- 4—Contracts and agreements for transfer from Barossa Hills Fleurieu Local Health Network Incorporated to Riverland Mallee Coorong Local Health Network Incorporated

PCMS contract number

GPA.2017.0392 SAH2013-9996 SAH2018-1239 SAH2019-8 SAH2019-9 SAH2019-378 SAH2019-971

5—Contracts and agreements for transfer from Barossa Hills Fleurieu Local Health Network Incorporated to Yorke and Northern Local Health Network Incorporated

PCMS contract number

GPA.2017.0027 GPA.2017.0036 GPA.2017.0133 GPA.2017.0153 GPA.2017.0297 GPA.2017.0299 GPA.2017.0351 GPA.2017.0382 GPA.2017.0386 SAH2015-210-8 SAH2018-1656 SAH2019-473 SAH2019-625 SAH2019-626 SAH2019-627 SAH2019-666 SAH2019-897 SAH2019-905 SAH2019-906 SAH2019-907 SAH2019-908 SAH2019-909 SAH2019-910 SAH2019-912 SAH2019-913 SAH2019-914 SAH2019-915

6—Contracts and agreements for transfer from Flinders and Upper North Local Health Network Incorporated to Eyre and Far North Local Health Network Incorporated

PCMS contract number

SAH2018-1579

Made by the Governor

with the advice and consent of the Executive Council on 12 December 2019

South Australia

Liquor Licensing (Conferral of Authority) Proclamation 2019

under section 15 of the Liquor Licensing Act 1997

1—Short title

This proclamation may be cited as the *Liquor Licensing (Conferral of Authority) Proclamation 2019.*

2—Commencement

This proclamation comes into operation on 20 January 2020.

3—Conferral of authority on District Court Judge

Authority is conferred on the District Court Judge named in Schedule 1 to exercise the jurisdiction of the Licensing Court of South Australia.

Schedule 1—District Court Judge on whom authority is conferred

His Honour Judge Ian Douglas Press

Made by the Governor

with the advice and consent of the Executive Council on 12 December 2019

RULES OF COURT

MAGISTRATES COURT OF SOUTH AUSTRALIA

Amendment 80 to the Magistrates Court Rules 1992

PURSUANT to section 49 of the *Magistrates Court Act 1991* and all other enabling powers, we, the undersigned, do hereby make the following amendments to the *Magistrates Court Rules 1992* as amended.

- 1. These Rules may be cited as the 'Magistrates Court Rules 1992 (Amendment 80)'.
- 2. The *Magistrates Court Rules 1992* ('the Rules') as amended by these amendments apply to and govern all actions commenced in the criminal division of the Court on and after the date on which these amendments are gazetted.
- 3. Form 110 is deleted and replaced with Form 110.
- 4. Form 111 is deleted and replaced with Form 111.

Dated: 10 December 2019

MARY-LOUISE HRIBAL Chief Magistrate BRETT JONATHON DIXON Magistrate KATHRYN HODDER Magistrate MARK STEVEN SEMMENS Magistrate

THE SOUTH AUSTRALIAN GOVERNMENT GAZETTE 12 December 2019

Form								Form 110			
	APPLICATION FOR SPENT CONVICTION ORDER and/or EXEMPTION ORDER Magistrates Court of South Australia									Court Use Date Filed: Date Posted: Service on the	
	🐇 🛛 SI	pent Convictions action 8A and 13A	Act 2	009						Attorney-Genera Service on the Commissioner o Service on the d Minister:	of Police:
Registry							Ac	tion No			
Address	Street					Tele	phone		Facs	imile	DX
	City/Town/Sul	burb	S	tate	Post	ode	Ema	ail Address			
Applicant											
Full Name										DOB dd/mm	<i>\yyyy</i>
Address	Street						Teleph	one	Facsim	ile	DX
	City/Town/St	uburb		State		Postcode		Email Address			
NOTICE TO											
application ur	nder sectior	ent Convictions Reg n 8A or section 13A Il the required detail	of the	Spent Co.	nvicti	ons Ac	t 2009	must set out	or inc		
	-	viction Application	-								
		g to have the followir	ng elig	ible sex o	ffenc	e/s spe	nt:				
First offence Offence (inclu		atutory provision of	the off	ence):							
Court name w	vhere the co	onviction was record	led:								
Date the conv Penalty that w											
Second offer	•	u.									
Offence (inclu	uding the st	atutory provision of	the off	ence):							
Court name w	vhere the co	onviction was record	led:								
Date the conv Penalty that w											
Details of any	further info	ormation that the ap					n sup	port of the app	olicatio	on (circumstar	nces
		ice, the circumstanc				,	ns Act	2009 is at the	discre	tion of the au	ualified
magistrate. Th	he matters	that a qualified mag and 8A(6) of the Spe	istrate	must hav	re rec	ard to	when	deciding whet	ther to	make an ord	er are
under section 8A(5) or section 8A(6) that may be relevant to your application. Section 8A is included at the back of this Form.											

Has an application been made to spend any of the above convictions in the preceding 2 years? Yes 🗌 No 🗌							
If yes, please provide the following details:							
The conviction the application was in regard to:							
The application was made on the day of 20							
The application was refused on the day of 20							
Any further information the applicant considers relevant							
Details of Exemption Application (section 13A)							
The applicant is applying to have the following spent conviction/s exempt:							
First offence							
Offence (including the statutory provision of the offence):							
Court name where the conviction was recorded or finding of guilt was made:							
Date the conviction was recorded or finding of guilt was made:							
Date the conviction became spent (this date is the date the finding of guilt was made if the conviction was immediately spent pursuant to section 4(1a) of the Spent Convictions Act 2009):							
Penalty that was imposed (if applicable):							
For the purpose/s of:							
working with, or caring for, vulnerable people (sch 1, cl 7)							
activities associated with a character test (sch 1, cl 8)							
Second offence							
Offence (including the statutory provision of the offence):							
Court name where the conviction was recorded or finding of guilt was made:							
Date the conviction was recorded or finding of guilt was made:							
Date the conviction became spent (this date is the date the finding of guilt was made if the conviction was immediately spent pursuant to section 4(1a) of the Spent Convictions Act 2009):							
Penalty that was imposed (if applicable):							
For the purpose/s of:							
working with, or caring for, vulnerable people (sch 1, cl 7)							
activities associated with a character test (sch 1, cl 8)							
Space for additional offences is available in the attachment to this Form							
Details of any further information that the applicant would like to submit in support of the application (circumstances							
and seriousness of offence, the circumstances of the applicant etc.)							
The decision to make an order under section 13A of the Spent Convictions Act 2009 is at the discretion of the qualified magistrate. The matters that a qualified magistrate must have regard to when deciding whether to make an order are							
set out in section 13A(6) of the Spent Convictions Act 2009. Please include in your application any matters under section 13A(6) that may be relevant to your application. Section 13A is included at the back of this Form.							

Has an application	been made to exempt any of	the above spent con	victions in the p	receding 2 years?	Yes 🗌 No 🗌				
If yes, please provide the following details: The conviction or finding of guilt the application was in regard to:									
The application was	s made on the day of		20						
The application was	s refused on the day d	of	20						
Any further informa	tion the applicant considers i	relevant							
	Date			APPLICANT					
	Registry			Date					
Hearing details	Address			Time	am/pm				
	Telephone	Facsimile	Email Add	dress					
NOTICE TO APPL	ICANT	-							
If you have any tran be attached to the a	nscript or sentencing remarks	s made in connection	with the above of	conviction/s or find	lings these must				
	lagistrates Court Rules 1992 National Police Check proce								
You do not need to	attend the hearing unless yo	ou are notified to do so	o by the Registra	ar.					
NOTICE TO THE A	TTORNEY-GENERAL, COI	MMISSIONER OF PO	LICE AND DES						
	ene and request a hearing ir								
IMPORTANT NOTI	CE TO THE REGISTRAR								
	cation must be served on the pinted for hearing the applica		d the Commissi	oner of Police at le	ast 4 weeks				
	er application is made for the ⁻ must also be served with a tion.								
Where a qualified M days prior to the he	lagistrate requires the attend aring date.	dance of the applicant	, all potential pa	rties must be notif	ied at least 7				
Additional Detail	s of Exemption Applicat	lion							
Offence									
Offence (including t	he statutory provision of the	offence):							
Court name where the conviction was recorded or finding of guilt was made:									
Date the conviction	was recorded or finding of g	uilt was made:							
Penalty that was im	posed (if applicable):								
Date the conviction became spent (this date is the date the finding of guilt was made if the conviction was immediately spent pursuant to section 4(1a) of the <i>Spent Convictions Act 2009</i>):									
For the purpose/s of:									
working with, or	working with, or caring for, vulnerable people (sch 1, cl 7)								
activities associ	iated with a character test (s	ch 1, cl 8)							

Offence

Offence (including the statutory provision of the offence):

Court name where the conviction was recorded or finding of guilt was made:

Date the conviction was recorded or finding of guilt was made:

Penalty that was imposed (if applicable):

Date the conviction became spent (this date is the date the finding of guilt was made if the conviction was immediately spent pursuant to section 4(1a) of the *Spent Convictions Act 2009*):

For the purpose/s of:

working with, or caring for, vulnerable people (sch 1, cl 7)

activities associated with a character test (sch 1, cl 8)

Offence

Offence (including the statutory provision of the offence):

Court name where the conviction was recorded or finding of guilt was made:

Date the conviction was recorded or finding of guilt was made:

Penalty that was imposed (if applicable):

Date the conviction became spent (this date is the date the finding of guilt was made if the conviction was immediately spent pursuant to section 4(1a) of the *Spent Convictions Act 2009*):

For the purpose/s of:

working with, or caring for, vulnerable people (sch 1, cl 7)

activities associated with a character test (sch 1, cl 8)

Offence

Offence (including the statutory provision of the offence):

Court name where the conviction was recorded or finding of guilt was made:

Date the conviction was recorded or finding of guilt was made:

Penalty that was imposed (if applicable):

Date the conviction became spent (this date is the date the finding of guilt was made if the conviction was immediately spent pursuant to section 4(1a) of the *Spent Convictions Act 2009*):

For the purpose/s of:

working with, or caring for, vulnerable people (sch 1, cl 7)

activities associated with a character test (sch 1, cl 8)

Details of any further information that the applicant would like to submit in support of the application (circumstances and seriousness of offence, the circumstances of the applicant etc.)

The decision to make an order under section 13A of the Spent Convictions Act 2009 is at the discretion of the qualified magistrate. The matters that a qualified magistrate must have regard to when deciding whether to make an order are set out in section 13A(6) of the Spent Convictions Act 2009. Please include in your application any matters under section 13A(6) that may be relevant to your application.

RELE	VANT S	SECTIONS OF THE SPENT CONVICTIONS ACT 2009
8A—S	pent co	nviction for an eligible sex offence
(1)	A conv	riction for an eligible sex offence is spent if, on application by the convicted person in accordance with gulations, a qualified magistrate makes an order that the conviction is spent.
(2)		plication for an order under this section in respect of a conviction—
	. ,	may not be made until the completion of the qualification period for the conviction; and
	(D)	may not be made if a qualified magistrate has refused to make an order under this section in respect of the same conviction within the preceding 2 years.
(3)		plication under this section may not be made in respect of a conviction for an offence against the laws of er jurisdiction.
(4)	Scheo	lule 2 applies to an application under this section and to proceedings on an application.
(5)	subse	naking of an order under this section is at the discretion of the qualified magistrate and (subject to ction (6)) that discretion will be exercised having regard to—
	(a)	the nature, circumstances and seriousness of the offence; and
	(b)	if a victim impact statement was furnished to the sentencing court in connection with the sentencing of the applicant for the offence (and that statement is available to the qualified magistrate)—anything referred to in that statement; and
	(C)	any penalty imposed, and any other order or requirement made or imposed by a court, in relation to the offence; and
	(d)	the length of time since the conviction; and
	(e)	all the circumstances of the applicant, including the circumstances of the applicant at the time of the commission of the offence and at the time of the application and whether the applicant appears to have rehabilitated and to be of good character; and
	(f)	whether the spending of the conviction and the non-disclosure of the offence to other persons by operation of an order under this section might present a risk to the public (and, if so, the extent of that risk); and
	(g)	whether there is any other public interest served in not making the order; and
	(h)	any other matter considered relevant by the qualified magistrate.
(6)	withou	case of a designated sex-related offence, the qualified magistrate may make an order under this section t reference to any matters set out in subsection (5) if the qualified magistrate is satisfied— that the offence is a designated sex-related offence; and
	. ,	that the conduct constituting the offence has ceased, by operation of law, to be an offence.
13A—F	. ,	ons may not apply
(1)	A pers	son in relation to whom a conviction for an offence is spent may apply to a qualified magistrate for an that 1 or more of clauses 7 and 8 of Schedule 1 do not apply in relation to the offence.
(2)	An ap	plication under this section must be made in accordance with the regulations.
(3)	magis	plication for an order under this section in relation to an offence may not be made if a qualified trate has refused to make an order under this section in relation to the same offence within the ding 2 years.
(4)	anothe	plication under this section may not be made in respect of a conviction for an offence against the laws of er jurisdiction.
(5) (6)		lule 2 applies to an application under this section and to proceedings on an application. Naking of an order under this section is at the discretion of the qualified magistrate and that discretion will
		ercised having regard to—
	(a)	the nature, circumstances and seriousness of the offence; and
	(c)	in the case of an application that relates to clause 7 of Schedule 1—if the offence involved a vulnerable person or persons; and
	(d)	if a victim impact statement was furnished to the sentencing court in connection with the sentencing of the applicant for the offence (and that statement is available to the qualified magistrate)—anything referred to in that statement; and
	(e)	any penalty imposed, and any other order or requirement made or imposed by a court, in relation to the offence; and
	(f)	all the circumstances of the applicant, including the circumstances of the applicant at the time of the commission of the offence and at the time of the application and whether the applicant appears to have rehabilitized and to be of good character; and
	(g)	have rehabilitated and to be of good character; and whether the removal of the exclusion by operation of an order under this section might present a risk to children, vulnerable persons or the public more generally (and, if so, the extent of that risk); and
	(h)	whether there is any public interest served in not making the order; and
	(i)	any other matter considered relevant by the qualified magistrate.
(7)	()	der under this section will have effect according to its terms.
(8)		der under this section does not limit the operation of clause 9A of Schedule 1 in any respect.

									Form 111
SPENT CONVICTION ORDER and/or EXEMPTION ORDER Magistrates Court of South Australia www.courts.sa.gov.au Spent Convictions Act 2009 Section 8A and 13A					Court Use Date Filed:				
Registry					Act	ion No			
Address	Street				ohone		Facsii	mile	DX
Applicant	City/Town/Suburb	State	Postcod	e	Ema	il Address			
Full Name									
Address	Street				Telepho	one	Facsimil	e	DX
	City/Town/Suburb	State	Po	stcode		Email Address			
First offence Offence (inclu Court name w Date the conv Second offer Offence (inclu Court name w	's following conviction/s will be sp iding the statutory provision of the where the conviction was recorded riction was recorded: nce Iding the statutory provision of the where the conviction was recorded riction was recorded:	e offence): d: e offence):							
Details of Exemption Order The applicant's following spent conviction/s will be exempt: First offence Offence (including the statutory provision of the offence): Court: Date: For the purpose/s of: working with, or caring for, vulnerable people (sch 1, cl 7) activities associated with a character test (sch 1, cl 8)									
Second offence Offence (including the statutory provision of the offence): Court: Date: For the purpose/s of: working with, or caring for, vulnerable people (sch 1, cl 7) activities associated with a character test (sch 1, cl 8)									
Date MAGISTRATE									

Additional Details of Exemption Order
Offence
Offence (including the statutory provision of the offence):
Court:
Date:
For the purpose/s of:
working with, or caring for, vulnerable people (sch 1, cl 7)
activities associated with a character test (sch 1, cl 8)
Offence
Offence (including the statutory provision of the offence):
Court:
Date:
For the purpose/s of:
working with, or caring for, vulnerable people (sch 1, cl 7)
activities associated with a character test (sch 1, cl 8)
Offence
Offence (including the statutory provision of the offence):
Court:
Date:
For the purpose/s of:
working with, or caring for, vulnerable people (sch 1, cl 7)
activities associated with a character test (sch 1, cl 8)
Offence
Offence (including the statutory provision of the offence):
Court:
Date:
For the purpose/s of:
working with, or caring for, vulnerable people (sch 1, cl 7)
activities associated with a character test (sch 1, cl 8)
Offence
Offence (including the statutory provision of the offence):
Court:
Date:
For the purpose/s of:
working with, or caring for, vulnerable people (sch 1, cl 7)
activities associated with a character test (sch 1, cl 8)

CITY OF HOLDFAST BAY

ROADS (OPENING AND CLOSING) ACT 1991

Road Closure—Lynton Avenue and Lynmouth Avenue, North Brighton

NOTICE is hereby given, pursuant to Section 10 of the Roads (Opening and Closing) Act 1991 that the City of Holdfast Bay proposes to make a Road Process Order to close portion of the public road (Lynton Avenue) and portion of the public road (Lynmouth Avenue) more particularly delineated and lettered 'A' and 'B' respectively in PP 19/0052.

A copy of the plan and a statement of persons affected are available for public inspection at the offices of the Council at 24 Jetty Road, Brighton, and at the Surveyor-General's Office, Level 2, 101 Grenfell Street, Adelaide during normal working hours. The Preliminary Plan can also be viewed at www.sa.gov.au/roadsactproposals.

Any application for easement or objection must set out the full name, address and details of the submission and must be fully supported by reasons. The application for easement or objection must be made in writing to the Council at PO Box 19, Brighton SA 5048 WITHIN 28 DAYS OF THIS NOTICE and a copy must be forwarded to the Surveyor-General at GPO Box 1354, Adelaide SA 5001. Where a submission is made, the Council will give notification of a meeting at which time the matter will be considered.

Dated: 22 October 2019

ROBERTO BRIA Chief Executive Officer

CITY OF SALISBURY

Proposed Revocation of Classification as Community Land

NOTICE is hereby given, pursuant to Section 194 (2) (b) of the Local Government Act 1999, that the City of Salisbury is considering the revocation of the community land classification of the following land:

 Allotment 8 in Deposited Plan 34655, known as Dry Creek Linear Park (technology Park), Third Avenue Mawson Lakes as described in Certificate of Title Volume 5097 Folio 705.

Council has prepared a report on this proposal pursuant to Section 194 (2) (a) of the Act which is available for inspection at Council's Office, 34 Church Street, Salisbury during normal business hours.

Council invites written submissions on these proposals within 21 days of this notice and must be addressed to: Chief Executive Officer, City of Salisbury, PO Box 8, SALISBURY SA 5108.

Due to the Christmas period the Council will consider all submissions containing objections received by Friday 17 January 2020.

A request for a copy of the plan, and any enquiries relating to the proposal may be directed to Tim Starr on 8406 8577. Dated: 11 December 2019

baled. 11 December 2019

JOHN HARRY Chief Executive Officer

TOWN OF GAWLER

Exclusion of Community Land

NOTICE is hereby given that council, at its meeting of 26 September 2017 carried the following resolution:

Pursuant to section 193 (4a) of the Local Government Act 1999, resolve to exclude the portions A, B, C and D as delineated and marked in Preliminary Plan 13/0022, Krieg Road and Edwards Crescent, Evanston Park as Community Land, having concluded its public consultation process.

Dated: 12 December 2019

H. INAT Chief Executive Officer

DISTRICT COUNCIL OF KIMBA

LIQUOR LICENSING (DRY AREAS) NOTICE 2019

Under Section 131(1a) of the Liquor Licensing Act 1997

1—Short title

This notice may be cited as the Liquor Licensing (Dry Areas) Notice 2019.

2—Commencement

This notice comes into operation on 31 December 2019.

3—Interpretation

(1) In this notice—

principal notice means the *Liquor Licensing (Dry Areas) Notice 2015* published in the Gazette on 5.1.15, as in force from time to time.

(2) Clause 3 of the principal notice applies to this notice as if it were the principal notice.

-Consumption etc of liquor prohibited in dry areas

- (1) Pursuant to Section 131 of the Act, the consumption and possession of liquor in the area described in the Schedule is prohibited in accordance with the provisions of the Schedule.
- (2) The prohibition has effect during the periods specified in the Schedule.
- (3) The prohibition does not extend to private land in the area described in the Schedule.
- (4) Unless the contrary intention appears, the prohibition of the possession of liquor in the area does not extend to—
 - (a) a person who is genuinely passing through the area if—
 - (i) the liquor is in the original container in which it was purchased from licensed premises; and

- (ii) the container has not been opened; or
- (b) a person who has possession of the liquor in the course of carrying on a business or in the course of his or her employment by another person in the course of carrying on a business; or
- (c) a person who is permanently or temporarily residing at premises within the area or on the boundary of the area and who enters the area solely for the purpose of passing through it to enter those premises or who enters the area from those premises for the purpose of leaving the area.

Schedule—Kimba Area 1

1-Extent of prohibition

The consumption of liquor is prohibited and the possession of liquor is prohibited.

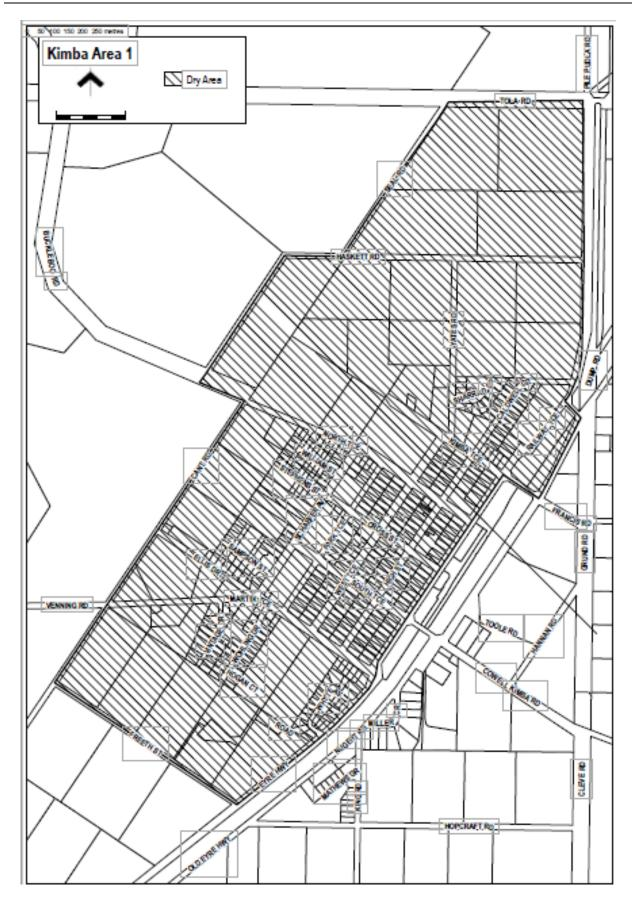
2—Period of prohibition

From 9pm on 31 December 2019 until 8am 1 January 2020.

3-Description of area

Kimba Area 1

The area in and adjacent to Kimba bounded as follows: commencing at the point at which the prolongation in a straight line of the eastern boundary of Railway Terrace intersects the northern boundary of Tola Road, then westerly along the northern boundary of Tola Road to the point at which it is intersected by the prolongation in a straight line of the north-western boundary of Seal Road, then south-westerly along that prolongation and boundary of Seal Road to the north-western boundary, to the south-westerly along that boundary of Haskett Road, and the prolongation in a straight line of that boundary, to the southern boundary of Buckleboo Road, then south-easterly along that boundary of Faskett Road, and the prolongation in a straight line of the north-western boundary of Cant Road, then south-westerly along that boundary of Faskett Road, then south-easterly along that boundary of Faskett Road, then south-easterly along that prolongation in a straight line of the south-western boundary of Freeth Road, then south-easterly along that prolongation in a straight line of the south-western boundary of Fereth Road, then south-easterly along that boundary of Eyre Highway, to the south-eastern boundary of Eyre Highway to the south-easterly along the south-eastern boundary of Railway Terrace to the south-western boundary of Kimba Terrace, then generally north-easterly along that boundary of Eyre Highway to the south-easterly along that boundary of Eyre Highway to the south-easterly along that boundary of Eyre Highway to the south-easterly along that boundary of Eyre Highway to the south-easterly along that boundary of Eyre Highway, then generally north-easterly along that boundary of Eyre Highway to the south-easterly along that boundary of Eyre Highway to the south-easterly along that boundary of Eyre Highway to the south-easterly along that boundary of Eyre Highway to the south-easterly along that boundary of Eyre Highway to the south-easterly along that boundary of Eyre Highway to the south-easterly along that boundar



Dated: 13 November 2019

DEBRA LARWOOD Chief Executive Officer

DISTRICT COUNCIL OF LOWER EYRE PENINSULA

LIQUOR LICENSING (DRY AREAS) NOTICE 2019

Under Section 131(1a) of the Liquor Licensing Act 1997

1 – Short title

(4)

This notice may be cited as the Liquor Licensing (Dry Areas) Notice 2019.

2 - Commencement

This notice comes into operation on 31 December 2019.

3-Interpretation

(1) In this notice-

principal notice means the Liquor Licensing (Dry Areas) Notice 2015 published in the Gazette on 5.1.15, as in force from time to time.

(2) Clause 3 of the principal notice applies to this notice as if it were the principal notice.

4 - Consumption etc of liquor prohibited in dry areas

- (1) Pursuant to section 131 of the Act, the consumption and possession of liquor in the area described in the Schedule is prohibited in accordance with the provisions of the Schedule.
- (2) The prohibition has effect during the periods specified in the Schedule. The prohibition does not extend to private land in the area described in the Schedule.
- (3) The prohibition does not extend to private land in the area described in the Schedule.
 - Unless the contrary intention appears, the prohibition of the possession of liquor in the area does not extend to—
 - (a) a person who is genuinely passing through the area if -
 - (i) the liquor is in the original container in which it was purchased from licensed premises; and
 - (ii) the contained has not been opened; or
 - (b) a person who has possession of the liquor in the course of carrying on a business or in the course of his or her employment by another person in the course of carrying on a business; or
 - (c) a person who is permanently or temporarily residing at premises within the area or on the boundary of the area and who enters the area solely for the purpose of passing through it to enter those premises or who enters the area from those premises for the purpose of leaving the area

Schedule – Coffin Bay Area 1

1 – Extent of prohibition

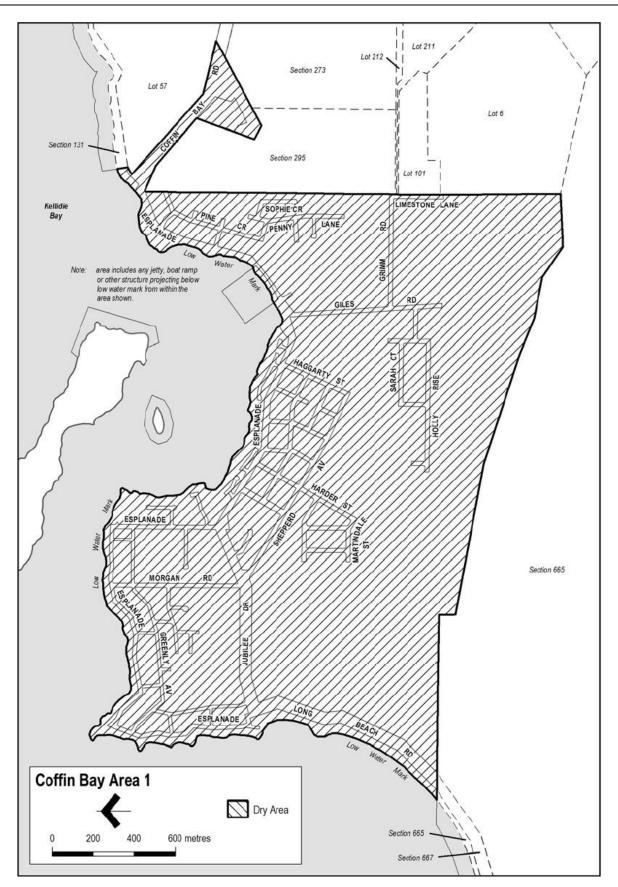
The consumption of liquor is prohibited and the possession of liquor is prohibited.

2 - Period of prohibition

From 9pm on 31 December 2019 to 8am on 1 January 2020.

3 – Description of area

The public area in and adjacent to the town of Coffin Bay bounded as follows: commencing at the point at which the prolongation in a straight line of the northern boundary of Section 665 Hd of Lake Wangary intersects the low water mark of Coffin Bay, then generally northerly, easterly, southerly, south-easterly and north-easterly along the low water mark to the point at which it is intersected by the prolongation in a straight line of the western boundary of Section 131 Hd of Lake Wangary, then southerly along that prolongation and boundary of Section 131 to the northern boundary of Lot 57 DP 54186, then generally south-westerly and south-easterly along the northern and south- western boundary of Lot 57 to the point at which the south-western boundary is intersected by the prolongation in a straight line of the north-western boundary of Section 273 to the point at which it meets the eastern boundary of Section 295 Hd of Lake Wangary, then south-westerly along the northern boundaries of Section 295 to the western boundary of the Section, then southerly along the northern boundaries of Section 295, Lots 212 and 211 of DP 71703, Lot 101 of DP 56785 and Lot 6 DP 25759 to the northern boundary of that Section to the point at which it meets the eastern boundary of that Section to the point at which it meets the eastern boundary of that Section to the point at which it meets the eastern boundary of Section 665 Hd of Lake Wangary, then generally westerly, north-westerly, north-easterly and westerly along the northern boundary of Section 295, Lots 212 and 211 of DP 71703, Lot 101 of DP 56785 and Lot 6 DP 25759 to the northern boundary of that Section to the point at which it meets the eastern boundary of Section 665 Hd of Lake Wangary, then southary of Section 667 Hd of Lake Wangary and the prolongation in a straight line of the northern boundary of Section 665 Hd of Lake Wangary and the prolongation in a straight line of the northern boundary of Section 665 Hd of Lake Wangary and the prolongation in a straight line of



Dated: 12 December 2019

RODNEY PEARSON Chief Executive Officer

DISTRICT COUNCIL OF LOWER EYRE PENINSULA

LIQUOR LICENSING (DRY AREAS) NOTICE 2019

Under Section 131(1a) of the Liquor Licensing Act 1997

1 – Short title

This notice may be cited as the Liquor Licensing (Dry Areas) Notice 2019.

2 – Commencement

This notice comes into operation on 31 December 2019.

3 – Interpretation

(1) In this notice-

principal notice means the Liquor Licensing (Dry Areas) Notice 2015 published in the Gazette on 5.1.15, as in force from time to time.

(2) Clause 3 of the principal notice applies to this notice as if it were the principal notice.

4 - Consumption etc of liquor prohibited in dry areas

- (1) Pursuant to section 131 of the Act, the consumption and possession of liquor in the area described in the Schedule is prohibited in accordance with the provisions of the Schedule.
- (2) The prohibition has effect during the periods specified in the Schedule.
- (3) The prohibition does not extend to private land in the area described in the Schedule.
- (4) Unless the contrary intention appears, the prohibition of the possession of liquor in the area does not extend to—
 - (a) a person who is genuinely passing through the area if -
 - (i) the liquor is in the original container in which it was purchased from licensed premises; and
 - (ii) the contained has not been opened; or
 - (b) a person who has possession of the liquor in the course of carrying on a business or in the course of his or her employment by another person in the course of carrying on a business; or
 - (c) a person who is permanently or temporarily residing at premises within the area or on the boundary of the area and who enters the area solely for the purpose of passing through it to enter those premises or who enters the area from those premises for the purpose of leaving the area.

Schedule – Cummins Area 1

1 – Extent of prohibition

The consumption of liquor is prohibited and the possession of liquor is prohibited.

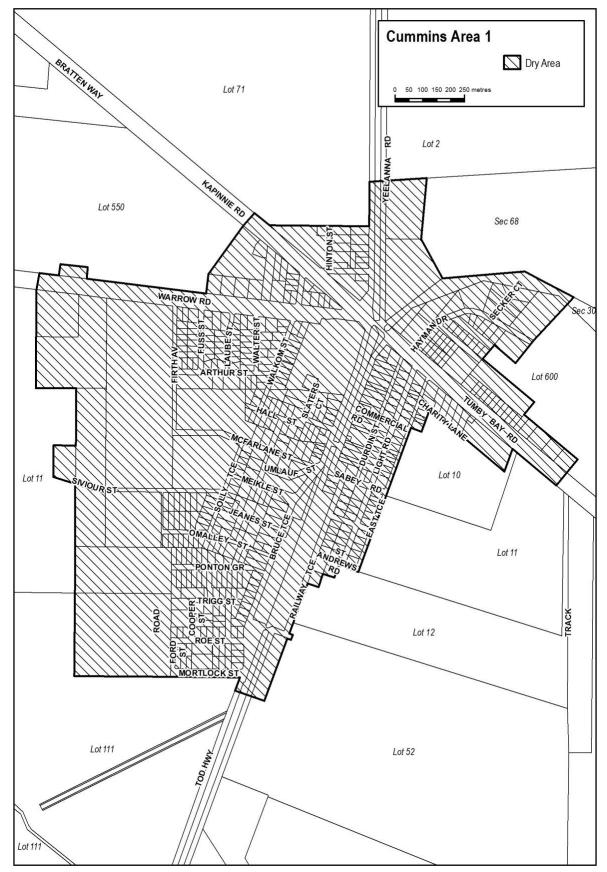
2 - Period of prohibition

From 9pm on 31 December 2019 to 8am on 1 January 2020.

3 - Description of area

The public area in Cummins bounded as follows:

All in the Hundred of Cummins and within an area as defined as commencing at northwest corner of Allotment 99 in FP 180131 and extending northwards in line with the western boundary of this allotment to a point on the northern boundary of Warrow Road, then heading eastwards and following the boundary of Allotment 550 in DP 66791 until the north corner of Allotment 22 in DP 79231, then heading eastwards across Bratten Way to follow the southern boundary, then the eastern boundary of Allotment 71 in DP 94689 to a point in line with the northern boundary of Section 80, then heading eastwards across the Tod Highway to follow northern and then eastern boundary of Section 80, then heading roughly southeast to the nearest corner of Section 30, then heading eastwards along the northern boundary of Section 30 until reaching a point in line with the northeast corner of Allotment 601 in DP 87427, then heading southwest and following the boundary of Tumby Bay Road in line with the southeast boundary of Allotment 24 in DP 50626, then heading northwest and following the southern boundary of Bratten Way up to the northwest corner of Allotment 149 in FP 180181 and then following, in a southerly direction the western boundary of Allotments 10, 11 and 12 in DP 95966 and Allotment 52 in DP 53199 until the southern boundary of the Tod Highway, then heading north and following the boundary of Allotment 111 in DP 67442 until, and then following the eastern boundary of Allotment 111 in DP 85166 until the commencement point being the northwest corner of Allotment 99 in FP 180131.



Dated: 12 December 2019

RODNEY PEARSON Chief Executive Officer

RENMARK PARINGA COUNCIL

ROADS (OPENING AND CLOSING) ACT 1991

Road Closing—Government Road, Renmark West

In accordance with Section 10 of the Roads (Opening and Closing) Act 1991, notice is hereby given that The Renmark Paringa Council proposes to make a Road Process Order to close and sell to the adjoining land owner a portion of Government Road adjoining allotment 424 in F177630 shown marked 'A' on Preliminary Plan 19/0050.

A preliminary plan of the proposal, and a statement, are available for public inspection at the Renmark Paringa Council office at 61 Eighteenth Street, Renmark or at the Office of the Surveyor-General, Level 2, 101 Grenfell Street Adelaide, during normal office hours. The Preliminary Plan can also be viewed at <u>http://www.sa.gov.au/roadsactproposals</u>.

Any person may object to the proposal (and any adjoining landowner or other person substantially affected by the proposed road closure may apply for an easement relative to the closure). Such objection (or application for an easement) must be made in writing to the Renmark Paringa Council, PO Box 730, Renmark, SA 5341, within 28 days of the date of this notice. If a submission is made, the council is required to give notice of a time and place at which a meeting will be held to consider the matter, so that the person making the submission (or a representative) may attend to support the submission, if desired.

Any submission must set out the full name and address of the person making the submission and must be fully supported by reasons (and any application for the grant of an easement must give full particulars of the nature and location of the easement and, where made by a person as the owner of adjoining or nearby land, specify the land to which the easement is to be annexed). A copy of the submission must be forwarded to the Office of the Surveyor-General at Level 2, 101 Grenfell Street Adelaide, or GPO Box 1354, Adelaide, SA 5001.

Dated: 12 December 2019

PP 19/0050

M. BELL Chief Executive Officer

NATIONAL ELECTRICITY LAW

The Australian Energy Market Commission (AEMC) gives notice under the National Electricity Law as follows:

Under s 99, the making of a draft determination on the *Short term forward market proposal* (Ref. ERC0259). Requests for a pre-determination hearing must be received by **19 December 2019**. Submissions must be received by **6 February 2020**.

Submissions can be made via the AEMC's website. Before making a submission, please review the AEMC's privacy statement on its website. Submissions should be made in accordance with the AEMC's *Guidelines for making written submissions on Rule change proposals*. The AEMC publishes all submissions on its website, subject to confidentiality.

Written requests should be sent to <u>submissions@aemc.gov.au</u> and cite the reference in the title. Before sending a request, please review the AEMC's privacy statement on its website.

Documents referred to above are available on the AEMC's website and are available for inspection at the AEMC's office.

Australian Energy Market Commission

Level 6, 201 Elizabeth Street Sydney NSW 2000 Telephone: (02) 8296 7800 www.aemc.gov.au

Dated: 12 December 2019

TRUSTEE ACT 1936

PUBLIC TRUSTEE

Estates of Deceased Persons

In the matter of the estates of the undermentioned deceased persons:

JONES Murray Russell late of 4 Gibb Road Aldgate of no occupation who died 07 March 2018 NIKOLIC Andriana late of 740 Torrens Road Rosewater of no occupation who died 28 October 2018 SUMMERS Audrey Jean late of 1 French Place North Haven of no occupation who died 30 August 2019 THOMPSON Philip John late of 381 Coast Road Moonta Bay of no occupation who died 22 September 2017 WADE Gordon Clifton late of 12 May Street Wallaroo Retired Driver who died 29 September 2019

Notice is hereby given pursuant to the Trustee Act 1936, the Inheritance (Family Provision) Act 1972 and the Family Relationships Act 1975 that all creditors, beneficiaries, and other persons having claims against the said estates are required to send, in writing, to the office of Public Trustee at GPO Box 1338, Adelaide, 5001, full particulars and proof of such claims, on or before the 10 January 2020 otherwise they will be excluded from the distribution of the said estate; and notice is also hereby given that all persons indebted to the said estates are required to pay the amount of their debts to the Public Trustee or proceedings will be taken for the recovery thereof; and all persons having any property belonging to the said estates are forthwith to deliver same to the Public Trustee.

Dated: 12 December 2019

N S RANTANEN Acting Public Trustee

UNCLAIMED MONEYS ACT 1891

Register of Unclaimed Moneys held by Energy Australia for the years 2011–2013

	Name and Address of Owner	Amount \$	Description of Unclaimed Money	Date
Adams, Leanne	St Morris, SA 5068	15.93	8301771876	31.1.2013
Adey, Sara	Highbury, SA 5089	16.17	1832556752	23.2.2013
Alexander, Ben	Somerton Park, SA 5044	11.79	1842418203	9.10.2012
Alexopoulos, Haralambis	Mitchell Park, SA 5043	10.09	9051477742	9.11.2012

	Name and Address of Owr	ier	Amount \$	Description of Unclaimed Money	Date
Allen, Stephen		am, SA 5262	18.73	9366385456	4.4.2012
Alm, Christopher		hfield, SA 5114	12.71	2926579790	11.1.2012
Almond, Robert Charles		Vincent, SA 5581 ington, SA 5013	10.62 14.47	0702676538 6052746266	4.10.2012 4.10.2012
Amanatidis, Harry Amoy, Daniel Thomas		lowie, SA 5108	14.47	1953162248	4.10.2012
Anderson, Brian		aphore South, SA 5019	15.25	4725329472	1.31.2013
Anderson, Pamela Joy		ey Park, SA 5008	19.28	6746037711	5.4.2012
Annamalai, Shanthini		den Park, SA 5010	13.51	4262103944	6.1.2012
Annetts, Nicole		no Para West, SA 5115	12.55	0342786674	3.2.2012
Antonelli, Lucia		orville, SA 5073	17.55	0744209466	4.10.2012
Di Fede, Arthur	New	ton, SA 5074	16.24	6569558138	5.8.2012
Asudiya, Lenet		s Plains, SA 5086	11.08	3205001623	26.1.2013
Ault, Michael Robert		ella, SA 5161	18.47	0362469860	3.5.2012
Azzopardi, Yev		ırn, SA 5451	10.32	3172997910	9.10.2012
Babi, Susan		bury North, SA 5092	19.67	5023316430	31.1.2013
Baehnisch, Audrey		bury North, SA 5108	10.20	2970309664	4.10.2012
Bailey, Kenneth		Hills, SA 5096	16.92	9570687002	4.10.2012
Bain, Candy Baker, Sonia		ord Rise, SA 5169 nga Beach, SA 5173	13.48 15.93	3970777672 1139588026	4.10.2012 4.10.2012
Bangar, Ashok Kumar		bect, SA 5082	17.63	7897398088	12.2.2013
Barker, Lynette Robyn		sop, SA 5344	20.00	5748614906	4.12.2013
Barlow, Peter		na, SA 5169	10.15	6015749702	3.12.2012
Barnes, Nicole Marie		worthy, SA 5371	14.36	9246854328	29.1.2012
Barnett, Darren		foyle Park, SA 5159	18.00	5558852152	8.9.2012
Barnett, Peter		foyle Park, SA 5159	10.07	1248559256	4.10.2012
Bartlett, Eilen		tham, SA 5163	13.97	9808846360	4.10.2012
Bartlett, Dianna		pbelltown, SA 5074	10.86	6694555773	31.1.2013
Baumgurtel, Zoee		ews Farm, SA 5114	17.64	2738216877	11.9.2012
Bayne, A35 Mollie		beth North, SA 5113	10.09	7434903328	11.1.2012
Beaton, Tasman	Blak	eview, SA 5114	14.63	8688104699	16.2.2013
Beecken, Adam	Ingle	Farm, SA 5098	11.31	3293937437	6.1.2012
Behn, Ervyn		leworth, SA 5413	10.24	2725233160	4.10.2012
Benson, Grahame	Mor	phett Vale, SA 5162	15.48	9077910090	7.5.2012
Bertram, John		adale, SA 5046	10.40	5114574599	31.1.2013
Betts, Eileen		ate, SA 5154	19.06	4441864900	9.11.2012
Bielby, David		bury Downs, SA 5108	10.55	3037878513	7.12.2012
Biggins, David		rama, SA 5041	13.36	1929121994	4.10.2012
Birbeck, John Bishop, Rachel		e Park, SA 5010	15.46 14.34	5934008642	4.10.2012 7.12.2012
Black, Suzette		ston, SA 5116 bury North, SA 5092	14.34	$1226028480 \\ 0547827888$	4.10.2012
Blair, Christian		stville, SA 5035	19.86	2606834417	4.2.2012
Blake, Julianne		Beach, SA 5024	12.05	7236543932	4.10.2012
Bockmann, Robert		pton Park, SA 5038	15.77	1173093684	9.11.2012
Bonnici, Suzzanne		ey Beach, SA 5022	12.67	6324161938	9.11.2012
Bradshaw, Timothy		dena, SA 5042	15.24	4684534784	4.10.2012
Braggs, Michael	Nort	h Adelaide, SA 5006	19.60	8040484488	10.2.2012
Brandon, Larry	Reyr	ella, SA 5161	10.00	0583775546	9.7.2012
Brazzalotto, Lisa		han Park, SA 5025	20.00	5589412295	8.7.2012
Brill, Helen		low Park, SA 5158	10.59	9302824926	4.10.2012
Broekhoven, Adrianus		nt Gambier, SA 5290	11.35	0111216440	4.10.2012
Brooks, Michael		bury East, SA 5109	12.50	4904483710	4.10.2012
Brougham, Maureen		Lincoln, SA 5606	10.33	3203676502	8.10.2012
Brown, Jenna Brown, Aaron		ill, SA 5072	17.43	2141214673	8.7.2012
Brown, Shane		Hills West, SA 5096 stie Downs, SA 5164	14.72 13.29	9034507402 7221083003	4.10.2012 4.5.2012
Brown, Todd		bury East, SA 5109	15.29	9301243769	31.1.2013
Bryson, A and S		coorte, SA 5271	11.17	7392535006	9.10.2012
Buck, Tania		staff Hill, SA 5159	19.33	2058141126	29.1.2012
Buckley, Lisa		loch, SA 5351	11.06	2655941310	4.10.2012
Bugg, Trudy		nga Beach, SA 5173	11.15	5420523324	4.10.2012
Bunge, Olif		en Grove, SA 5125	19.16	5385956470	12.12.2012
Burfitt, Rebecca		dore, SA 5037	12.50	8234197759	3.8.2012
Burgees, Shaneen		aka, SA 5095	12.08	2372534333	4.2.2013
Burgess, Linda Foster		Noarlunga, SA 5168	15.37	0386787750	4.10.2012
Byrne, Stuart	Way	ville, SĂ 5034	13.63	5961773096	4.10.2012
Cahill, Phillip	West	Lakes Shore, SA 5020	10.30	3989114010	3.9.2012
Callahan, Benedict		sties Beach, SA 5165	12.06	2041802655	4.2.2013
Calvaresi, Maria		de, SA 5070	12.25	2489101298	4.10.2012
Cameron, Elizabeth		owie, SA 5108	16.36	3225668252	4.10.2012
Campbell, Bethany		elg North, SA 5045	15.53	9640399193	9.10.2012
Campbell, Karen		, ŠA 5047	11.79	2624125254	4.10.2012
Carr, Stephen		sfield Park, SA 5012	19.48	6572578292	5.11.2012
Cavill, Frances Mary		oren Park, SA 5113	20.00	3555673574	12.10.2012
Chambers, Colin		stie Downs, SA 5164	10.31	1863098879	15.1.2013
Chambers, Lisa		am, SA 5024	11.33	7765439567	9.11.2012
Chau, Van Na		dville Gardens, SA 5012	10.70	5410808291	10.2.2012
Chenoweth, Effie		bury North, SA 5108	10.00	4561582552	4.10.2012
			10.00		
Chesters, Ruth Chow, Yuk		Park, SA 5158 ton, SA 5074	18.39 10.71	1322521526 8981626278	4.10.2012 9.10.2012

	Name and Address of Owner	Amount \$	Description of Unclaimed Money	Date
Christophoulos, George	Greenacres, SA 5086	12.32	6975744388	3.7.2012
Churcher, Charmaine	Para Hills, SA 5096	14.11	7429190609	12.6.2012
Cinzah, Zonun	Croydon Park, SA 5008	10.14	2144244030	9.1.2013
Ciotti, Amanda Cirocco, Francesco	Paralowie, SA 5108 Magill, SA 5072	18.15 17.92	0089407996 5587786056	3.12.2012 4.10.2012
Claessen, Radley	Athelstone, SA 5072	13.95	0716060603	31.1.2013
Clapp, Margaret	Tarcowie, SA 5431	19.57	9790279110	9.10.2012
Clark, Fabien	Aldinga Beach, SA 5173	14.75	2568276174	7.2.2012
Clarke, John	Whyalla Stuart, SA 5608	19.86	9958081662	4.2.2013
Clover, Sylvia	Northfield, SA 5085	13.99	9235382246	8.1.2013
Cochinos, John Cockburn, Wayne	Park Holme, SA 5043 Kadina, SA 5554	10.99 18.38	5539066237 0155695712	5.10.2012 3.1.2012
Coleman, Adam	Salisbury East, SA 5109	17.42	7895915640	4.10.2012
Colville, Shirley	Parafield Gardens, SA 5107	14.66	0040806964	4.10.2012
Connolly, Paul	O'Sullivan Beach, SA 5166	17.77	4089871600	4.10.2012
Contibas, Julie	Exeter, SA 5019	16.27	8540781412	4.10.2012
Cooper, Barrie	Kensington Gardens, SA 5068	17.97	5501839458	4.10.2012
Corbin, David Cox, Matthew	Marden, SA 5070 Adelaide, SA 5000	11.74 10.13	4421512212 7246767980	19.2.2013 8.2.2012
Craft, Elizabeth	Glengowrie, SA 5000	10.13	1886692689	10.11.2011
Craft, Elizabeth	Glengowrie, SA 5044	16.50	5963116580	4.10.2012
Crutchett, John	Evanston Gardens, SA 5116	13.73	9608328860	10.3.2012
Crute, Gregory	Mount Gambier, SA 5290	11.87	4399855892	6.7.2012
Cummings, Marjorie	Royal Park, SA 5014	12.52	0067463834	9.10.2012
Cunningham, Bruce	Davoren Park, SA 5113	10.96	4804141012	8.10.2012
Dancer, Victoria	Norwood, SA 5067	19.49	5021714364 7622291152	9.10.2012
Dao, Thi Darcy, Henri	Brahma Lodge, SA 5109 West Lakes, SA 5021	12.16 14.36	4827972902	4.10.2012 4.10.2012
Dart, Michael Paul	Christie Downs, SA 5164	12.98	1497154593	4.2.2013
Darzins, Stephen	Mawson Lakes, SA 5095	13.92	6787593070	4.4.2012
Davenport, Simon	Wynn Vale, SA 5127	14.59	2469205655	31.1.2013
Davenport, Ann	Wynn Vale, SA 5127	12.77	6958080058	16.1.2013
Davey, Hayley	Trinity Gardens, SA 5068	12.78	0799470235	9.12.2012
Davidson, Alan Davies, Brenda	Paralowie, SA 5108 Elizabeth Vale, SA 5112	19.34 11.18	$0176874252 \\ 4419914246$	4.10.2012 4.10.2012
Davies, Melissa	Mil Lel, SA 5291	13.23	4035857776	4.5.2012
Day, Barbara E	Mitchell Park, SA 5043	17.04	4205301846	11.7.2012
Dayman, Annette Elizabeth		13.37	5708650972	4.10.2012
Degner, Rudolph	Noarlunga Downs, SA 5168	12.19	2675642722	4.10.2012
Dening, Kay	Paralowie, SA 5108	13.68	6004364898	29.1.2013
Di Raimondo, Barbara Diamond Hair and Beauty	Woodville North, SA 5012 Salisbury North, SA 5108	16.28 10.00	3603211193 7586406849	$10.9.2012 \\ 6.7.2012$
Dobak, Adrienne	Underdale, SA 5032	13.85	9361595172	12.7.2012
Dodd, Sean	Modbury North, SA 5092	10.14	1491189206	5.7.2012
Doherty, Carole	Woodcroft, SA 5162	18.24	2376700540	4.10.2012
Douglas, Gavin R	Hope Valley, SA 5090	11.00	0198527116	8.1.2012
Douglass, Jocelyn	North Brighton, SA 5048	14.69	4621373294	4.10.2012
Downes, Gareth Draper, Peter	Andrews Farm, SA 5114 Victor Harbor, SA 5211	15.65 11.90	8057197825 1862669868	15.1.2013 9.10.2012
Dunford, David	Hallett Cove, SA 5158	16.09	9574071088	9.11.2012
Dunne, Barbara	Huntfield Heights, SA 5163	16.39	6710342110	4.4.2012
Edwards, Julie	Warradale, SA 5046	11.19	6625747684	7.5.2012
Eichner, Kylie	Napperby, SA 5540	18.09	0587520796	8.1.2012
Eliseo, Domenico	Payneham, SA 5070	17.77	9191595496	4.10.2012
Elsayed, Samar Erzikoff, Natalie	Greenwith, SA 5125 Pennington, SA 5013	15.46 15.28	8308428317	23.1.2013
Ey, Jonothan	Redwood Park, SA 5097	14.69	5519936766 9796953772	9.11.2012 10.10.2012
Faisal, Saleema	Hampstead Gardens, SA 5086	11.11	0153039209	4.2.2013
Ferguson, Don	Findon, SA 5023	16.64	9877626499	8.9.2012
Ferguson, William	Port Lincoln, SA 5606	17.69	6077674180	4.10.2012
Fernandez, Simone	Port Adelaide, SA 5015	13.97	4650306708	19.2.2013
Fiala, Domanica	Clovelly Park, SA 5042	17.03	4723144890	4.4.2012
Fidge, Skye Fitzpatrick, Jake	Pooraka, SA 5095 Klemzig, SA 5087	14.29 15.32	4742562115 6457226557	6.7.2012 31.1.2013
Fletcher. Rebecca	Aberfoyle Park, SA 5159	16.12	0923529954	4.10.2012
Francis, Katherine	Davoren Park, SA 5113	10.55	2585313452	7.3.2012
Freer, Lynne	Surrey Downs, SA 5126	16.61	4139049950	9.10.2012
Fuller, Stephen	Reynella, SA 5161	15.55	6902815384	9.11.2012
Fulton, David McFarlane	Smithfield, SA 5114	12.77	1586619118	4.10.2012
Galanopoulos, Nektarios	Parkside, SA 5063 Salishury North, SA 5108	12.16	3521742768	9.10.2012
Galloway, Danielle Galwey, Dianne	Salisbury North, SA 5108 Pennington, SA 5013	17.71 14.31	1589273145 5748375008	4.10.2012 4.10.2012
Gancarz, Dorota	Blair Athol, SA 5084	11.02	9843948927	10.4.2012
Garcia, Jose	Salisbury North, SA 5108	11.11	0332392152	4.10.2012
Garner, Clare	Victor Harbor, SA 5211	12.13	1358761428	4.10.2012
Garry, Marjorie	West Lakes, SA 5021	14.39	9796854606	4.10.2012
Gates, Katherine	Edwardstown, SA 5039	12.29	1916149260	8.2.2012
Salter, G B and J V Gemmell, Annelese	BLANCHETOWN, SA 5357 Woodville West, SA 5011	11.85 13.17	6719461656 0904006066	16.2.2013 4.10.2012
Semmen, Annetese	Woodvine West, SA JUIT	13.17	0204000000	7.10.2012

Jeffries, Ann Jenkins, Belinda

Jenkins, Allan

Jenkins, Ryan

Johnson, Heath

Jolly, Sereyna

Jones, Aaron

Jones, Chris

Jones, Craig

Johnson, William

Jonassen, Öystein

Jones, Michael S

Jarmyn, Geraldine

Jeffery, Gwendoline

Jenkins, Warren Edward

Name and A	Address of Owner	Amount \$	Description of Unclaimed Money	Date
Geszner, Steven	Parafield Gardens, SA 5107	11.94	6747438131	7.2.2012
Giannopoulos, Jim	Andrews Farm, SA 5114	12.44	1135545946	4.10.2012
Gibbons, Annette	Croydon, SA 5008	12.80	1475175854	3.6.201
Giles, Peter	Burton, SA 5110	12.67	0617840836	9.10.2012
Gillies, Adrian	Ashton, SA 5137	14.51	6287447554	10.4.201
Gillings, Luke	Clovelly Park, SA 5042	16.85	8064784288	4.10.201
Gitsham, Claire	North Adelaide, SA 5006	12.58	4841593010	9.10.201
Glastonbury, Brian	Peterborough, SA 5422	11.20	6954308896	4.10.201
Gnawali, Tribhuvan	Prospect, SA 5082	15.95	0885829644	5.4.201
Goldfinch, Jason	Smithfield, SA 5114	19.95	5544183008	9.11.201
Goodman, Anita	Salisbury North, SA 5108	19.23	5695487962	11.10.201
Goodman, David	Willaston, SA 5118	10.76	8383900488	9.11.201
Gough, Adam Walter	Christie Downs, SA 5164	20.00	4586660593	8.2.201
Gower, Philippa	North Brighton, SA 5048	13.04	6292880674	9.10.201
Greenwood, Shane	Salisbury, SA 5108	20.00	7204707280	7.2.201
Grove, Colin	Dover Gardens, SA 5048	10.57	2034298642	4.10.2012
Grzybala, Jillian	Littlehampton, SA 5250	15.58	9220220504	4.10.2012
Guest, Jillian	North Haven, SA 5018	16.71	8435994854	4.10.2012
Gutte, Renee	Crystal Brook, SA 5523	13.52	3585526778	6.7.2012
Hack, Donald	Aldgate, SA 5154	12.06	0667924394	8.1.2012
Hadeler, Wilfred (Will)	Marden, SA 5070	12.52	1358260830	5.10.2012
Hagias, Ekaterini (Nina)	Marleston, SA 5033	11.09	7376266670	19.2.2013
Halliday, Ashley	Mile End, SA 5031	11.56	3145305380	8.11.2012
Halliday, Sean	Clovelly Park, SA 5042	12.27	0548569398	4.10.2012
Hams, Sally	Flagstaff Hill, SA 5159	15.51	2302153938	9.12.2012
Hannan, Peter	Seaview Downs, SA 5049	13.23	5769317184	29.1.2013
Harrington-Green, David	Beachport, SA 5280	14.40	0667898364	9.10.2012
Harrison, Tahlia	Woodside, SA 5244	15.11	1984580892	10.1.2013
Harrison, John	Paralowie, SA 5108	17.91	0287812195	4.5.2012
Harrison, Robyn D	Queenstown, SA 5014	10.64	6929523106	4.10.2012
Harriss, Kendall	Seaton, SA 5023	17.81	1626362356	4.10.2012
Hart, Roger	Salisbury East, SA 5109	17.66	8877107046	4.10.2012
Hartley, Alice	Wynn Vale, SA 5127	10.62	1981379924	4.10.2012
Harvey, Brian	Port Lincoln, SA 5606	15.32	8615469854	4.10.2012
Haseldine, Elisabeth	Parafield Gardens, SA 5107	11.94	8181229022	4.10.2012
Hashemi, Sayed	Campbelltown, SA 5074	18.25	5990179557	9.2.2013
Hayes, Stef	Wynn Vale, SA 5127	12.56	2865364826	10.11.2012
Hayes, Sean	Morphett Vale, SA 5162	15.90	9029880261	5.9.2012
Hendry, Debra	Morphett Vale, SA 5162	17.89	1007853346	4.10.2012
Henke, Donna	O'Sullivan Beach, SA 5166	15.76	8488490138	7.11.2012
Henningsen, Jeffreyne Cheryl	Kilburn, SA 5084	14.46	5336292267	10.1.2013
Hepenstall, David	Unley, SA 5061	15.64	8503011096	9.10.2012
Herft, Louise	Greenacres, SA 5086	11.11	0611937043	4.2.2013
Hicks, Darren Hill. Derek	Davoren Park, SA 5113	20.00	1887666103	10.11.2012
Hillman, Nancy	Glenelg, SA 5045 Brahma Lodge, SA 5109	10.62 18.05	8139673954 7225797946	9.10.2012 4.10.2012
Holdsworth, Peter W	Huntfield Heights, SA 5163	12.45	0469084738	7.6.2012
Holland, Katheryn	Blackwood, SA 5051	13.38	4413011188	5.3.2012
Hollowell, Vanessa	Semaphore Park, SA 5019	12.65	7509684088	10.1.201
Holmes, Sandra	Kilburn, SA 5084	12.03	0646902173	8.3.2012
Hordern-Gibbings, Richard	Parkside, SA 5063	12.13	3894720382	3.8.2012
Horsfall, Brett Raymond	Darlington, SA 5005	12.85	5239865340	8.7.2012
Howes, Kerry A	Port Noarlunga South, SA 5167	20.00	2729129305	7.5.2012
Hughes Roberts, Gareth	Semaphore Park, SA 5019	12.26		4.10.2012
Hunt, Julie	Lyrup, SA 5343	12.20	$1042184052 \\ 8448490502$	9.10.2012
Hunt, Gregory	Port Lincoln, SA 5606	13.19	0920242996	6.4.2012
lanni, Frank	Northgate, SA 5005	13.19	4344466145	12.1.2012
lenari, Frank	Lockleys, SA 5085	13.23	0121233003	5.3.2012
Iron, Dorothy	Angle Park, SA 5052	16.21	3429749327	10.1.201
lablonski, Eleonora	Findon, SA 5010	14.19	9481442826	4.10.201
Jackson, Daniel	SA Unknown	14.19	4648320000	5.2.2012
Jacobs, Chantelle	Wallaroo, SA 5556	17.30	7859460448	8.2.2012
Jacobson, Katrina	Christie Downs, SA 5164	11.28	3623449404	9.1.201
Jaensch, Donna	Murray Bridge, SA 5253	15.33	7106317104	5.5.201
Jarmyn, Geraldine	Tailem Bend, SA 5259	10.10	1198003488	10.11.2012

Modbury Heights, SA 5092

Seaford Meadows, SA 5169

South Brighton, SA 5048

Morphett Vale, SA 5162

Gawler East, SA 5118

Salisbury, SA 5108 Seaford, SA 5169

Adelaide, SA 5000

West Beach, SA 5024

North Haven, SA 5018

Richmond, SA 5033

Greenwith, SA 5125

Semaphore, SA 5019

Beaumont, SA 5066

10.10

12.72 17.60

12.98

10.86

14.78

16.30

10.80

13.15

10.15

14.36

19.31

17.00

17.64

12.89

5197267971

 $\begin{array}{c} 0672769301 \\ 4115354795 \end{array}$

6908764826

0769097274

6522253808

8186332114

0683194644

6332951950

8584493598

1455950646

3995243556

5591380138

2528901224

10.11.2012

26.1.2013 10.5.2012 9.1.2013

4.10.2012

9.11.2012

4.10.2012

10.5.2012

10.2.2012

4.10.2012

7.10.2012

4.10.2012

9.11.2012

4.10.2012

8.3.2012

	Name and Address of Owner	Amount \$	Description of Unclaimed Money	Date
Jones, Neil	Christie Downs, SA 5164	17.37	0125764983	4.2.2013
Jones, Peter	Morphett Vale, SA 5162	17.24	2261447112	10.1.2013
Joslin, Francis Karkafiris, George	Hillcrest, SA 5086 Fulham Gardens, SA 5024	10.75 14.15	7424730922 1482892022	4.10.2012
Kawadkar, Uttamrao	Woodville, SA 5011	14.13	5229278015	4.10.2012 9.1.2013
Kay, Linda	Osborne, SA 5017	12.56	0842257054	9.10.2012
Kelly, Tania	Littlehampton, SA 5250	14.01	0123308262	3.12.2012
Kemp, Sandra	Barmera, SA 5345	10.74	3793975382	8.10.2012
Kerler, Nathan	Salisbury Heights, SA 5109	11.79	7515672004	9.10.2012
King, Joyce	Glynde, SA 5070	10.41	0977219348	9.11.2012
Kirchner, Shannon Kleemann, Horst	Loxton, SA 5333 Mount Gambier, SA 5290	10.41 10.54	1370940406 6719988802	9.11.2012 8.1.2012
Kluske, Anthony	Murray Bridge, SA 5253	11.52	4074217684	4.10.2012
Kruger, Phillip	Christies Beach, SA 5165	17.84	8694073646	4.10.2012
Laing, Karen Marie	Brahma Lodge, SA 5109	19.66	0111968752	8.2.2012
Lambert, Trevor	Melrose Park, SA 5039	14.05	3828512218	4.10.2012
Lang, Craig	Morphettville, SA 5043	12.38	4452222298	4.10.2012
Lascala, Domenico	Firle, SA 5070	10.31	2559646266	4.10.2012
Latimer, Robert	Ascot Park, SA 5043	17.44	1557960942	6.12.2012
Lawlor, Daniel Lawrence, Grant	Port Pirie South, SA 5540 Beulah Park, SA 5067	11.44 13.18	5680811120 0860674180	9.11.2012 3.1.2012
Leake, Stephanie	Morphett Vale, SA 5162	13.18	4527962904	4.12.2012
Lebar, Rado	Fulham, SA 5024	14.28	0946430290	7.12.2012
Lee, L	Christie Downs, SA 5164	15.74	1894407536	9.10.2012
Lehmann, Craig	Port Lincoln, SA 5606	12.67	8244173290	4.10.2012
Leonard, Jared	Morphett Vale, SA 5162	10.97	0612868898	7.6.2012
Lesuey, Karen	Seacombe Gardens, SA 5047	18.14	2577533849	5.11.2012
Lewin, Cheryl	Nuriootpa, SA 5355	10.73	8517807264	4.10.2012
Liefrink, Audrey	Mannum, SA 5238	19.57	7796354424	4.10.2012
Livingstone, Nicole Llamas, Salvador	Ridgehaven, SA 5097 West Croydon, SA 5008	18.24 12.50	7985919908 5169285094	10.1.2013 4.10.2012
Lloyd, Ian	Pooraka, SA 5005	12.50	1964046145	3.9.2012
Lloyd, Eileen	Elizabeth Downs, SA 5113	16.50	1107708142	9.10.2012
Loe, Leo	Holden Hill, SA 5088	17.08	7853711226	4.10.2012
Loizeau, George	Port Pirie South, SA 5540	18.95	0849239522	4.10.2012
Lomas, Craig	Craigmore, SA 5114	12.69	6387146950	10.5.2012
Lowe, Anthony	Morphett Vale, SA 5162	11.02	9311020950	10.1.2013
Lowe, Michael	Semaphore Park, SA 5019	13.78	7292673572	4.10.2012
Lui, Sherry Luu, Mai	Marden, SA 5070 Blair Athol, SA 5084	18.46 19.11	8797368974 6856638110	4.2.2012 29.1.2013
Macdonald, Jacqueline	Greenwith, SA 5084	15.10	5919751230	11.6.2012
Maggon, Ramanpreet	Lewiston, SA 5501	12.67	3981103164	9.10.2012
Magyar, Gabriella	Birkenhead, SA 5015	18.85	9841916058	4.10.2012
Mahar, Anthony	Warradale, SA 5046	11.90	0608987112	4.10.2012
Makuei, Leila	Paralowie, SA 5108	15.82	9026286626	10.10.2012
Malandris, Helen	Woodville West, SA 5011	11.04	8620155221	9.1.2013
Mallett, Alana Mamone, Fabbio	Salisbury East, SA 5109 Salisbury South, SA 5106	16.09 17.39	8129097197 9368635577	16.1.2013 3.7.2012
Markowski, Marek	Parafield Gardens, SA 5100	17.39	1076147916	4.10.2012
Marr, Brian	Semaphore Park, SA 5019	13.43	7869747632	4.10.2012
Marshall, Deane	Willaston, SA 5118	14.55	3443845676	4.10.2012
Mason, Andrea	Lewiston, SA 5501	13.53	2908283488	4.10.2012
Massaro, Phimphone	Woodforde, SA 5072	10.27	4799092000	9.11.2012
Matherson, Angus	St Peters, SA 5069	13.27	7968109787	3.9.2012
Matias, Nevenka	Manningham, SA 5086	14.47 17.96	3223901533	4.2.2013
Mattin, Terry Mccann, Brian	Elizabeth Grove, SA 5112 Glenalta, SA 5052	17.96	1419026614 9297434014	9.10.2012 8.3.2012
Mccaskill, Rebecca	Taperoo, SA 5017	17.64	8575044510	5.2.2012
Mccolive. John	O'Sullivan Beach, SA 5166	15.02	6816762106	4.10.2012
Mcconnel, Karen	Elizabeth East, SA 5112	16.67	4721079046	4.10.2012
Mcglashan, Scott	North Adelaide, SA 5006	15.55	5422936552	7.3.2012
Mcmanmon, Katie	Plympton Park, SA 5038	15.16	0555490722	7.3.2012
Meagher, Timothy	Dover Gardens, SA 5048	10.41	2118364690	4.10.2012
Merry, Jarrad	Para Hills, SA 5096	20.00	8673835212	30.1.2013
Metcalf, Jeffrey	Elizabeth Vale, SA 5112	15.87 13.51	0907868428	9.10.2012
Meyers, Tamara Mihaljevic, Donna	Nuriootpa, SA 5355 Grange, SA 5022	13.87	8099119812 1081945423	3.7.2012 9.11.2012
Milanovic, Jason	Beverley, SA 5022	10.32	7572483887	6.1.2012
Milburn, Daniel	Colonel Light Gardens, SA 5041	18.01	7444393844	4.10.2012
Milky, Loretta	Salisbury East, SA 5109	16.33	3271971986	9.11.2012
Miller, Stephen Robert	Salisbury Park, SA 5109	11.13	4419695869	1.1.2013
Miller, Steve	Wynn Vale, SA 5127	13.73	1837202946	12.6.2012
Milzarajs, John	Brahma Lodge, SA 5109	11.43	4617587977	4.2.2013
Mitchell, Anthony	Ferryden Park, SA 5010	19.90	0977132557	4.2.2013
Mitchell, Lisa	Modbury Heights, SA 5092	17.47	9309683008	4.10.2012
	College Park, SA 5069	16.95	6996153004	8.7.2012
Mitchley, Judith Modra Wendy		11.04	8058808118	0 11 2012
Mitchley, Judith Modra, Wendy Moody, Barry	Huntfield Heights, SA 5163 Warradale, SA 5046	11.06 10.63	8958898448 9935538329	9.11.2012 7.9.2012

Nar	ne and Address of Owner	Amount \$	Description of Unclaimed Money	Date
Morris, Vicki	Renmark, SA 5341	16.58	4944738516	4.10.2012
Moses, Jason Moyne, Sharon	Salisbury Plain, SA 5109	14.22 16.15	9003472044	8.8.2012
Muhammed-Noori, Dr Omar	Lobethal, SA 5241 Hectorville, SA 5073	15.84	4585496476 7888067938	5.9.2012 12.7.2012
Mukherjee, Mallar	Paradise, SA 5075	10.55	9676487328	10.10.2012
Munro, Michael	Port Lincoln, SA 5606	17.90	6913091184	10.1.2013
Munro, Gillian	Seaview Downs, SA 5049	12.90	4497826693	5.8.2012
Munro, Heather	Brighton, SA 5048	10.47	7087551834	4.10.2012
Murison, Scott	Athelstone, SA 5076	15.29	8949550001	10.3.2012
Murphy, Jamie Mutilcultural Youth SA	Paralowie, SA 5108 Adelaide, SA 5000	18.32 16.15	4760311841 7404922486	9.10.2012 19.2.2013
Muxlow, Donna	McLaren Vale, SA 5171	14.36	5570840236	4.10.2012
Myers, Kaylene	O'Halloran Hill, SA 5158	10.11	3419005232	10.1.2013
Narayansamy, Sellama	Hectorville, SA 5073	10.57	4095264082	7.11.2012
Nayda, Elliot	Northfield, SA 5085	12.74	4044846442	9.1.2013
Nelson, Bree	Greenwith, SA 5125	10.00	6980818000	9.4.2012
Neville, Murray Nguyen, Thi Minh	Hillbank, SA 5112 Ferryden Park, SA 5010	11.14 14.19	3433720799 2997640667	7.2.2012 10.5.2012
Ngyuen, Tong	Woodville North, SA 5012	17.19	7518571118	4.10.2012
Nie, Bowen	Kurralta Park, SA 5037	13.98	7688150571	5.11.2012
Ninos, Bill	Croydon, SA 5008	15.39	0546223920	7.9.2012
Nitschke, Laura	Broadview, SA 5083	11.96	3250344920	4.10.2012
Norman, Elizabeth	Whyalla Playford, SA 5600	16.54	5578075052	4.10.2012
Nottage, Steve	Prospect, SA 5082	17.48	2045426124	4.10.2012
Nucci, Stephane Nunn, Daniel	Fairview Park, SA 5126 Ingle Farm, SA 5098	11.61 14.96	2552333709 6925871650	8.3.2012 4.10.2012
O'Brien, Anthony	St Agnes, SA 5097	19.62	7837064311	10.11.2012
O'Brien, Elsie Thelma Eileen	Hope Valley, SA 5090	12.06	2030102343	4.2.2013
Oldfield, John	Evanston Park, SA 5116	12.49	5952043158	4.10.2012
O'Malley, Paul	Dover Gardens, SA 5048	17.52	4521581992	11.6.2012
O'Shaughnessy, David	Kensington Gardens, SA 5068	18.04	3954066566	8.1.2013
Owen, Nicole	Marion, SA 5043	10.21 10.37	4711870868 0062826762	9.11.2012 9.10.2012
Page, Patricia Page, Christine	Woodcroft, SA 5162 Salisbury Downs, SA 5108	18.00	2284751214	8.3.2012
Palmer, Matthew	Gumeracha, SA 5233	12.24	4330250238	10.1.2013
Pappin, Andrew	Hope Valley, SA 5090	11.54	6194851763	10.11.2012
Parker, Marjorie	Woodville, SA 5011	15.25	4634444626	4.10.2012
Parkitny, Stanislaw	Blair Athol, SA 5084	16.50	9296965418	4.10.2012
Passmore, Valerie	Grange, SA 5022 St Marria, SA 5042	15.65 20.00	5700636672	7.5.2012 12.4.2012
Paul, Denzil Pavlich, Georgina Caroline	St Marys, SA 5042 Salisbury North, SA 5108	20.00	5721109349 8402923400	4.4.2012
Pearce, Heather Shanti	Aberfoyle Park, SA 5159	16.38	3104150688	4.10.2012
Pemberton, Adrian	Morphett Vale, SA 5162	10.86	9584909168	4.10.2012
Perry, Ann	Willaston, SA 5118	19.32	2196687802	31.1.2013
Perry, Jane Ann	Semaphore Park, SA 5019	19.72	8052596474	4.10.2012
Peters, Terence	Semaphore Park, SA 5019 Port Pirio West SA 5540	19.58	9786398990	4.10.2012
Phillipps, Vernon Phyland, Jamie	Port Pirie West, SA 5540 Whyalla Norrie, SA 5608	14.03 11.87	1484627430 4961763472	4.10.2012 4.10.2012
Pina Le Ombruno	Semaphore, SA 5008	16.78	5172510130	4.12.2012
Pirone, Lidia	Firle, SA 5070	12.71	2975966430	4.10.2012
Pitt, Gary	Pooraka, SA 5095	11.22	3409308964	11.1.2013
Pittam-Reinke, Katrina	Hewett, SA 5118	10.00	4419331830	9.11.2012
Pollifrone, Maria	Athelstone, SA 5076	11.25	7795723306	7.2.2012
Potter, Ruth Pratico, Teresa	Oakden, SA 5086 Findon, SA 5023	16.14 16.39	6405163501 3224762324	7.10.2012 4.10.2012
Pridham, Arthur	Happy Valley, SA 5159	15.44	0713259265	9.11.2012
Priestlev, Rachel	Andrews Farm, SA 5114	12.55	6092271757	8.7.2012
Pumpa, Denise	O'Sullivan Beach, SA 5166	11.10	6821833802	8.1.2012
Punko, Chantelle	Salisbury Downs, SA 5108	14.89	1522743246	4.10.2012
Puz, Domenico	Modbury Heights, SA 5092	16.04	9561271038	10.1.2013
Pycroft, Jason	Parafield Gardens, SA 5107	15.38	9239974372	9.11.2012
Quall, Tania Quamruzzanan, Joarder	Port Adelaide, SA 5015 Kurralta Park, SA 5037	15.86 16.85	6987814834 2604101962	4.2.2013 4.2.2013
Quinn, Meralyn	Taperoo, SA 5017	17.55	2855883758	4.10.2012
Radhakrishnan, Rajesh	Adelaide, SA 5000	11.34	2319287764	23.2.2013
Ragghianti, Mary	Mile End, SA 5031	10.00	1495841013	8.8.2012
Raleigh, Aaron	Port Lincoln, SA 5606	14.87	9633583762	22.2.2013
Rathmann, David Laurence	Oaklands Park, SA 5046	17.65	5743511362	9.10.2012
Rawal, Sanjay Read, Donna	Klemzig, SA 5087 Findon, SA 5023	15.04 13.46	7851607357 7413278310	2.2.2013 5.9.2012
Redden, James	Plympton Park, SA 5023	13.46 18.79	2975978470	9.11.2012
Rennie, Germaine	Salisbury Downs, SA 5058	16.37	5355933420	4.10.2012
Richards, Graeme	Northfield, SA 5085	14.98	0533275570	4.10.2012
Richards, Troy	Unley, SA 5061	15.01	4004451312	9.1.2013
Richardson, Simon	Clare, SA 5453	17.71	2113492040	31.1.2013
Riede, Gerhard	St Agnes, SA 5097	16.79	0141294202	9.10.2012
Rivera, Esperanza	St Agnes, SA 5097	15.05	1196536394	17.1.2013
Roberts, Victoria Robertson John	Gawler South, SA 5118 Tanunda, SA 5352	11.43 18 30	2184466575 8443249736	6.7.2012
Robertson, John	Tanunda, SA 5352	18.30	8443249736	8.10.201

Rohmon, Rex Clearview, SA 5085 12.39 6102223000 910.2012 Rother, Jurnes Clovelly Park, SA 5042 16.47 06159863 5.11.2012 Rother, Jurnes Clovelly Park, SA 5042 16.54 01559864 7.11.2012 Rother, Elizabeth A Snowtown, SA 5520 17.37 3170554794 7.11.2012 Rother, Elizabeth A Snowtown, SA 5500 17.37 3170554794 41.0.2012 Rootes, Richard Giller Leon Snowtown, SA 5106 10.24 57.3212 Rootes, Pierer Canden Park, SA 5166 10.09 91232556 41.0.2012 Row, Dale Saaford Riss, SA 5166 10.09 91232556 41.0.2012 Roy, Manham Chelenham, SA 5068 14.88 3140870789 91.0.2012 Roy, Annham Gilles Plans, SA 5060 12.84 762739553 12.2013 Sandmin, Lorechan Gilles Plans, SA 5060 12.46 87210148 41.02.2012 Sandmin, Lorechan Gilles Plans, SA 5060 12.46 87210148 41.02.2012 Sandmin, Lorechan S	Name and Add	ress of Owner	Amount \$	Description of Unclaimed Money	Date
Roch, Nausaha Athol Park, SA 5012 16.87 0061503863 51.1.2012 Rock, Krinin Kurnalia Park, SA 5037 11.1.44 033233170 41.1.40 Rock, Krinin Kurnalia Park, SA 5037 11.7.47 037293170 51.2012 Rootey, Richard Güberton, SA 5081 11.37 717994704 51.2012 Rootey, William Evauston Park, SA 5116 13.38 768280470 41.0.2012 Roots, Partica Paralizoti, SA 5116 13.38 768280470 41.0.2012 Rost, Julia Dulvich, SA 5063 11.25 20219486 6.3.0.1021 Rowe, Date Scafford Kites, SA 5104 10.2019 192332536 11.0.2012 Rowe, Jata Holden Hill, SA 5086 11.82 2012013 2012013 Start, Christine Smithrifici, SA 5104 12.84 772343887 31.1.2012 Start, Christine Smithrifici, SA 5106 12.46 872359533 10.2.2012 Start, Christine Smithrifici, SA 5104 12.84 7424484 41.0.2012 Start, Christine Smithrific	Robinson, Grant				
Rodney, James Clowilly Park, SA 5042 16.74 161720232 9.11.0201 Rotif, Javon Camder Park, SA 5037 11.14 0322035170 4.10.201 Rotif, Javon Camder Park, SA 5037 11.31 9285845490 4.10.201 Roosey, Richard Gilberton, SA 5081 11.37 9285845490 4.10.201 Roosey, William Evanston Park, SA 5116 13.38 762869470 4.10.201 Roosey, William Evanston Park, SA 5103 12.82 120216556 4.10.201 Rouley, Peter Camder Park, SA 503 12.82 1202115556 4.10.201 Roy, Abraham Cheltenham, SA 5014 10.21 9943831385 31.1.201 Roy, Abraham Heiden Hill, SA 5086 14.88 3.11.201 32.201<					
Roe, Kristin Kurralia Park, SA 5037 11.14 032203517 4.10.2012 Roffe, Jason Canden Park, SA 5038 16.54 615825964 7.11.2012 Roffe, Dison Snowtow, SA 5330 17.37 317084794 3.12012 Roffe, Jinson Snowtow, SA 530 17.37 3170847940 4.10.2012 Rost, Julia Dulvich, SA 5105 11.65 0261694186 6.5.2012 Rost, Paricia Paradovic, SA 5108 10.24 149211856 4.10.2012 Roy, Abraham Cander Park, SA 5038 10.21 19941831185 4.10.2012 Roy, Abraham Cander Park, SA 5086 14.88 3410856281 4.2.2013 Stander, Lorendan Gilles Pians, SA 5086 14.88 341085631 12.246 Stander, Aston Stander, SA 5162 17.31 7746434308 4.10.2012 Sanderock, Wendy Hackham, SA 5163 12.46 872815033 2.12.2013 Sanderock, Wendy Hackham, SA 5068 12.45 897382033 2.12.2013 Sanderock, Wendy Hackham, SA 5063					
Roffe, Elizabeth A Snowtown, SA 5520 17.37 3170954794 4.10.2012 Rootesy, William Evanston Furt, SA 5116 11.33 7082804730 4.10.2012 Rootsy, William Evanston Furt, SA 5106 11.33 7082804730 4.10.2012 Rost, Paricia Damber, SA 5108 10.24 50210541186 6.5.2012 Rowe, Dale Scandord Rise, SA 5169 10.09 912332536 4.10.2012 Roy, Abraham Cheltenhum, SA 5014 10.21 994383183 31.12.013 Roy, Abraham Cheltenhum, SA 5014 10.21 994383187 10.2012 Sandor, Loredana Gilles Phins, SA 5069 12.84 70727321102 10.2012 Sandor, Lordana Stifteld, SA 5163 12.44 972731102 10.2012 Sandor, K., Wendy Hackham, SA 5163 10.13 50282904 10.2012 Schneid, Barnon Hackham, SA 5163 10.13 50282904 10.2012 Schneid, Barnon Hackham, SA 5063 10.31 50282904 10.2012 Schneid, Barnon Hackham, SA 5063 <td>Roe, Kristin</td> <td></td> <td></td> <td></td> <td></td>	Roe, Kristin				
Ronery, Richard Giberton, SA 5081 11.37 928584450 4.10.2012 Ross, Julian Dalwich, SA 5106 13.38 7682869470 4.10.2012 Ross, Julian Dalwich, SA 5106 13.38 7682869470 4.10.2012 Ross, Patrica Patalowie, SA 5108 10.24 5201654186 6.5.2013 Rowe, Dale Seaford Rise, SA 5169 10.02 192333356 4.10.2012 Rowe, Dale Seaford Rise, SA 5014 10.21 1924333185 31.1.2013 Standard, Loredana Gilles Plans, SA 5080 14.88 3410856231 12.2013 Standard, Loredana Gilles Plans, SA 5080 12.84 7727539333 10.2.2013 Standardon, C.K., Weady Hackham, SA 5162 7.31 774243498 4.10.2012 Standardon, A.M., SA 5014 11.24 9988562032 21.2.2013 Schleg, J. Enroton Hackham, SA 5016 11.3 208257461 1.2.2013 Schleg, J. Enroton Hackham, SA 5016 11.3 208257461 1.2.2013 Schleg, Leron Hackham, SA 5063 11	Rolfe, Jason				
Rootsey, William Evanston Park, SA 5116 13.38 762286970 4.10.2012 Ross, Julia Dulvich, SA 5005 11.65 0201691023 9.12.2012 Rost, Pariria Paralowie, SA 5108 10.24 S20165146 6.5.2012 Roy, Abraham Chelienham, SA 5014 10.21 9943831355 4.10.2013 Roy, Abraham Chelienham, SA 5014 10.21 9943831355 4.10.2013 Roy, Abraham Gliele Plains, SA 5086 11.8 2018062821 12.2.2013 Standra, Loreadma Gliele Plains, SA 5066 12.84 777434857 20.1.2001 Stanpon, Linda Si Peters, SA 5069 12.84 7762359373 10.2.2013 Stanpon, Linda Si Peters, SA 5069 12.84 776235937 10.2.2013 Stanpon, Linda Woodcorfi, SA 5167 14.98 209237464 4.10.2013 Stanpon, Linda Woodcorfi, SA 5163 11.81 234344271 4.10.2013 Stenker, Anthony Pontaringa, SA 5167 14.98 209237464 4.10.2012 Stenker, Dorm Hicheli Pla					
Ross, Julia Dulwich, SA 5065 11.65 022191023 9.12.2012 Routley, Peter Camden Park, SA 5038 12.82 149211855 4.10.2012 Routley, Peter Camden Park, SA 5038 12.82 149211855 4.10.2012 Routley, Peter Sciend Rise, SA 5164 10.01 191333318 4.10.2012 Russell, Epon Kingsote, SA 5223 13.10 211195776 9.10.2012 Salandra, Loredana Gilles Plains, SA 5086 14.88 3410856281 10.2.2013 Sarman, Magda Woodcroft, SA 5114 12.38 776379817 10.12.2013 Sarman, Magda Woodcroft, SA 5162 17.31 7764243488 10.2.2013 Schlegel, Ermny Mitchell Park, SA 5063 11.43 204227366 11.2013 Schleg, Lemmy Mitchell Park, SA 5063 11.31 24240423706 6.12021 Schlegel, Ermny Mitchell Park, SA 5063 11.31 2434042309 6.410.2012 Schlegel, Ferny Coduna, SA 5067 11.30 22573649 7.6.2012 Schlegel, Fermy Codun					
Routley, Peter Canden Park, SA 5038 1.2.82 1.492218556 4.10.2012 Roy, Abraham Chelenhum, SA 5014 10.21 991433385 31.1.2013 Roya, Dara Chelenhum, SA 5014 10.21 991433185 31.1.2013 Rozsell, Egen Kingecore, SA 5223 13.10 2111930776 9012012 Rozsell, Jolle Sangaon, Linda Tholen Hill, SA 5086 14.84 211930776 2012013 Sandrecock, Wendy Hackhum, SA 5163 12.44 762739333 102.2012 Sandrecock, Wendy Port Natinga, SA 5167 14.38 9088862055 12.2013 Schleebler, Anthony Port Natinga, SA 5163 11.23 224927464 9.12013 Schley, Lamon Ingle Farm, SA 5008 14.19 91023764 8.10201 Schluz, Lamon Ingle Farm, SA 5080 10.00 9504995010 7.52012 Schluz, Lamon Ingle Farm, SA 5043 11.81 234444291 24.12013 Schluz, Lamon Ingle Farm, SA 5043 14.03 9102013 13.50 Schluz, Damon A	Ross, Julia				
Rowe, Dale Seaford Rise, SA 5169 10.09 191232356 4.10.2012 Russell, Egon Kingscole, SA 5223 13.10 21190776 9.10.2012 Russell, Egon Kingscole, SA 523 13.10 21190776 9.10.2012 Saler, Chreime Smithfield, SA 5114 15.28 7774348877 19.10.2012 Sampson, Linda St Petre, SA 5060 12.44 7767434887 19.10.2012 Sampson, Linda St Petre, SA 5060 12.46 8728150108 4.10.2012 Scheigel, Emmy Mitchell Park, SA 5163 11.24 892876400 12.013 Scheigel, Emmy Mitchell Park, SA 5163 11.34 2049237661 9.12.013 Scheigel, Emmy Mitchell Park, SA 5013 11.34 204923764 4.00.2012 Scheigel, Emmy Mitchell Park, SA 50163 11.81 2434044294 4.12.013 Scheig, Lemmy Coduna, SA 5001 20.00 9501905710 7.5.2012 Scheig, Leme Ingle Farm, SA 5007 18.23 11.40.2012 2.2013 Scheig, Leme Mourt Gamber, SA 507	Rost, Patricia				
Roy, Abraham Chelenham, SA 5014 10.21 994338185 31.1.2013 Ruzehnj, Sultan Holden Hill, SA 5086 10.18 2111950776 90.2012 Ruzehnj, Sultan Gilles Plain, SA 5086 14.88 3410856281 10.2.2013 Salar, Christine Smuthfield, SA 5114 15.28 97714348571 20.12013 Salar, Christine Smuthfield, SA 5114 15.28 97714348571 20.12013 Sarama, Magda Woodcordt, SA 5162 17.31 776424308 41.102012 Schucher, Anthony Port Nontringa, SA 5163 10.13 3628296394 4.102012 Schucher, Anthony Mitchell Park, SA 5043 11.24 2049237461 4.12012 Schukir, Linene Ingle Farm, SA 5086 14.19 9910237564 4.102012 Schukir, Linen Ondaparunga Hill SA 5163 11.03 954999501 5.2015 Schukir, Linen Woodvinit, SA 5013 11.04 94323450 4.102012 Schukir, Linen Mount Gambire, SA 5020 19.09 9830759416 91.12012 Schukir, Linen					
Russell, Egon Kingscoc, SA 5223 13.10 21190776 9.10.2012 Salandra, Loredana Gilles Plains, SA 5086 14.88 3410862859 12.2013 Salandra, Loredana Gilles Plains, SA 5086 14.88 3410862859 12.2013 Sampo, Linda Si Peters, SA 5309 12.46 773434857 221.2013 Sampa, Magh Woodcroft, SA 5162 17.31 7764243498 12.0213 Scheigel, Emmy Michell Park, SA 5163 10.13 36282055 21.22013 Scheigel, Emmy Michell Park, SA 5036 14.99 908862055 21.22013 Schudt, Dama Salisbury, Sont, SA 5163 10.13 36282054 7.6.2012 Schudt, Lamon Ingle Farm, SA 5098 14.93 931027348 81.2021 Schudt, Schurd Cedma, SA 5960 20.00 95099910 7.5.2012 Schudt, Enere Moaut Gambier, SA 5230 19.09 98377944 81.2021 Schudt, Enere Moaut Gambier, SA 5433 1.43 10.4302 12.42012 Shont, Lewis Kent Town, SA 5667					
Ruzchnj, Šultan Holken Hill, SA 5088 10.18 2018002259 4.2.2013 Salardr, Loredana Gilles Plairs, SA 5086 14.48 34108502359 1.2.2013 Sampson, Linda St Peters, SA 5069 12.44 7627539533 10.2.2013 Sampson, Linda St Peters, SA 5069 12.44 7627539533 10.2.2012 Schlegel, Fanny Wort Nett, SA 5063 11.34 70088862055 21.2.2013 Schlegel, Fanny Wart Nett, SA 5013 11.34 70088862054 7.0.2014 Schleg, Linnon Hackham, SA 5108 12.65 81.2012 81.2013 7.0.20247 8.1.2012 Schultz, Danon Ingle Farm, SA 5098 14.19 5910237364 8.1.2012 2.1.2.2013 Schultz, Danon Ingle Farm, SA 5090 20.00 938079401 7.2.2012 Schultz, Danon Mark Farm, SA 5093 11.40 2.3440402 2.4.2.2013 Skort, Jenes Ascort Park, SA 9043 1.40 9.0.2012 2.3.3004 9.0.2012 Skort, Jenes Ascor Park, SA 9043 1.6.0 9.0.2012 <td></td> <td></td> <td></td> <td></td> <td></td>					
Saler, Christine Smithfield, SA 5114 15.28 9774348857 29.1.2013 Samgson, Linda N Ferers, SA 5069 12.84 762753953 10.2.2012 Samderock, Wendy Hackham, SA 5163 12.46 87253953 10.2.2012 Schein, Err, Anthony Port Noarlunga, SA 5167 14.38 204923746 9.1.2013 Schein, Brenton John Hackham, SA 5163 11.4 204923746 9.7.6.2012 Schmidt, Doma A Salisbury, North, SA 5108 12.6 051738200 4.0.2012 Schuidt, Jennen Higle Farm, SA 5098 18.24 944234390 6.4.2012 Scout, Tina Omkaparinga Hills, SA 5163 11.81 2434044234390 6.4.2012 Scout, Sheryn Cedma, SA 5600 20.00 95079116 9.10.2012 Shank, Alexander Mouti Gambier, SA 5320 19.09 98375124 4.10.2012 Shin, Sunhee Ascot Park, SA 5032 12.00 937701614 10.2.2012 Singh, Dulpit Kent Town, SA 5067 13.15 0135512124 4.10.2012 Singh, Dulpit	Ruzehaji, Šultan				
Sampson, Linda St Peters, SA 5069 12.84 762739533 10.2.2012 Sanderock, Wendy Hackham, SA 5163 12.46 8728150108 4.10.2012 Sanderock, Wendy Port Noarling, SA 5167 14.38 908882025 21.2.2013 Schleg, Emmy Michell Park, SA 5043 11.24 2049237461 9.1.2013 Schleg, Lemmy Michell Park, SA 5043 11.24 2049237461 8.1.2012 Schluz, Lamon Ingle Farm, SA 5098 14.39 5910237164 8.1.2012 Schulz, Lamon Onkaparinga Hills, SA 5060 20.00 9504995010 7.5.2012 Scott, Sherryn Ceduna, SA 5600 20.00 9504995010 7.5.2012 Sanks, Alexander Woodville, SA 5011 13.96 287811174 4.10.2012 Shns, Sunhee Ascot Park, SA 5043 14.53 103551212 4.10.2012 Sins, Lewis Kent Town, SA 5067 13.15 0.13551212 4.10.2012 Sinsh, Alexander Woodville, SA 5443 14.43 10.99271861 9.12.012 Sinsh, Cange Kaston <td>Salandra, Loredana</td> <td></td> <td></td> <td></td> <td></td>	Salandra, Loredana				
Sanderock, Wendy Hackham, SA 5163 12.46 8728150108 4.10.2012 Scheucher, Anthony Port Noarlunga, SA 5167 14.98 908862055 21.2.2013 Scheucher, Anthony Port Noarlunga, SA 5167 14.98 908862055 21.2.2013 Schein, Brenton John Hackham, SA 5163 10.13 322926394 7.6.2012 Schmidt, Danna A Salisbury North, SA 5108 1.43 9342926394 7.6.2012 Schmidt, Danna A Salisbury North, SA 5108 1.41 934344919 24.12012 Schut, Tuene Ingle Farm, SA 5098 1.41 934344919 24.12012 Schon, Threne Woodville, SA 5011 1.36 266781174 4.10.2012 Sandor, Christopher Woodville, SA 5013 1.453 1105943370 12.4.2012 Stan, Sunhee Ascor Park, SA 5045 16.85 3067658436 9.11.2012 Singh, Dulpit Kilburg, SA 5045 16.85 3067658436 9.11.2012 Singh, Sunhee Ascor Park, SA 5022 12.0 939701614 10.3.2012 Singh, Lewis					
Sarama, Magda Woodcroft, SA 5162 17.31 7764243498 4.10.2012 Scheucker, Anthony Port Noartung, SA 5163 11.24 908862055 21.2.2013 Schleig, Emmy Mitchell Park, SA 5043 11.24 2049237461 9.1.2013 Schwidt, Donna A Salisbury, North, SA 5163 10.13 362829634 7.6.2012 Schultz, Danon Ingle Farm, SA 5098 18.24 9443234390 6.4.2012 Scott, Start, Tran Ontaparanga Hilis, SA 5163 11.8 244404201 7.1.2013 Scott, Start, Tran Ontaparanga Hilis, SA 5163 11.8 244404201 7.1.2013 Scott, Start, Tran Ontaparanga Hilis, SA 5163 11.8 244404201 7.1.2013 Scott, Start, Start, Sa 5001 20.69 98307516 9.10.2012 Stands, Alexander Momt Gambier, SA 5200 19.09 98307516 9.10.2012 Sims, Alexander Ginenge, SA 5045 16.85 3067658436 9.11.2012 Sims, Alexander Mount Gambier, SA 5032 12.00 9397016114 10.3.2012 Simshon, Julie <td>1 · ·</td> <td></td> <td></td> <td></td> <td></td>	1 · ·				
Scheeuker, Änthony Port Noarburga, SA 5167 14.98 9088862055 21.22013 Schleigel, Emmy Mitchell Partk, SA 5043 11.24 2049273461 91.12013 Schlein, Brenton John Hackkam, SA 5163 10.13 3628296394 7.6.2012 Schulz, Damon Ingle Farm, SA 5098 14.19 9403234300 64.2012 Schulz, Damon Ingle Farm, SA 5098 18.24 9443234300 64.2012 Scott, Tina Onkaparinga Hilis, SA 5163 11.81 2434044291 24.12013 Scott, Sherryn Ceduna, SA 5690 20.00 950499010 7.5.2012 Seaborn, Christopher WoodVille, SA 5011 13.96 286781174 41.02012 Shank, Alexander Momt Gambier, SA 5290 19.09 980175416 91.02012 Simpson, Natalie Kent Town, SA 5087 14.35 0151270840 3.2.2015 Simplon, Julie Redwood Park, SA 5097 18.25 545466862 4.10.2012 Sinkinson, Julie Redwood Park, SA 5097 18.25 545466862 4.2.012 Sinkinson, Julie <td></td> <td></td> <td></td> <td></td> <td></td>					
Schleim, Brenton John Hackkann, SA 5163 10.13 3628296394 7.6.2012 Schnidt, Donna A Salisbury, North, SA 5108 12.65 051738200 41.02012 Schulz, Damon Ingle Farm, SA 5098 14.19 9910237364 81.2012 Scott, Tina Onkaparinga Hills, SA 5163 11.81 2434044291 24.12013 Scott, Sherryn Ceduna, SA 5690 20.00 9504999010 7.5.2012 Scatt, Sherryn Ceduna, SA 5690 20.00 9504999010 7.5.2012 Stanks, Alexander Mount Gambier, SA 5200 19.09 9830759416 91.02012 Shint, Sunhee Ascot Park, SA 5043 14.53 10135124 41.02012 Simmson, Narati Mitchell Park, SA 5043 16.86 936765845 91.2011 Simpson, Narati Kilburn, SA 5084 14.93 946220978 91.02012 Simkinson, Julie Redwood Park, SA 5097 18.25 54546826 4.10.2012 Simkinson, Julie Kilburn, SA 5084 14.93 467364862 4.10.2012 Simkinson, Julie <td< td=""><td>Scheucher, Anthony</td><td></td><td></td><td></td><td></td></td<>	Scheucher, Anthony				
Schmidt, Donna A Salisbury North, SA 5108 12.65 0517382050 4,10.2012 Schulz, Jerne Ingle Farm, SA 5098 18.12 9443234300 64.2012 Schulz, Jerne Onkaparinga Hills, SA 5163 11.81 243404291 241.2013 Scott, Tina Onkaparinga Hills, SA 5163 11.81 243404291 241.2013 Scott, Sherryn Ceduna, SA 5690 20.00 9504995010 7.5.2012 Shanks, Alexander Mount Gambier, SA 5230 19.09 9830759416 9.10.2012 Shin, Sunhee Ascor Park, SA 5043 14.53 1105943370 12.4.2012 Shinmonds, Mark Glenelg, SA 5045 16.85 306758416 9.10.2012 Simpson, Natalie Mitchell Park, SA 5033 137016114 10.3.2012 Singh, Dajlit Kalburn, SA 5084 14.93 8462200978 9.10.2012 Singh, Carpentry and Building Pty Lid Clare, SA 5453 13.97 0716653686 7.12.2012 Singh, Chargenether Hownt Gambier, SA 5020 15.27 9710489052 9.11.2012 Sinkinson, Julie	Schlegel, Emmy				
Schultz, Damon Ingle Farm, SA 5098 14.19 5910237364 8.1.2012 Scotut, Tina Onkaparinga Hills, SA 5163 11.81 2434044291 24.1.2013 Scott, Sherryn Ceduna, SA 5690 20.00 95040995010 7.5.2012 Scott, Sherryn Woodville, SA 5101 13.96 2867811174 4.10.2012 Shanks, Alexander Mount Gambier, SA 5200 19.09 9830759416 0.10.2012 Shanks, Alexander Mount Gambier, SA 5403 14.53 0.105943370 12.4.2012 Simson, Natalie Mitchell Park, SA 5043 17.60 1512708840 3.2.2012 Sinngh, Daljit Kilburn, SA 5084 14.93 8642200978 910.2012 Sinkinson, Julie Redwood Park, SA 5003 13.97 0786653666 7.12.2012 Sinkinson, Julie Redwood Park, SA 5020 14.04 4376488562 4.10.2012 Sinkar, Bhapinder Hawthorn, SA 5020 10.47 083458234 10.22012 Sinkar, Mataba Christic Downs, SA 5164 10.00 6947757527 11.10.2011 Sinkar,	Schlein, Brenton John				
Schulz, Jrene Ingle Farm, SA 5098 18.2 9443234390 6.4.2012 Scott, Tina Onkaparinga Hills, SA 5163 11.8 243404291 24.1.2013 Scott, Sherryn Ceduna, SA 5690 20.00 9504995010 7.5.2012 Stanks, Alexander Mount Gambier, SA 5290 19.09 9830759416 9.10.2012 Shns, Alexander Mount Gambier, SA 5200 19.09 9830759416 9.10.2012 Shns, Kanka Ken Town, SA 5067 13.15 0135512124 4.10.2012 Simmonds, Mark Glenelg, SA 5045 16.85 3067658436 9.11.2012 Simpson, Natatie Mitchell Park, SA 5032 12.00 9397016114 0.3.2012 Singh, Daljit Kedwood Park, SA 5077 18.25 54545628366 7.12.2012 Sinkinson, Julie Redwood Park, SA 5070 13.57 27.44685502 1.0.2012 Sinkinson, Julie Woutd Gambier, SA 5200 14.04 4574648562 1.0.2012 Sinkinson, Julie West Lakes Shore, SA 5102 15.27 27.11.0.2011 Sinkinson, Julie West					
Scott, Tinan Orikaparinga Hills, SA 5163 11.81 2434044291 24.1.2013 Scott, Sherryn Ceduna, SA 5690 20.00 95040995010 7.5.2012 Seaborn, Christopher Woodville, SA 5011 13.96 2867811174 4.10.2012 Shanks, Alexander Mount Gambier, SA 5200 19.09 9830759416 0.10.2012 Shnts, Matexander Mount Gambier, SA 5403 14.53 0.115512124 4.10.2012 Simmson, Natalie Mitchell Park, SA 5043 17.60 1512708840 3.22012 Singh, Daljit Kiblurn, SA 5084 14.93 8642200978 91.02012 Singh, Daljit Kiblurn, SA 5084 14.93 8642200978 91.02012 Sinkinson, Julie Redwood Park, SA 5007 18.25 5454628365 4.2.2013 Sinkin, Aaron Mount Gambier, SA 5200 10.47 083458224 91.02012 Sina, Bingpinder Hawthorn, SA 5020 15.25 2710458052 91.12.2012 Sinat, Natasha Christic Downs, SA 5164 10.00 694757527 11.02011 Sinat, Marab					
Scott, Sheryn Cedum, SÅ 5690 20.0 950499010 7.5.2012 Staborn, Christopher Woodtlie, SA 5011 13.96 2867811174 410.2012 Shins, Alexander Mount Gambier, SA 5290 19.09 9830759416 91.10.2012 Shins, Sunhee Ascot Park, SA 5043 14.53 1105943370 12.4.2012 Simmonds, Mark Glenelg, SA 5045 16.85 3067658436 9.11.2012 Sinclair, Leah Lockley, SA 5032 12.00 9397016114 10.3.2012 Sinkinson, Julie Redwood Park, SA 5097 18.25 554628365 4.2.2013 Sinkinson, Julie Redwood Park, SA 5097 18.25 554628365 4.2.2013 Sinder, Lynne Mount Gambier, SA 5290 14.04 4576486562 4.10.2012 Sinati, Natasha Christie Downs, SA 5164 10.00 6947577527 11.10.2011 Smith, Adacolm Grange, SA 5022 13.34 9693154315 9.11.2012 Smith, Malcolm Grange, SA 5023 10.31 0682741099 9.12.2012 Smith, Malcolm Gr	Scott, Tina				
Shanks, Alexander Mount Gambier, SA 5290 19.09 9830759416 91.02012 Shin, Sunhee Ascot Park, SA 5067 13.15 0135512124 4.10.2012 Short, Lawis Kemt Town, SA 5067 13.15 0135512124 4.10.2012 Simmonds, Mark Glenelg, SA 5045 16.85 3067658436 9.11.2012 Sinclair, Leah Lockleys, SA 5032 12.00 9397016114 10.3.2012 Sinclair, Leah Lockleys, SA 5032 13.07 0786653366 7.1.2.2012 Sinck, Jong, Julie Redwood Park, SA 5097 18.25 554628364 4.2.0013 Sinca, Diapnider Hawthon, SA 5062 10.44 4576486652 4.10.2012 Sinca, Maasha Christic Downs, SA 5164 10.00 6947577527 11.10.2012 Sinath, Maaloh Grange, SA 5022 13.87 068124946 4.10.2012 Sinith, Aaron SA 201 5.25 2710458052 7.1.10.2012 Sinat, Miapnider Hawthon Grange, SA 5022 13.87 068124946 4.10.2012 Sinath, Maron	Scott, Sherryn	Ceduna, SĂ 5690	20.00	9504995010	
Shin, Sunhee Ascot Park, SA 5043 14.33 1105943370 12.42012 Simmonoh, Mark Glenelg, SA 5045 18.65 3067658436 9.112012 Simmoon, Natalie Mitchell Park, SA 5043 17.60 1512708840 3.2.2012 Singh, Daljit Kilburn, SA 5084 14.93 8642200978 9.10.2012 Singh, Daljit Kilburn, SA 5084 14.93 8642200978 9.10.2012 Singh, Daljit Kilburn, SA 5084 14.93 8642200978 9.10.2012 Singh, Daljit Kuiburn, SA 5062 10.47 7086653666 7.12.2012 Singar, Durinder Hawthorn, SA 5062 10.44 4576486562 4.10.2012 Sirra, Bhurjinder Hawthorn, SA 5062 10.47 0834583234 10.2.2012 Sirrat, Natasha Christic Downs, SA 5164 10.00 6424501277 11.0.2011 Smith, Macloim Grange, SA 5022 13.87 0818249496 4.10.2012 Smith, Christic Downs, SA 5165 14.97 1122044906 4.10.2012 Smith, Kiritopher Balakitawa, SA 5461 <					
Short, Lewis Kent Town, SA 5067 13.15 0135512124 4.10.2012 Sinmonds, Mark Glenelg, SA 5045 16.85 3067658436 9.11.2012 Sinnson, Natalie Mitchell Park, SA 5043 17.60 1512708840 3.2.2012 Sinchar, Leah Lockleys, SA 5032 12.00 9397016114 10.3.2012 Sinchar, Dalit Redwood Park, SA 5097 18.25 5434623365 4.2.2013 Sinchar, Durie Redwood Park, SA 5077 18.25 5434623365 4.2.2013 Sincer, Lynne Mourt Gambier, SA 5202 10.47 0834583234 10.2.2012 Siara, Mauphider Hawthorn, SA 5062 10.47 0834583234 10.2.2012 Simard, Natasha Christie Downs, SA 5164 10.00 6249610377 11.0.2011 Smith, Aaron Grange, SA 5022 13.87 963154515 9.11.2012 Smith, Karoo Grange, SA 5022 13.87 963154515 9.11.2012 Smith, Karoo Grange, SA 5022 13.87 963154515 9.12.2012 Smith, Karoo Grange, SA 5023 <td></td> <td></td> <td></td> <td></td> <td></td>					
Simmonds, Mark Glenelg, SA 5045 16.85 3067658436 9.11.2012 Simpson, Natalie Mitchell Park, SA 5043 17.60 9397016114 10.3.2012 Sinchin, Leah Lockleys, SA 5032 12.00 9397016114 10.3.2012 Sinchinson, Julie Redwood Park, SA 5097 18.25 545462365 4.2.2013 Sinchinson, Julie Redwood Park, SA 5097 18.25 545462365 4.2.2013 Singer, Lynne Mount Gambier, SA 5290 14.04 457648652 4.10.2012 Sinaria, Bhupinder Hawthorn, SA 5062 11.2012 Sinaria, Matka Christie Downs, SA 5164 10.00 6447577527 11.10.2011 Smarth, Natasha Christie Downs, SA 5022 13.34 969315415 9.11.2012 Smith, Malcolm Grange, SA 5022 13.34 969315415 9.11.2012 Smith, Kaymond Christies Beach, SA 5165 14.97 1122044906 4.10.2012 Smith, Saymond Christies Beach, SA 5165 19.976 1299644245 8.6210.2012 Sporer, Philip John Christies Beach, SA 5165 <td< td=""><td></td><td></td><td></td><td></td><td></td></td<>					
Simpson, Natalie Mitchell Park, SA 5043 17.60 1512708840 3.2.2012 Sinclair, Leah Lockleys, SA 5032 12.00 9397016114 10.3.2012 Sinch, Daljit Kilburn, SA 5084 14.93 8642200978 9.10.2012 Sinchinson, Julie Redwood Park, SA 5097 18.25 5454628365 4.2.2013 Sinchinson, Julie Redwood Park, SA 5097 18.25 5454628365 4.2.2013 Sintar, Bunpinder Hawthom, SA 5062 10.47 0834583234 10.2.2012 Sintar, Natasha Christic Downs, SA 5164 10.00 694757757 11.10.2011 Smith, Aaron SA Unknown 10.00 6249610377 10.5.2012 Smith, Macolm Grange, SA 5022 13.87 9693154515 9.11.2012 Smith, Kristopher Balakava, SA 5461 15.55 5079575328 7.2.2012 Smith, Raymond Christies Beach, SA 5108 14.90 64.10.2012 Smith, Raymond Christies Beach, SA 5108 19.66 0711108864 4.10.2012 Snates, Stephen Happy Valley, SA 515	,				
Singh, Daljit Kilburn, SA 5084 14.93 8642200978 9.10.2012 Sinkinson, Julie Redwood Park, SA 5097 18.25 54545628365 4.2013 SIM Carpentry and Building Pty Ltd Clare, SA 5453 13.97 0786653866 7.12.2012 Slara, Bhupinder Hawthorn, SA 5062 10.47 0834583234 10.2012 Steep, Kenneth West Lakes Shore, SA 5020 15.25 2710458052 9.11.2012 Smart, Natasha Christie Downs, SA 5164 10.00 6249610377 10.5.2012 Smith, Aaron SA Unknown 10.00 6249575727 11.10.2011 Smith, Kiristopher Balaklava, SA 5461 15.55 5079573528 7.2.2012 Smith, Phil Valley View, SA 5093 10.13 0682741099 9.12.2012 Smith, Raymond Christies Beach, SA 5165 14.97 112204496 4.10.2012 Smith, Stephen Salisbury Downs, SA 5108 15.66 0711108836 4.10.2012 Stagbouer, Robert Milton Wyn Vale, SA 5127 14.08 8755582979 8.2.2013 Stag	Simpson, Natalie				
Sinkinson, Julie Redwood Park, SA 5097 18.25 5454628365 4.22013 SIM Carpentry and Building Pty Ltd Clare, SA 5453 13.97 0786635686 7.12.2012 Slager, Lynne Mount Gambier, SA 5290 14.04 4576486562 4.10.2012 Slaria, Bhupinder Hawthorn, SA 5062 15.25 2710458052 9.11.2012 Smart, Natasha Christic Downs, SA 5164 10.00 6247577527 11.10.2011 Smith, Alacolm Grange, SA 5022 13.34 9693154515 9.11.2012 Smith, Malcolm Grange, SA 5022 13.34 9693154515 9.11.2012 Smith, Christopher Balaklava, SA 5461 15.55 5079573528 7.2.2012 Smith, Rynond Christies Beach, SA 5108 15.66 0711108836 4.10.2012 Smares, Stephen Happy Valley, SA 5108 15.66 0711108836 4.10.2012 Steel, Christies Beach, SA 5105 12.91 112044906 4.10.2012 Startes, Stephen Happy Valley, SA 5108 15.66 0711108836 4.10.2012 Starastephen	Sinclair, Leah				
SJM Carpentry and Building Pty Ltd Clare, SA 5453 13.97 0786653686 7.12.2012 Slager, Lynne Mount Gambier, SA 5290 14.04 4576486562 4.10.2012 Slaria, Bhupinder Hawthorn, SA 5062 10.47 0834583234 10.2.2012 Slaria, Bhupinder West Lakes Shore, SA 5020 15.25 2710458052 9.11.2012 Smart, Natasha Christie Downs, SA 5164 10.00 6947577527 11.0.2011 Smith, Aaron SA Unknown 10.00 6249610377 10.5.2012 Smith, William Henry Grange, SA 5022 13.34 9693154515 9.11.2012 Smith, Christopher Balaklava, SA 5461 15.55 507973528 7.2.2012 Smith, Raymond Christies Beach, SA 5165 14.97 1122044906 4.10.2012 Smith, Stephen Salisbury Downs, SA 5108 15.66 0711108836 4.10.2012 Stagebouer, Robert Milton Wyn Vale, SA 5127 14.08 8755582979 8.2.2013 Stagbouer, Robert Milton Wyn Vale, SA 5127 14.08 8755582079 8.2.2013					
Slager, Lynne Mount Gambier, SA 5290 14.04 4576486562 4.10.2012 Slara, Bhupinder Hawthorn, SA 5062 10.47 0834583234 10.2.2012 Siran, Shupinder West Lakes Shore, SA 5020 15.25 2710458052 9.11.2012 Smart, Natasha Christie Downs, SA 5164 10.00 6249610377 10.5.2012 Smith, Malcolm Grange, SA 5022 13.87 0818249496 4.10.2012 Smith, Khiliam Henry Grange, SA 5022 13.34 9693154515 9.11.2012 Smith, Christopher Balaklava, SA 5461 15.55 5079573528 7.2.2012 Smith, Raymond Christies Beach, SA 5165 14.97 1122044906 4.10.2012 Smith, Stephen Salisbury Downe, SA 5108 15.66 0711108836 4.10.2012 Spoorer, Richard Clapham, SA 5062 15.36 9743436842 4.10.2012 Spoorer, Richard Stephen Stephen Stephen 4.10.2012 Spoorer, Richard Someron Park, SA 5044 16.17 702357830 4.2.2013 Steel, Christise					
Slaria, Bhupinder Hawthorn, SA 5062 10.47 0834583234 10.2.201 Sleep, Kenneth West Lakes Shore, SA 5020 15.25 2710458052 9.11.2012 Smart, Natasha Christie Downs, SA 5164 10.00 6249610377 11.0.2011 Smith, Malcolm Grange, SA 5022 13.87 0818249496 4.10.2012 Smith, William Henry Grange, SA 5022 13.34 9693154515 9.11.2012 Smith, Phil Valley View, SA 5093 10.13 0682741099 9.12.2012 Smith, Phil Valley View, SA 5003 10.13 0682741099 9.12.2012 Smith, Raymond Christies Beach, SA 5165 14.97 112044906 4.10.2012 Smith, Stephen Happy Valley, SA 5159 19.76 129464424 8.6.2012 Spoere, Philip John Christies Beach, SA 5165 12.93 8147449980 4.10.2012 Stagbouer, Robert Milton Wynn Vale, SA 5127 14.08 8755832079 8.2.2013 Stagbouer, Kata Davoren Park, SA 5044 16.17 7623578330 4.2.2013 Sto		Mount Gambier, SA 5290			
Smair, Natasha Christie Downs, SA 5164 10.00 6947577527 11.10.2011 Smith, Aaron SA Unknown 10.00 6249610377 10.5.2012 Smith, Malcolm Grange, SA 5022 13.87 0818249496 4.10.2012 Smith, William Henry Grange, SA 5022 13.34 9693154515 9.11.2012 Smith, Phil Valley View, SA 5093 10.13 0682741099 9.12.2012 Smith, Phil Valley View, SA 5065 14.97 1122044906 4.10.2012 Smith, Stephen Salisbury Downs, SA 5165 14.97 1122044906 4.10.2012 Spicer, Richard Clapham, SA 5062 15.36 9743436842 4.10.2012 Stagbouer, Robert Milton Wyn Nale, SA 5127 14.08 875558297 8.2.2013 Stagbouer, Robert Milton Wynn Vale, SA 5127 14.08 875558297 8.2.2013 Steel, Christine Seaton, SA 5023 14.85 5123896340 4.10.2012 Staradins, Amalia Davoren Park, SA 5044 16.17 7623578330 4.2.2013 Storrie, Klara	Slaria, Bhupinder	Hawthorn, SA 5062	10.47		
Smith, Aaron SA Unknown 10.00 6249610377 10.52012 Smith, Malcolm Grange, SA 5022 13.87 0818249496 4.10.2012 Smith, Millam Henry Grange, SA 5022 13.87 0969315415 9.11.2012 Smith, Christopher Balaklava, SA 5461 15.55 5079573528 7.2.2012 Smith, Raymond Christies Beach, SA 5165 14.97 1122044906 4.10.2012 Smith, Stephen Salisbury Downs, SA 5108 15.66 0711108836 4.10.2012 Spicer, Richard Clapham, SA 5062 15.36 9743436842 4.10.2012 Spooner, Philip John Christies Beach, SA 5165 12.99 814744980 4.10.2012 Steel, Christine Seaton, SA 5023 14.85 5123896340 4.10.2012 Sterzl, Mathew J Somerton Park, SA 5044 16.17 7623578330 4.2.2013 Strands Hair Design Paradise, SA 5075 19.31 5208791326 5.3.2012 Sulzmann, Ian Happy Valley, SA 5159 10.87 0017347466 6.1.2013 Sularne, Firk					
Smith, Malcolm Grange, SA 5022 13.87 0818249496 4.10.2012 Smith, William Henry Grange, SA 5022 13.34 9693154515 9.11.2012 Smith, Phil Valley View, SA 5093 10.13 0682741099 9.12.2012 Smith, Rymond Christies Beach, SA 5165 14.97 1122044906 4.10.2012 Smith, Stephen Happy Valley, SA 5108 15.66 0711108836 4.10.2012 Spieer, Richard Clapham, SA 5062 15.36 9743436842 4.10.2012 Spooner, Philip John Christies Beach, SA 5165 12.93 8147449980 4.10.2012 Steel, Christine Seaton, SA 5023 14.85 5123896340 4.10.2012 Storiek, Klara Davoren Park, SA 5113 16.11 7623578330 4.22013 Storriek, Klara Davoren Park, SA 5143 16.17 7623578330 4.22013 Sturzbins, Amalia Oaklands Park, SA 5046 15.04 3697059372 9.10.2012 Strazdins, Amalia Oaklands Park, SA 5012 10.04 3697053522 4.22013 Sturbantell					
Smith, William Henry Granze, SA 5022 13.34 9693154515 9.11.2012 Smith, Christopher Balaklava, SA 5461 15.55 5079573528 7.2.2012 Smith, Raymond Christies Beach, SA 5165 14.97 1122044906 4.10.2012 Smith, Stephen Salisbury Downs, SA 5108 15.66 0711108836 4.10.2012 Spicer, Richard Clapham, SA 5062 15.36 9743436842 4.10.2012 Spoorer, Philip John Christies Beach, SA 5165 12.93 8147449980 4.10.2012 Stegbouer, Robert Milton Wynn Vale, SA 5127 14.08 8755582979 8.2.2013 Steerl, Christine Seaton, SA 5023 14.85 5123896340 4.10.2012 Strands Hair Design Paradise, SA 5075 19.31 5208791326 5.3.2012 Strazdins, Amalia Oaklands Park, SA 5146 15.04 3697059372 9.10.2012 Sutrazdins, Amalia Oaklands Park, SA 5046 15.04 3697059372 9.10.2012 Strazdins, Amalia Oaklands Park, SA 5015 13.63 4486662368 9.12.2012					
Smith, Christopher Balaklava, SA 5461 15.55 5079573528 7.2.2012 Smith, Phil Valley View, SA 5093 10.13 0682741099 9.12.2012 Smith, Raymond Christies Beach, SA 5165 14.97 1122044906 4.10.2012 Smith, Stephen Salisbury Downs, SA 5108 15.66 0711108836 4.10.2012 Spares, Stephen Happy Valley, SA 5159 19.76 1299644245 8.6.2012 Spoorer, Philip John Christies Beach, SA 5165 12.93 814744980 4.10.2012 Stagbouer, Robert Milton Wynn Vale, SA 5127 14.08 8755582979 8.2.2013 Storrie, Klara Davoren Park, SA 5044 16.17 7623578330 4.2.2013 Storrie, Klara Davoren Park, SA 5045 15.04 3607059372 9.10.2012 Strazdins, Amalia Oaklands Park, SA 5046 15.04 3607059372 9.10.2012 Strazdins, Amalia Oaklands Park, SA 5045 15.04 3607059372 9.10.2012 Suzmann, Ian Happy Valley, SA 5159 10.87 0017347466 6.1.2013					
Smith, Raymond Christies Beach, SA 5165 14.97 1122044906 4.10.2012 Smith, Stephen Salisbury Downs, SA 5108 15.66 0711108836 4.10.2012 Spicer, Richard Clapham, SA 5062 15.36 9743436842 4.10.2012 Spoorer, Philip John Christies Beach, SA 5165 12.93 8147449980 4.10.2012 Stagbouer, Robert Milton Wyn Vale, SA 5127 14.08 875582979 8.2.2013 Steel, Christine Seaton, SA 5023 14.85 5123896340 4.10.2012 Storrie, Klara Davoren Park, SA 5113 16.11 702945280 4.10.2012 Strads Hair Design Paradise, SA 5075 19.31 5208791326 5.3.2012 Stradins, Amalia Oaklands Park, SA 5046 15.04 3697059372 9.10.2012 Sulzmann, Ian Happy Valley, SA 5159 10.87 0017347466 6.1.2013 Sulzmann, Erik Glenalta, SA 5052 15.46 4499744399 4.2.2013 Switans, Erik Glenalta, SA 5052 13.60 949335222 4.4.2012 Switans,	Smith, Christopher	Balaklava, SA 5461		5079573528	
Smith, Stephen Salisbury Downs, SA 5108 15.66 0711108836 4.10.2012 Snares, Stephen Happy Valley, SA 5159 19.76 1299644245 8.6.2012 Spicer, Richard Clapham, SA 5062 15.36 9743436842 4.10.2012 Spooner, Philip John Christies Beach, SA 5165 12.93 8147449980 4.10.2012 Stagbouer, Robert Milton Wynn Vale, SA 5127 14.08 8755582979 8.2.2013 Steel, Christine Seaton, SA 5023 14.85 5123896340 4.10.2012 Sterzl, Matthew J Somerton Park, SA 5014 16.17 7623578330 4.2.2013 Storrie, Klara Davoren Park, SA 5075 19.31 5208791326 5.3.2012 Stradt Hair Design Paradise, SA 5075 19.31 5208791326 5.3.2012 Sulzmann, Ian Happy Valley, SA 5159 10.87 0017347466 6.1.2013 Summer-Lovett, Monty Brompton, SA 5022 15.46 4499744399 4.2.2013 Swilans, Erik Glenalta, SA 5052 13.63 448662368 9.12.2012 Swi	Smith, Phil				
Snares, Stephen Happy Valley, SA 5159 19.76 1299644245 8.6.2012 Spicer, Richard Clapham, SA 5062 15.36 9743436842 4.10.2012 Spooner, Philip John Christies Beach, SA 5165 12.93 8147449980 4.10.2012 Stagbouer, Robert Milton Wynn Vale, SA 5127 14.08 8755582979 8.2.2013 Steel, Christine Seaton, SA 5023 14.85 5123896340 4.10.2012 Strardins, Amalia Davoren Park, SA 5044 16.17 7623578330 4.2.2013 Storrie, Klara Davoren Park, SA 5015 19.31 5208791326 5.3.2012 Strazdins, Amalia Oaklands Park, SA 5046 15.04 3697059372 9.10.2012 Sulzmann, Ian Happy Valley, SA 5159 10.87 0017347466 6.1.2013 Sutton, Chantelle New Port, SA 5015 13.63 4486662368 9.12.2012 Svitta, Erik Glenalta, SA 5052 15.46 449974399 4.2.2013 Switt, Jimmes Forestville, SA 5035 13.20 9649335222 4.2012 Sykes, Judi					
Spicer, Richard Clapham, SÅ 5062 15.36 9743436842 4.10.2012 Sponer, Philip John Christies Beach, SA 5165 12.93 8147449980 4.10.2012 Stagbouer, Robert Milton Wyn Vale, SA 5127 14.08 8755582979 8.2.2013 Steel, Christine Seaton, SA 5023 14.85 5123896340 4.10.2012 Sterzi, Matthew J Somerton Park, SA 5044 16.17 7623578330 4.2.2013 Storrie, Klara Davoren Park, SA 5046 15.04 3697059372 9.10.2012 Strands Hair Design Paradise, SA 5075 19.31 5208791326 6.12013 Sulzmann, Ian Happy Valley, SA 5159 10.87 0017347466 6.12013 Summer-Lovett, Monty Brompton, SA 5007 16.92 4350306879 11.8.2012 Svitans, Erik Glenalta, SA 5052 15.46 4499744399 4.2.2013 Swart, Elizabeth Woodville Gardens, SA 5012 11.09 1061139494 4.10.2012 Swift, James Forestville, SA 5035 13.20 9649335222 4.42012 Symon	Snares Stephen				
Spooner, Philip John Christies Beach, SA 5165 12.93 8147449980 4.10.2012 Stagbouer, Robert Milton Wynn Vale, SA 5127 14.08 8755582979 8.2.2013 Steel, Christine Scaton, SA 5023 14.85 5123896340 4.10.2012 Sterzl, Matthew J Somerton Park, SA 5113 16.11 7902945280 4.10.2012 Strands Hair Design Paradise, SA 5075 19.31 5208791326 5.3.2012 Strazdins, Amalia Oaklands Park, SA 5159 10.87 0017347466 6.1.2013 Sutmann, Ian Happy Valley, SA 5015 13.63 4486662368 9.12.2012 Svitton, Chantelle New Port, SA 5015 13.63 4486662368 9.12.2012 Svittans, Erik Glenalta, SA 5052 15.46 4499744399 4.2.2013 Swart, Elizabeth Woodville Gardens, SA 5012 11.09 1061139494 4.10.2012 Syles, Judith Ingle Farm, SA 5098 14.98 0291684226 4.10.2012 Syles, Judith Ingle Farm, SA 5099 12.24 5133457043 4.2.2013					4.10.2012
Steel, Christine Seaton, SA 5023 14.85 5123896340 4.10.2012 Sterzl, Matthew J Somerton Park, SA 5044 16.17 7623578330 4.2.2013 Storrie, Klara Davoren Park, SA 5013 16.11 7902945280 4.10.2012 Strands Hair Design Paradise, SA 5075 19.31 5208791326 5.3.2012 Strazdins, Amalia Oaklands Park, SA 5159 10.87 0017347466 6.1.2013 Summer-Lovett, Monty Brompton, SA 5007 16.92 4350306879 11.8.2012 Sutton, Chantelle New Port, SA 5015 13.63 4486662368 9.12.2012 Svilans, Erik Glenalta, SA 5052 15.46 4499744399 4.2.2013 Swart, Elizabeth Woodville Gardens, SA 5012 11.09 1061139494 4.10.2012 Sylkes, Judith Ingle Farm, SA 5098 14.98 0291684226 4.10.2012 Symons, Patricia Peterborough, SA 5422 15.57 0816804388 4.10.2012 Taylor, Peter Hawthorn, SA 5062 15.49 3435863822 4.10.2012 Taylor, Sott Joseph </td <td>Spooner, Philip John</td> <td>Christies Beach, SA 5165</td> <td></td> <td>8147449980</td> <td>4.10.2012</td>	Spooner, Philip John	Christies Beach, SA 5165		8147449980	4.10.2012
Sterzl, Matthew J Somerton Park, SA 5044 16.17 7623578330 4.2.2013 Storrie, Klara Davoren Park, SA 5113 16.11 7902945280 4.10.2012 Strands Hair Design Paradise, SA 5075 19.31 5208791326 5.3.2012 Strazdins, Amalia Oaklands Park, SA 5046 15.04 3697059372 9.10.2012 Sulzmann, Ian Happy Valley, SA 5159 10.87 0017347466 6.1.2013 Summer-Lovett, Monty Brompton, SA 5007 16.92 4350306879 11.8.2012 Svilans, Erik Glenalta, SA 5052 15.46 4499744399 4.2.2013 Swart, Elizabeth Woodville Gardens, SA 5012 11.09 1061139494 4.10.2012 Swift, James Forestville, SA 5035 13.20 9649335222 4.4.2012 Symons, Patricia Peterborough, SA 5422 15.57 0816804388 4.10.2012 Symons, Patricia Peterborough, SA 5062 15.49 3435863822 4.10.2012 Taylor, Peter Hawthorn, SA 5062 15.49 3435863822 4.10.2012 Taylor, Scott Joseph Blakeview, SA 5114 11.08 5560322696 <td< td=""><td></td><td></td><td></td><td></td><td>8.2.2013</td></td<>					8.2.2013
Storrie, Klara Davoren Park, SA 5113 16.11 7902945280 4.10.2012 Strands Hair Design Paradise, SA 5075 19.31 5208791326 5.3.2012 Strazdins, Amalia Oaklands Park, SA 5046 15.04 3697059372 9.10.2012 Strazdins, Amalia Happy Valley, SA 5159 10.87 0017347466 6.1.2013 Sulzmann, Ian Happy Valley, SA 5015 13.63 448662368 9.12.2012 Sutton, Chantelle New Port, SA 5015 13.63 4486662368 9.12.2012 Svitans, Erik Glenalta, SA 5052 15.46 4499744399 4.2.2013 Swart, Elizabeth Woodville Gardens, SA 5012 11.09 1061139494 4.10.2012 Syift, James Forestville, SA 5035 13.20 9649335222 4.4.2012 Sykes, Judith Ingle Farm, SA 5098 14.98 0291684226 4.10.2012 Symons, Patricia Peterborough, SA 5422 15.57 0816804388 4.10.2012 Tamblyn, Peter Hawthorn, SA 5062 15.49 3435863822 4.10.2012 Taylor, Scot	,				
Strands Hair Design Paradise, SA 5075 19.31 5208791326 5.3.2012 Strazdins, Amalia Oaklands Park, SA 5046 15.04 3697059372 9.10.2012 Sulzmann, Ian Happy Valley, SA 5159 10.87 0017347466 6.1.2013 Summer-Lovett, Monty Brompton, SA 5007 16.92 4350306879 11.8.2012 Sutton, Chantelle New Port, SA 5015 13.63 4486662368 9.12.2012 Svilans, Erik Glenalta, SA 5052 15.46 4499744399 4.2.2013 Swart, Elizabeth Woodville Gardens, SA 5012 11.09 1061139494 4.10.2012 Sykes, Judith Ingle Farm, SA 5098 14.98 0291684226 4.10.2012 Symons, Patricia Peterborough, SA 5422 15.57 0816804388 4.10.2012 Tamblyn, Peter Hawthorn, SA 5062 15.49 3435863822 4.10.2012 Taylor, Scott Joseph Blakeview, SA 5114 11.08 5560322696 5.3.2012 Taylor, Steven Sturt, SA 5047 13.78 2065071380 9.10.2012 Teague, Grego					
Sulzmann, Ian Happy Valley, SA 5159 10.87 0017347466 6.1.2013 Summer-Lovett, Monty Brompton, SA 5007 16.92 4350306879 11.8.2012 Sutton, Chantelle New Port, SA 5015 13.63 4486662368 9.12.2012 Svilans, Erik Glenalta, SA 5052 15.46 4499744399 4.2.2013 Swart, Elizabeth Woodville Gardens, SA 5012 11.09 1061139494 4.10.2012 Sykes, Judith Ingle Farm, SA 5098 14.98 0291684226 4.10.2012 Symons, Patricia Peterborough, SA 5422 15.57 0816804388 4.10.2012 Talbot, Matthew John Hallett Cove, SA 5158 10.00 3047031974 7.6.2012 Taylor, Peter Hawthorn, SA 5062 15.49 3435863822 4.10.2012 Taylor, Scott Joseph Blakeview, SA 5114 11.08 5560322696 5.3.2012 Teague, Gregory Parafield Gardens, SA 5107 18.80 9848832972 4.10.2012 Teng, Suay Tee Parafield Gardens, SA 5107 10.42 3717926428 4.10.2012	Strands Hair Design				5.3.2012
Summer-Lovett, Monty Brompton, SA 5007 16.92 4350306879 11.8.2012 Sutton, Chantelle New Port, SA 5015 13.63 4486662368 9.12.2012 Svilans, Erik Glenalta, SA 5052 15.46 4499744399 4.2.2013 Swart, Elizabeth Woodville Gardens, SA 5012 11.09 1061139494 4.10.2012 Sykes, Judith Ingle Farm, SA 5098 14.98 0291684226 4.10.2012 Symons, Patricia Peterborough, SA 5422 15.57 0816804388 4.10.2012 Talbot, Matthew John Hallett Cove, SA 5158 10.00 3047031974 7.6.2012 Taylor, Peter Hawthorn, SA 5062 15.49 3435863822 4.10.2012 Taylor, Scott Joseph Blakeview, SA 5114 11.08 5500322696 5.3.2012 Taylor, Steven Sturt, SA 5047 13.78 2065071380 9.10.2012 Teague, Gregory Parafield Gardens, SA 5107 18.80 9848832972 4.10.2012 Teng, Suay Tee Parafield Gardens, SA 5031 14.25 7814323468 311.2013 T	Strazdins, Amalia				9.10.2012
Sutton, Chantelle New Port, SA 5015 13.63 4486662368 9.12.2012 Svilans, Erik Glenalta, SA 5052 15.46 4499744399 4.2.2013 Swart, Elizabeth Woodville Gardens, SA 5012 11.09 1061139494 4.10.2012 Swift, James Forestville, SA 5035 13.20 9649335222 4.4.2012 Sykes, Judith Ingle Farm, SA 5098 14.98 0291684226 4.10.2012 Symons, Patricia Peterborough, SA 5422 15.57 0816804388 4.10.2012 Talbot, Matthew John Hallett Cove, SA 5158 10.00 3047031974 7.6.2012 Taylor, Peter Hawthorn, SA 5062 15.49 3435863822 4.10.2012 Taylor, Scott Joseph Blakeview, SA 5114 11.08 5560322696 5.3.2012 Taylor, Steven Sturt, SA 5047 13.78 2065071380 9.10.2012 Teague, Gregory Parafield Gardens, SA 5107 18.80 9848832972 4.10.2012 Terzis, Christine Torrensville, SA 5031 14.25 7814323468 311.2013 Tester, G	,				
Svilans, Erik Glenalta, SA 5052 15.46 4499744399 4.2.2013 Swart, Elizabeth Woodville Gardens, SA 5012 11.09 1061139494 4.10.2012 Swift, James Forestville, SA 5035 13.20 9649335222 4.4.2012 Sykes, Judith Ingle Farm, SA 5098 14.98 0291684226 4.10.2012 Symons, Patricia Peterborough, SA 5422 15.57 0816804388 4.10.2012 Talbot, Matthew John Hallett Cove, SA 5158 10.00 3047031974 7.6.2012 Tamblyn, Peter Hawthorn, SA 5062 15.49 3435863822 4.10.2012 Taylor, Peter Highbury, SA 5089 12.24 5133457043 4.2.2013 Taylor, Scott Joseph Blakeview, SA 5114 11.08 5560322696 5.3.2012 Taglor, Steven Sturt, SA 5047 13.78 2065071380 9.10.2012 Teague, Gregory Parafield Gardens, SA 5107 10.42 3717926428 4.10.2012 Terg, Suay Tee Parafield Gardens, SA 5031 14.25 7814323468 311.2013 Tester, Gra					
Swart, Élizabeth Woodville Gardens, SA 5012 11.09 1061139494 4.10.2012 Swift, James Forestville, SA 5035 13.20 9649335222 4.4.2012 Sykes, Judith Ingle Farm, SA 5098 14.98 0291684226 4.10.2012 Symons, Patricia Peterborough, SA 5422 15.57 0816804388 4.10.2012 Talbot, Matthew John Hallett Cove, SA 5158 10.00 3047031974 7.6.2012 Tamblyn, Peter Hawthorn, SA 5062 15.49 3435863822 4.10.2012 Taylor, Peter Highbury, SA 5089 12.24 5133457043 4.2.2013 Taylor, Scott Joseph Blakeview, SA 5114 11.08 5560322696 5.3.2012 Taylor, Steven Sturt, SA 5047 13.78 2065071380 9.10.2012 Teague, Gregory Parafield Gardens, SA 5107 18.80 9848832972 4.10.2012 Tergis, Suay Tee Parafield Gardens, SA 5017 10.42 3717926428 4.10.2012 Tester, Graham Glenelg North, SA 5045 13.13 9588925726 4.10.2012 T					
Swift, JamesForestville, SA 503513.2096493352224.4.2012Sykes, JudithIngle Farm, SA 509814.9802916842264.10.2012Symons, PatriciaPeterborough, SA 542215.5708168043884.10.2012Talbot, Matthew JohnHallett Cove, SA 515810.0030470319747.6.2012Tamblyn, PeterHawthorn, SA 506215.4934358638224.10.2012Taylor, PeterHighbury, SA 508912.2451334570434.2.2013Taylor, Scott JosephBlakeview, SA 511411.0855603226965.3.2012Taylor, StevenSturt, SA 504713.7820650713809.10.2012Teague, GregoryParafield Gardens, SA 510718.8098488329724.10.2012Terg, Suay TeeParafield Gardens, SA 510710.4237179264284.10.2012Tert, ChristineTorrensville, SA 503114.257814323468311.2013Tester, GrahamGlenelg North, SA 504513.1395889257264.10.2012Thakur, KamalSouth Plympton, SA 503816.3368961363635.4.2012Therattil, RejiMansfield Park, SA 501216.17577288700310.1.2013	Swart, Elizabeth				
Symons, PatriciaPeterborough, SA 542215.5708168043884.10.2012Talbot, Matthew JohnHallett Cove, SA 515810.0030470319747.6.2012Tamblyn, PeterHawthorn, SA 506215.4934358638224.10.2012Taylor, PeterHighbury, SA 508912.2451334570434.2.2013Taylor, Scott JosephBlakeview, SA 511411.0855603226965.3.2012Taylor, StevenSturt, SA 504713.7820650713809.10.2012Teague, GregoryParafield Gardens, SA 510718.8098488329724.10.2012Terzis, ChristineTorrensville, SA 503114.25781432346831.1.2013Tester, GrahamGlenelg North, SA 504513.139589257264.10.2012Thakur, KamalSouth Plympton, SA 503816.3368961363635.4.2012Therattil, RejiMansfield Park, SA 501216.17577288700310.1.2013	Swift, James	Forestville, SA 5035	13.20		4.4.2012
Talbot, Matthew JohnHallett Cove, SA 515810.0030470319747.6.2012Tamblyn, PeterHawthorn, SA 506215.4934358638224.10.2012Taylor, PeterHighbury, SA 508912.2451334570434.2.2013Taylor, Scott JosephBlakeview, SA 511411.0855603226965.3.2012Taylor, StevenSturt, SA 504713.7820650713809.10.2012Teague, GregoryParafield Gardens, SA 510718.8098488329724.10.2012Terzis, ChristineTorrensville, SA 503114.25781432346831.1.2013Tester, GrahamGlenelg North, SA 504513.139589257264.10.2012Thexatti, RejiMansfield Park, SA 501216.17577288700310.1.2013					
Tamblyn, PeterHawthorn, SA 506215.4934358638224.10.2012Taylor, PeterHighbury, SA 508912.2451334570434.2.2013Taylor, Scott JosephBlakeview, SA 511411.0855603226965.3.2012Taylor, StevenSturt, SA 504713.7820650713809.10.2012Teague, GregoryParafield Gardens, SA 510718.8098488329724.10.2012Terzis, ChristineTorrensville, SA 503114.25781432346831.1.2013Tester, GrahamGlenelg North, SA 504513.1395889257264.10.2012Thakur, KamalSouth Plympton, SA 503816.3368961363635.4.2012Therattil, RejiMansfield Park, SA 501216.17577288700310.1.2013					
Taylor, PeterHighbury, SA 508912.2451334570434.2.2013Taylor, Scott JosephBlakeview, SA 511411.0855603226965.3.2012Taylor, StevenSturt, SA 504713.7820650713809.10.2012Teague, GregoryParafield Gardens, SA 510718.8098488329724.10.2012Terzis, ChristineTorrensville, SA 503114.25781432346831.1.2013Tester, GrahamGlenelg North, SA 504513.1395889257264.10.2012Thakur, KamalSouth Plympton, SA 503816.3368961363635.4.2012Therattil, RejiMansfield Park, SA 501216.17577288700310.1.2013					
Taylor, Scott JosephBlakeview, SA 511411.0855603226965.3.2012Taylor, StevenSturt, SA 504713.7820650713809.10.2012Teague, GregoryParafield Gardens, SA 510718.8098488329724.10.2012Teng, Suay TeeParafield Gardens, SA 510710.4237179264284.10.2012Terzis, ChristineTorrensville, SA 503114.257814323468311.2013Tester, GrahamGlenelg North, SA 504513.1395889257264.10.2012Thakur, KamalSouth Plympton, SA 503816.3368961363635.4.2012Therattil, RejiMansfield Park, SA 501216.17577288700310.1.2013	Taylor, Peter				
Teague, GregoryParafield Gardens, SA 510718.8098488329724.10.2012Teng, Suay TeeParafield Gardens, SA 510710.4237179264284.10.2012Terzis, ChristineTorrensville, SA 503114.25781432346831.1.2013Tester, GrahamGlenelg North, SA 504513.1395889257264.10.2012Thakur, KamalSouth Plympton, SA 503816.3368961363635.4.2012Therattil, RejiMansfield Park, SA 501216.17577288700310.1.2013	Taylor, Scott Joseph	Blakeview, SA 5114	11.08	5560322696	5.3.2012
Teng, Suay TeeParafield Gardens, SA 510710.4237179264284.10.2012Terzis, ChristineTorrensville, SA 503114.25781432346831.1.2013Tester, GrahamGlenelg North, SA 504513.1395889257264.10.2012Thakur, KamalSouth Plympton, SA 503816.3368961363635.4.2012Therattil, RejiMansfield Park, SA 501216.17577288700310.1.2013	Taylor, Steven				9.10.2012
Terzis, Christine Torrensville, SA 5031 14.25 7814323468 31.1.2013 Tester, Graham Glenelg North, SA 5045 13.13 9588925726 4.10.2012 Thakur, Kamal South Plympton, SA 5038 16.33 6896136363 5.4.2012 Therattil, Reji Mansfield Park, SA 5012 16.17 5772887003 10.1.2013			18.80		
Tester, Graham Glenelg North, SA 5045 13.13 9588925726 4.10.2012 Thakur, Kamal South Plympton, SA 5038 16.33 6896136363 5.4.2012 Therattil, Reji Mansfield Park, SA 5012 16.17 5772887003 10.1.2013					
Thakur, Kamal South Plympton, SA 5038 16.33 6896136363 5.4.2012 Therattil, Reji Mansfield Park, SA 5012 16.17 5772887003 10.1.2013	Tester, Graham				4.10.2012
	Thakur, Kamal	South Plympton, SA 5038	16.33	6896136363	5.4.2012
Inomas, Leign North Adelaide, SA 5006 10.73 7761842680 7.5.2012	Therattil, Reji				10.1.2013
	Inomas, Leigh	North Adelaide, SA 5006	10.73	7761842680	7.5.2012

Name a	nd Address of Owner	Amount \$	Description of Unclaimed Money	Date
Thomas, Paul	Elizabeth East, SA 5112	13.12	5516578452	4.10.2012
Thomas, Marcene	Snowtown, SA 5520	19.99	4446064610	4.10.2012
Threadgold, Margaret	Sturt, SA 5047	12.02	2620070355	9.2.2013
Threlfall, Sharon	Woodcroft, SA 5162	11.39	9291594123	9.2.2013
Tibaldi, Frank	Kidman Park, SA 5025	14.59	2256377096	4.4.2012
Tiwari, Surya	Marleston, SA 5033	17.10	4264172643	9.11.2012
Townsley, Linda	Craigmore, SA 5114	11.13 10.76	7452657550	9.10.2012
Traeger, Jacinta N Trepa, Andrzej	St Morris, SA 5068 Northgate, SA 5085	10.76	2987858802 4501819008	8.2.2012 4.10.2012
Trinh, Anh	Woodville Gardens, SA 5012	15.58	0464315863	4.2.2012
Trott, Daryl	Woodcroft, SA 5162	14.49	8280615621	7.11.2012
Tsiaoussidis, John and Paola	CAMPBELLTOWN, SA 5074	15.90	3835659862	4.10.2012
Tuendemann, Merlin A	Paradise, SA 5075	10.31	9620621380	8.8.2012
Turbill, Wayne	Modbury, SA 5092	13.90	1446810684	4.10.2012
Turner, David	Whyalla Stuart, SA 5608	13.46	7680106872	5.10.2012
Turner, Kellie	Seacliff, SA 5049	18.80	1289633422	9.10.2012
Urwin, Kathryn	Balaklava, SA 5461	11.75	8523647774	23.1.2013
Van Balen, Greg	Craigmore, SA 5114	17.53	9481430740	10.3.2012
Van Berlo, Nathan	Glenelg North, SA 5045	12.56	9314010642	9.1.2013
Van Der Zalm, Courtney	Noarlunga Downs, SA 5168	16.48	0844075942	9.10.2012
Van Rossen, Lydia	Prospect, SA 5082	11.13	8529797428	11.1.2013
Vandenhurk, Belinda	Morphett Vale, SA 5162	11.41	0633711590	9.10.2012
Vanderhaak, Ricki	Paralowie, SA 5108	12.90	6206967978	4.10.2012
Vardon, Joan	Woodville West, SA 5011	15.80	6530993539	4.4.2012
Varley, Graham	Davoren Park, SA 5113	19.16	6729114746	11.9.2012
Vaughan, Maxine	Penola, SA 5277	14.96	3985759812	7.5.2012
Vickery-Howe, Edward	Tranmere, SA 5073	14.84	6115047178	4.10.2012
Vinen, Matthew	Royal Park, SA 5014	10.60	9342504350	6.8.2012
Vo, Jimme	Tea Tree Gully, SA 5091	18.78 17.83	7334708764	9.11.2012
Vogt, Andrew Vogt, Shane	Surrey Downs, SA 5126 Barmera, SA 5345	17.69	7609665006 5387893968	4.10.2012 7.5.2012
Waite, Kylie	O'Sullivan Beach, SA 5166	17.09	2395052997	5.10.2012
Walker, Sonia	Ascot Park, SA 5043	11.87	8430580548	5.10.2012
Walker, Geoff	Netley, SA 5037	10.93	5601380498	4.10.2012
Wallis, John	Fisherman Bay, SA 5522	17.40	6459264452	10.2.2012
Wang, Yihan	Adelaide, SA 5000	10.64	0743915984	5.8.2012
Wang, Yagxu	Adelaide, SA 5000	13.77	2415536984	9.10.2012
Ward, Brenton	Stirling, SA 5152	17.09	3468234058	9.10.2012
Warner, Brenton	Aldinga Beach, SA 5173	16.34	2535827372	4.10.2012
Warrener, Peter	Elizabeth North, SA 5113	12.51	3544273842	4.10.2012
Wassermann, Rohan	Wynn Vale, SA 5127	13.13	5537658900	8.2.2012
Watkins, Barbara	Seaton, SA 5023	15.73	1923961658	9.10.2012
Watkins, Marleen	Naracoorte, SA 5271	15.88	8960427466	4.10.2012
Webb, Janice	Ridgehaven, SA 5097	10.54	0351562964	10.1.2013
Weir Zachary	Munno Para, SA 5115	18.23	1540795267	5.4.2012
Weng, Yiao	Port Adelaide, SA 5015	10.31	4575194435	4.2.2013
Wheaton, Hannah Jean	Payneham South, SA 5070	18.19	3310508006	5.10.2012
Whitaker, David	Pooraka, SA 5095	10.85	1915799659	9.10.2012
White, Jessica	Elizabeth Downs, SA 5113	10.46	5520431684	7.5.2012
Whiting, Merrilyn Whittle, Thomas	Modbury Heights, SA 5092	17.72 10.91	9595673064	4.10.2012
Wiair, Barbara	Seacombe Heights, SA 5047 Parafield Gardens, SA 5107	14.03	9674132288 4263103696	4.10.2012 4.10.2012
Wilkin, Daniel	Walkley Heights, SA 5098	17.12	6477887496	4.10.2012
Williams, Barry	Windsor Gardens, SA 5087	16.17	9774150971	4.2.2012
Williams, Paul	Morphett Vale, SA 5162	11.28	3995308518	7.11.2012
Williams, Richard	Morphett Vale, SA 5162	20.00	7290742289	10.2.2012
Williams, Kylie	Pooraka, SA 5095	18.18	4675213692	8.6.2012
Williams, Lynne	Christie Downs, SA 5164	14.95	0408322478	4.10.2012
Willox, Andrew	Bordertown, SA 5268	20.00	0053858974	10.9.2012
Wilson, Sheena	Christie Downs, SA 5164	18.98	1743331960	4.10.2012
Wilton, Rosemary	Lameroo, SA 5302	14.48	2180391726	31.1.2013
Winen Warehouse	Lobethal, SA 5241	11.19	1447920952	9.10.2012
Witham, Claire	Noarlunga Downs, SA 5168	11.32	5095089037	23.1.2013
Wollschlager, Darren	Craigmore, SA 5114	18.06	3341957895	8.10.2012
Woodfine, Perry	Harrogate, SA 5244	11.07	6310567968	9.11.2012
Wyers, Cathryn	Brighton, SA 5048	14.43	7779661099	10.4.2012
Xiao, Wenting	Adelaide, SA 5000	17.78	2177136944	5.11.2012
Xie, Baohui	St Agnes, SA 5097	12.39	7877142713	26.2.2013
Zamfir, Anina	Ingle Farm, SA 5098	18.78	7076622315	9.1.2013
Zammit, Antonia	Edwardstown, SA 5039	16.59	9240791117	9.10.2012
Zang, Beverley	Gulfview Heights, SA 5096	15.44	9454513648	9.11.2012
Zeiher, Jennifer	Crafers West, SA 5152 Klemzig, SA 5087	13.57 11.88	9844591398 8504455567	6.4.2012 6.1.2013
Zhao, Susie				

=

NOTICE SUBMISSION

Notices for publication must be submitted before 4 p.m. Tuesday, the week of intended gazettal.

Proofs of formatted content are supplied for all notice submissions. Alterations must be returned before 4 p.m. Wednesday.

The SA Government Gazette is compiled and published each Thursday. Requests to withdraw submitted notices must be received before 10 a.m. on the day of publication.

Gazette notices should be emailed as Word files—and signed PDF files if applicable in the following format:

- Title (name of the governing legislation/department/organisation)
- Subtitle (description of notice)
- A structured body of text
- Date of authorisation
- Name, position, and department/organisation of the authorising person

Please provide the following information in your email:

- Date of intended gazettal
- Details that may impact on publication of the notice
- Email address and phone number of the person authorising the submission
- Name of the person and organisation to be charged for the notice, if applicable
- Request for a quote, if required
- Purchase order, if required

EMAIL:	governmentgazettesa@sa.gov.au
PHONE:	(08) 8207 1025
WEBSITE:	www.governmentgazette.sa.gov.au