

THE SOUTH AUSTRALIAN GOVERNMENT GAZETTE

PUBLISHED BY AUTHORITY

Adelaide, Thursday, 31 October 2019

CONTENTS

Appointments, Resignations, Etc	
Corporations and District Councils-Notices	3677
Disability Inclusion Act 2018 (SA)-Notice	
Education Act 1972-Notices	3591
Employment Agents Registration Act 1993-Notice	3727
Fisheries Management Act 2007-Notices	3592
Fisheries Management (Prawn Fisheries)	
Regulations 2017—Notices	3593
Housing Improvement Act 2016-Notices	3596
Justices of the Peace Act 2005-Notice	3596
Land Acquisition Act 1969-Notice	3597
Liquor Licensing Act 1997-Notices	3597
Major Events Act 2013-Notice	3603
Mental Health Act 2009-Notice	3605
Mining Act 1971—Notices	3605
National Electricity Law-Notice	3727
National Parks and Wildlife (National Parks)	
Regulations 2016—Notices	
Petroleum and Geothermal Energy Act 2000-Notices	3611
Planning, Development and Infrastructure Act 2016-	
Notice	3612

Proclamations	3618
Radiation Protection and Control Act 1982-Notices	3613
REGULATIONS	
Planning, Development and Infrastructure Act 2016— (No. 225 of 2019) Controlled Substances Act 1984—(No. 226 of 2019)	
Spent Convictions Act 2009—(No. 227 of 2019) National Parks and Wildlife Act 1972—	
(No. 228 of 2019)	3627
Road Traffic Act 1961—Notice	3614
RULES OF COURT	
District Court Civil Supplementary Rules 2014—	
(Amendment No. 9)	3676
South Australian Water Corporation Act 1994—Notice Trustee Act 1936—Administration of Estates	
Water Mains and Sewers-Mains Laid, Replaced Etc	3615
Wilderness Protection Regulations 2006—Notice	3616

All public Acts appearing in this gazette are to be considered official, and obeyed as such

Printed and published weekly by authority of S. SMITH, Government Printer, South Australia \$7.70 per issue (plus postage), \$387.60 per annual subscription—GST inclusive Online publications: <u>www.governmentgazette.sa.gov.au</u>

31 October 2019

His Excellency the Governor in Executive Council has Consultative Council, pursuant to the provisions of the Fair V Member: from 31 October 2019 until 16 March 2022	been pleased to appoint the undermenti	rtment of the Premier and Cabinet Adelaide, 31 October 2019 foned to the Industrial Relations
Christopher David Morey	By command,	
	by command,	STEVEN SPENCE MARSHALL Premier
T&F/102CS		Fleinier
	Dena	artment of the Premier and Cabinet
	1	Adelaide, 31 October 2019
His Excellency the Governor in Executive Council has been South Australia Board of Management, pursuant to the provi Member: from 1 November 2019 until 31 October 2021 Pauline Joanne Denley Nigel McBride	pleased to appoint the undermentioned to t sions of the Return to Work Corporation o	he Return to Work Corporation of f South Australia Act 1994:
Member: from 1 November 2019 until 31 October 2022 Christopher Robert John Latham William Middleton Griggs		
Yvonne Sneddon	By command,	
		STEVEN SPENCE MARSHALL Premier
T&F19/099CS		
	Depa	artment of the Premier and Cabinet Adelaide, 31 October 2019
His Excellency the Governor in Executive Council has bee Trust Board of Management, pursuant to the provisions of th Member: from 1 November 2019 until 30 June 2021 Shona Eliza Reid Gary Peter Bonato	en pleased to appoint the undermentioned le South Australian Housing Trust Act 199	to the South Australian Housing 5:
	By command,	STEVEN SPENCE MARSHALL
MHACS19006		Premier
	Depa	rtment of the Premier and Cabinet Adelaide, 31 October 2019
His Excellency the Governor in Executive Council has been Innovation and Skills to be also Acting Minister for Tr 8 November 2019 inclusive, during the absence of the Honor	ade, Tourism and Investment for the pe	Gregory Pisoni, MP, Minister for eriod from 3 November 2019 to
	By command,	STEVEN SPENCE MARSHALL
19TTICS/00022		Premier
	Depa	rtment of the Premier and Cabinet Adelaide, 31 October 2019
His Excellency the Governor in Executive Council has been South Australian Civil and Administrative Tribunal for a 16 November 2022 - pursuant to the provisions of the South Candida Jane D'Arcy Ashley David Files Timothy David Griffin	term of three years commencing on 17	November 2019 and expiring on
Marten Thomas Kennedy Richard Roland Schroeder		
Edward Stratton-Smith	By command,	
		STEVEN SPENCE MARSHALL Premier
AG00147-19CS		
	INCLUSION ACT 2018 (SA) Visability Inclusion Plan	
I, MICHELLE LENSINK MLC, Minister for Human Serv committed, hereby publish the State Disability Inclusion Plan Dated: 28 October 2019	vices, to whom the Disability Inclusion A	act 2018 (SA) (the Act) has been

MICHELLE LENSINK MLC Minister for Human Services

INCLUSIVE SA

State Disability Inclusion Plan 2019–2023 Government of South Australia

Acknowledgement of Country

The South Australian Government acknowledges and respects Aboriginal people as the State's first people and recognises their traditional relationship with Country.

We acknowledge that the spiritual, social, cultural and economic practices of Aboriginal people come from their traditional lands and waters, and that the cultural and heritage beliefs, languages and laws are still of importance today.

Minister's message

I am proud to deliver South Australia's first State Disability Inclusion Plan – Inclusive SA – established as part of the *Disability* Inclusion Act 2018 (SA).

South Australians living with disability and those in the service delivery sector have experienced their largest ever reforms with the recent full transition to the National Disability Insurance Scheme (NDIS). While around 30,000 people are now receiving supports, one in five report living with disability in South Australia, highlighting the importance of inclusion planning.

In this new era of disability service delivery, development of the state plan has provided the opportunity to consult with members of the community with lived experience, in order to learn more about how the State Government can foster inclusion and accessibility in new ways. I am grateful to the many hundreds of South Australians who contributed to the consultation process through forums, emails, phone calls and online discussions.

Inclusive SA paves the way for a whole-of-government approach to inclusion, and I look forward to continuing the team effort required to bring about the necessary changes. Inclusivity benefits all South Australians, and together with local councils and State Government agencies, we are committed to delivering the economic and social benefits of a more inclusive state.

MICHELLE LENSINK MLC Minister for Human Services

Inclusive SA

It is time for the State Government to lead by example and work to improve access and inclusion for people with disability. Inclusive SA is our commitment to create a more inclusive South Australia. It is our first State Disability Inclusion Plan and it will bring State Government agencies and local councils together to reduce the barriers faced by people living with disability.

In 2018, the *Disability Inclusion Act 2018* (SA) was passed because we recognised that a stronger commitment was needed. This plan, and the Disability Access and Inclusion Plans (DAIPs) that State Government agencies and local councils will develop, will help ensure that new strategies address barriers and promote positive action.

Inclusive SA sets out specific actions for State Government agencies and local councils ('State authorities') to achieve. These will support the implementation of the *National Disability Strategy 2010–2020* (NDS) and the principles agreed in the *United Nations Convention on the Rights of Persons with Disabilities* (UNCRPD). Inclusive SA also complements the NDIS, as it aims to address access and inclusion for all South Australians living with disability, including people who are not NDIS participants.

While Inclusive SA sets the focus for the next four years, it is also a living document that will respond to shifting priorities and new information, as governments across Australia are working together to design a new national disability strategy for 2020 and beyond. Inclusive SA will also be updated to reflect social, political and environmental changes as well as any response to recommendations made by the Royal Commission into Violence, Abuse, Neglect and Exploitation of People with Disability. A revised plan will be published in 2021.

Community consultation

More than 300 enthusiastic people generated around one thousand ideas to help us develop Inclusive SA. The community shared examples of good practice and discussed where improvements could be made. People with lived experience of disability provided valuable input into the themes and priorities.

Working together, participants told us that people living with disability want to:

- be treated with respect and dignity
- find meaning in their lives
- make their own decisions
- be actively involved in their communities
- live somewhere that feels like home
- be able to get to places
- receive an education
- work
- feel safe
- have fun
- make friends
- be connected and informed understand their rights
- have access to the services they need.

Participants in the community consultation considered the specific situations of people from culturally and linguistically diverse backgrounds, Aboriginal and Torres Strait Islander peoples, women and children. The actions in this plan take those considerations into account. Further and more targeted consultation with these priority groups will take place during 2020 to ensure the revised plan in 2021 responds to their specific needs.

You can read more about what we heard during consultation in the consultation report found at www.inclusive.sa.gov.au

Principles

Principles are values that guide behaviour and create a shared understanding about what is important. This plan is based on the following principles for people living with disability:

- fundamental human rights, responsibility and autonomy
- individual worth and dignity
- participation in social and economic life
- the right to realise physical, social, sexual, reproductive, emotional and intellectual capacities
- the right to make decisions, including supported decisions and to take risks
- access to information in appropriate forms

31 October 2019

- respect for cultural or linguistic diversity, age, gender, sexual orientation and religious beliefs
- rights to privacy and confidentiality
- live free from neglect, abuse and exploitation
- rights to pursue complaints and access justice
- acknowledge and respect the crucial role of families, carers and significant persons freedom of association and support to engage in family, social and friendship activities
- respect the needs and rights of children as they develop
- acknowledge and respect the abilities, strengths, goals and needs of people living with disability.

Vision

Our vision is an accessible and inclusive South Australia based on fairness and respect.

To achieve this vision, Inclusive SA focuses on the following themes:

- Inclusive communities for all
- Leadership and collaboration
- Accessible communities ٠
- Learning and employment

Inclusive communities for all

Social inclusion is a priority for people living with disability as it affects all aspects of their lives. It is our aim that the contributions and rights of people living with disability are valued and understood by all South Australians and that their rights are promoted, upheld and protected. We also want to ensure that people living with disability are supported to advocate for their own rights.

Key words

Social inclusion, rights, community education and awareness, involvement in community.

'I' statements

- I am understood and valued
- I am included in the community
- I know my rights

Priority 1: Involvement in the community

Actions

- 1. Develop an event toolkit to promote accessible and inclusive practices for State authorities in community events.
- 2. Explore the redesign or creation of an app (or other medium) that displays existing and future services and facilities (such as toilets, eateries, sports and recreation facilities, parks and trails, arts organisations and cultural institutions, transport services, beaches that are wheelchair and disability-access friendly).
- Develop and promote inclusive play guidelines to guide local councils and other community groups in the development of 3. accessible and inclusive playgrounds and play spaces.
- Collaborate with relevant organisations to run disability access and inclusion awareness training for arts organisations, cultural 4. institutions, sporting organisations and clubs.
- 5. Explore opportunities to increase the involvement of children with disability in sports and cultural activities, for example:
 - expanding the Sports Voucher program for children living with disability
 - providing extra support for children living with disability to participate in VACSWIM
 - promoting the availability of arts programs for children living with disability.

Priority 2: Improving community understanding and awareness

Actions

- 6. Work with relevant State authorities to improve community understanding and awareness that complements and leverages the national effort under the National Disability Strategy 2010–2020 and the emerging national disability strategy for beyond 2020.
- Work with the Commonwealth Government to develop data indicators that measure changes in community attitudes about the 7. rights and needs of people living with disability.

Priority 3: Promoting the rights of people living with disability

Actions

- Review disability awareness training packages within State Government agencies, including public health settings, to establish 8. best practice and implement for new and existing employees.
- 9. Ensure induction of new State authority employees includes information about working with people living with disability.

Ouotes from the consultation

"Everyone has a responsibility to make our community inclusive"

"Fun is underrated"

"Attitudinal changes are key to making physical changes and removing barriers"

Being inclusive — Grants SA: Disability Inclusion, Department of Human Services

Disability inclusion has been included as a priority area within Grants SA funding rounds for 2019-20 to support innovation and opportunity for people living with disability.

The types of activities that may be considered to support disability inclusion include:

- the development of meaningful volunteer pathways
- programs in regional and rural communities
- improving wellbeing
- improving access to community centres, venues and social/support groups
- ensuring resources and communications are accessible
- investing in volunteer training and education.

Leadership and collaboration

People living with disability want to have a greater role in leading and contributing to government and community decision-making. It is our aim that the perspectives of people living with disability are actively sought and that they are supported to participate meaningfully in government and community consultation and engagement activities.

Kev words

Participation, decision-making, engagement, consultation, leadership.

'I' statements

- I am truly valued
- I can take action
- I can make my own life choices

Priority 4: Participation in decision-making

Action

- 10. Share the learnings of the improved Supported Decision-Making approach for people living in State Government accommodation services with State authorities.
- 11. State authorities to support young people living with disability to actively participate in decision-making.

Priority 5: Leadership and raising profile

Action

- Develop a communications strategy to promote BoardingCall, the South Australian Government recruitment register for 12. boards and committees, to ensure it is promoted to people living with disability.
- 13. Ensure high quality and co-ordinated engagement with the Royal Commission into Violence, Abuse, Neglect and Exploitation of People with Disability, including providing consistent, accurate and relevant information, through a dedicated response unit led by the Attorney-General's Department.

Priority 6: Engagement and consultation

Actions

- 14. Develop a toolkit that supports State authorities to consult and engage with people living with disability when developing policies and programs, which:
 - promotes and explains co-design principles
 - focuses on supports for consultation within regional South Australia.
- 15. Review the function of the Disability Engagement Group to:
 - ensure membership is focused on people living with disability and carers
 - increase membership in rural and regional areas
 - increase the use of the Disability Engagement Group members in decision-making and policy initiatives
 - support members to develop advisory and leadership skills.

Quotes from the consultation

"If you can get young people with disabilities used to being involved in decision-making, that would be a great step"

"Saying people were part of the discussion is not sufficient; the involvement must extend into the decision-making"

Accessible communities

The accessibility of the built environment, quality services and information is key to ensuring people living with disability are included and have the opportunity to equally participate in all aspects of community life. It is our aim to increase accessibility to public and community infrastructure, transport, services, information, sport and recreation and the greater community.

Kev words

Built environment, Universal Design, health, wellness, access to services, transport, housing, belonging, and community.

'I' statements

- I can live the life I want in my community
- I am included and can access everything I need
- I can access the information I need

Priority 7: Universal Design across South Australia

Actions

- 16. Elevate the design quality of South Australia's built environment and public realms through promoting design quality policy and the principles of Universal Design.
- 17. Explore the feasibility of adopting Universal Design procedures across State Government (as currently used by the Department of the Premier and Cabinet) in the design, construction, maintenance and procurement of all workplace environments, customer environments, systems, intranets and websites, and programs and policies. This will include:
 - applying Universal Design principles to sport and recreation infrastructure projects to support family friendly and accessible facilities
 - considering Universal Design principles in infrastructure works and maintenance across the Department for Environment and Water managed land, infrastructure and parks adopting Liveable Housing Australia design guidelines for all new build social housing stock

 - considering incorporating Universal Design principles in residential construction and maintenance specifications for SA Housing Authority houses
 - improving access for people living with disability in the redevelopment of the Sir Samuel Way and Supreme Court buildings.
- 18. Contribute to the national conversation on the possibility of introducing Silver or Gold level Liveable Housing standards for all new housing to be applied through the National Construction Code from 2022.

- 19. Local council access and inclusion planning to consider consultation outcomes including:
 - incorporating Universal Design principles in criteria for all new building and public projects and planning for programs, services and events
 - developing Universal Design training plans for staff and contractors
 - review of availability of accessible car parks.

Priority 8: Accessible and available information

Actions

- 20. Create the Inclusive SA website (and consider other communication media) to provide key resources for people living with disability and the community to raise awareness about disability.
- 21. Develop a toolkit to support State authorities to ensure communication about their services is available in a range of accessible formats. These may include easy read, Auslan, pictorial forms, large font, audible options, braille, closed captions and voice over.
- 22. Improve online accessibility of State Government websites, including through implementation of the Online Accessibility Policy and related guidelines.

Priority 9: Access to services

Actions

- 23. Continue to work collaboratively with the Commonwealth Government and the National Disability Insurance Agency (NDIA) to develop strategies to support a diverse disability workforce, including within regional South Australia.
- 24. Further develop Auslan interpreter capacity (by drawing on people with lived experience).
- 25. Develop and promote a toolkit for signage, wayfinding and multimedia devices for State authorities to support deaf, hard of hearing, blind, vision or hearing-impaired persons.
- 26. State authorities to consider including in their infrastructure maintenance and upgrade schedules the installation of signs on the front of public buildings indicating disability access (where this has been assessed by an accredited access consultant) and installation of multi-media devices in queues at service outlets to include people who are deaf, hard of hearing, vision-impaired or blind.
- 27. Implement the Canine Court Companion pilot project to provide increased practical support and assistance to vulnerable victims and prosecution witnesses involved with the Office of the Director of Public Prosecutions (ODPP).
- 28. Continue to work with the Commonwealth Government to reform the Disability Standards for Accessible Public Transport 2002.
- 29. Ensure the state-owned bus fleet is accessible, including disability awareness training for frontline public transport staff and the consideration of voice systems in buses that notify people of the next stop.
- 30. Promote liaison and communication links between health services and disability support services, and improve the continuity of supports, including psychosocial supports, during hospitalisation.
- 31. Consider establishing minimum standards for priority parks and reserves (including coasts, heritage places and Crown land) that improve access and inclusion for people living with disability and implement a program of priority actions, including exemplar visitor experiences.

Quotes from the consultation

"Educate the community about ABILITY"

"Everyone has different abilities. Make sure everyone has the opportunity to use their abilities"

Being inclusive —State Sports Park, Office for Recreation, Sport and Racing

The development of the new wind tunnel facility at State Sports Park will provide world class training facilities for elite and developing athletes and para-athletes.

Being inclusive — Glenthorne National Park, Department for Environment and Water

The State Government is creating Glenthorne National Park in Adelaide's southern suburbs. This new park is being developed using Universal Design principles and will be accessible and inclusive for the entire community. It will showcase the principles of Healthy Parks Healthy People – a partnership between the community, the Department for Environment and Water and Department for Health and Ageing that aims to improve our health and wellbeing through quality green space.

Being inclusive — Accessible website solution offered to all South Australian Government agencies, Department of the Premier and Cabinet

Audited by Vision Australia and user tested by Royal Society for the Blind (SA), Website Design System offers all South Australian Government agencies an accessible website solution through the Office for Digital Government, Department of the Premier and Cabinet. With increased accessibility as the reason for the development of government websites, Website Design System now provides agencies with a base website made up from over 30 modules built to the Web Content Accessibility Guidelines (WCAG AA). Each module is managed centrally. Upgrades and accessibility updates are developed, tested and deployed once at the top level. They then cascade to all sites. Supported by <u>South Australian Government's Online Accessibility Toolkit</u>, solutions like Website Design System are highly valuable for digital inclusion as it now means inclusion is part of the planning stages for digital resources. It is no longer a costly afterthought.

Being inclusive — Disability Housing, SA Housing Authority

The SA Housing Authority built 100 disability homes, many with bespoke designs to meet the specific needs of individual households. The disability housing, which was built to standards incorporating Universal Design and Liveable Housing Australia design guidelines, has now been completed and transferred to community housing providers to manage.

Learning and employment

Workforce participation is fundamental to social inclusion. It provides economic independence and choice, social connections and friendships, value, identity and belonging. It is our aim that people living with disability have access to inclusive places of study and that education and training provides pathways to meaningful and inclusive employment and volunteering opportunities.

Key words

Employment, education, volunteering, learning, training, ability, flexibility.

'I' statements

- I can make the most of my abilities
- I can contribute and know my contribution is valued
- I can have a fair go

Priority 10: Better supports within educational and training settings

Actions

- 32. State education and training sectors to support inclusive education culture and practices.
- 33. State education authorities to work in partnership with children, students, parents or carers, industries and the community to provide curriculum and learning opportunities that are personalised and tailored to the individual, and prepare for life beyond school.
- 34. Determine data required to measure and track the percentage of people living with disability participating and achieving in education and training.

Priority 11: Skill development through volunteering and support in navigating the pathway between learning and earning Actions

Actions

- 35. Explore how pathways can be improved from education and training settings to post learning.
- 36. State authorities to facilitate meaningful volunteering opportunities for people living with disability.

Priority 12: Improved access to employment opportunities and better support within workplaces

Actions

- 37. Support and promote the implementation of the Office of the Commissioner for Public Sector Employment's Public Sector Employment Strategy across the public sector.
- 38. Increase employment opportunities across all levels in the South Australian public sector through the targeting of job opportunities for people living with disability under section 65 of the *Public Sector Act 2009* (SA) which provides for employment opportunity programs.
- 39. Develop data measures to track the percentage of people living with disability employed and retained in State authorities.

Quotes from the consultation

"Trust that we can do it"

"I want people living with disability to be given opportunities just like any other person in terms of education, employment, physical access, etc."

Being inclusive — Access for children on the autism spectrum, SA Museum

Museums can be loud and overwhelming places for children on the autism spectrum. As part of the South Australian Museum's Building a Culture of Access Program, the museum has implemented autism-friendly family mornings. During these mornings, children on the autism spectrum can visit the museum with their families outside of regular opening hours. By making small adjustments within the museum, such as altering sound and light levels and setting up quiet spaces, a sensory-friendly experience is created, improving access for people with disability in the community.

Ensuring Inclusive SA makes a difference

We want Inclusive SA to generate meaningful change and we also recognise there is still a lot of work ahead.

Achieving our vision will take time, extensive collaboration and ongoing reflection. This is why consultation with the community will continue, giving us the opportunity to adapt to the evolving needs of people living with disability.

Over the next year, each State authority will be developing their own Disability Access and Inclusion Plans (DAIPs) and be responsible for reporting annually. To ensure synergy across local councils and State Government agencies each DAIP will align to the priority areas set out in Inclusive SA.

To map our progress, we will use an initial set of interim measures (Appendix 1), while we develop an outcomes framework that will align with the new national disability strategy for beyond 2020. We will also report on our progress each year.

APPENDIX 1: INTERIM MEASURES

Our vision is an accessible and inclusive South Australia based on fairness and respect.

To map our progress, we will use the interim measures below as we work towards developing an outcomes framework that aligns with the new national disability strategy for beyond 2020. The interim measures include indicators that are contained within existing data sources. We will continue to adapt current sources and develop new indicators in consultation with our stakeholders.

Inclusive communities for all — interim measures

	Priority	Outcome	Trend Indicators ¹
1.	Involvement in the community	People living with disability actively participate in welcoming and inclusive communities	Proportion of people with disability participating in community support/social groups ²
			Proportion of people with disability participating in common cultural and recreational activities groups
2.	Improving community understanding and awareness	The South Australian community is aware of and understands the barriers to access and inclusion faced by people living with disability	For future development as part of outcomes framework
3.	Promoting the rights of people living with disability	People living with disability have their rights promoted, upheld and protected	For future development as part of outcomes framework

¹ The trend indicators are taken from the Australian Bureau of Statistics General Social Survey or Survey of Disability, Ageing and Carers. Further indicators will be established as part of the development of the outcomes framework for the new national disability strategy for beyond 2020.

² Community support or social groups refer to active involvement in a service club, welfare organisation, education and training, parenting/children/youth, sport or physical recreation group, arts or heritage group, religious or spiritual group, craft/recreation/special interest group or social club.

	Priority	Outcome	Trend Indicators
4.	Participation in decision- making	The perspectives of people living with disability are actively sought and they are supported to participate meaningfully in government and community decision-making	Percentage of people living with disability actively involved in governance/civic groups ³
5.	Leadership and raising profile	People living with disability hold positions of leadership and responsibility across all sectors	For future development as part of outcomes framework
6.	Engagement and consultation	Consultation and engagement practices across State Government support people living with disability to influence decisions that affect their lives	For future development as part of outcomes framework

Leadership and collaboration — interim measures

³ Civic participation refers to involvement in a union, professional association, political party, environmental or animal welfare group, human and civil rights group, or body corporate or tenants association.

Accessible communities — interim measures

	Priority	Outcome	Trend Indicators
7.	Universal Design across South Australia	Built environments and public spaces are accessible to people living with disability	For future development as part of outcomes framework
8.	Accessible and available information	People living with disability can access available information that is inclusive and accessible	For future development as part of outcomes framework
9.	Access to services	People living with disability have access to the services and supports they need	Access to general practitioners, dental and other primary healthcare professionals for people with disability

Learning and employment — interim measures

	Priority	Outcome	Trend Indicators
10.	Better supports within educational and training settings	People living with disability have access to inclusive education and training opportunities	Educational achievement of people with disability
11.	Skill development through volunteering and support in navigating the pathway between learning and earning	People living with disability have opportunities to develop their skills through volunteering, learning and employment	Proportion of people aged 15–64 with disability with non-school qualification Proportion of people with disability with post-school qualifications
12.	Improved access to employment opportunities and better support within workplaces	People living with disability have opportunities to develop and succeed in flexible and sustainable employment	Proportion of people with disability participating in the labour-force Proportion of people with disability in both private and public sector employment

Best practice

A method or technique that has been generally accepted as superior to any alternatives because it produces results that are better than those achieved by other means or because it has become a standard way of doing things.

APPENDIX 2: WORDS AND ACRONYMS

Built environment

Artificial structures, features and facilities viewed collectively as an environment in which people live and work.

Co-design

A range of activities and processes used in the design of services and products that involve people who use or are affected by that service or product.

Commonwealth

The government of the Commonwealth of Australia – commonly referred to as the Australian Government or the Federal Government. *DAIP*

Disability Access and Inclusion Plan prepared by State authorities for their own agency, department or council area.

Data indicators

A specific, observable and measurable set of information that can be used to show changes or progress being made toward achieving a specific outcome.

DHS

The South Australian Department of Human Services.

Disability Engagement Group

A DHS-led register which can be used by other government agencies or councils to obtain advice from people with disability and the sector about disability issues.

Local councils

A system of government in South Australia under which elected local government bodies (councils) are constituted under the *Local Government Act 1999* (SA).

NDIA

National Disability Insurance Agency.

NDIS

National Disability Insurance Scheme.

NDS

National Disability Strategy 2010–2020 — the strategy is a shared commitment by all governments to work together to improve the lives of Australians with disability by guiding governments and other organisations to build the wellbeing of people with disability and their carers. *National Disability Strategy for 2020 and beyond*

The National Disability Strategy that will replace the existing National Disability Strategy 2010–2020.

State authority

As defined in the *Disability Inclusion Act 2018* (SA) to include a government department, an agency or instrumentality of the Crown, a local council constituted under the *Local Government Act 1999* (SA) or any other person or body declared by regulations to be included.

Supported decision-making

A model for supporting people with disabilities to make significant decisions and exercise their legal capacity.

Toolkit

A suite of information documents which may include guidelines, templates and procedures, to assist in the completion of a task. *UNCRPD*

JNCRPD

United Nations Convention on the Rights of Persons with Disabilities — the convention is a human rights treaty that aims to change attitudes and approaches to people with disability. It reaffirms that all people with disability must enjoy human rights and fundamental freedoms.

Universal Design

Universal Design involves creating facilities, built environments, products and services that can be used by people of all abilities, to the greatest extent possible, without adaptations.

Contact us

The information in this publication can be provided in an alternative format or another language on request.

Email DHSdisabilityinclusion@sa.gov.au
Phone (08) 8415 4383
Website www.inclusive.sa.gov.au

EDUCATION ACT 1972

Notice Fixing Charges for Full Fee Paying Overseas Students

PURSUANT to Section 106B of the Education Act 1972, I fix the following charges payable by a full fee paying overseas student (defined in Section 72I of the Education Act 1972) of a Government school commencing school year 2021:

1. Adı	ministration charge for application processing and school enrolment:	\$
(a)	for a student holding a temporary visa under the Migration Act 1958, of the Commonwealth valid for a total period of 12 months or less and who is enrolled for the whole or part of school year	1 180
(b)	in any other case:	
	(i) for the first school year of enrolment	660
	(ii) for each subsequent school year of enrolment	330
2. Tui	tion charge for student enrolled for whole school year:	
(a)	if the student is a dependant of a person who holds a temporary visa under the Migration Act 1958, of the Commonwealth and who is participating in tertiary education:	
	(i) for tuition in primary courses	6 400
	(ii) for tuition in secondary courses or in an intensive English course at secondary level	7 600
(b)	in any other case:	
	(i) for tuition in primary courses or in an intensive English course at primary level	11 400
	(ii) for tuition in secondary courses or in an intensive English course at secondary level:	
	(A) for years 8 to 10	13 600
	(B) for years 11 to 12	15 000

3. Tuition charge for student enrolled for part of school year—if a student is enrolled at a Government school for part of a school year, the tuition charge is:

- (a) a proportion of the tuition charge that would be payable if the student were enrolled for the full school year, being the proportion that the number of school terms for the whole or part of which the student is enrolled bears to 4;
- (b) If the student is enrolled in primary/secondary courses for a period of less than 9 weeks and the student is not a dependant of a person who holds a temporary visa under the Migration Act 1958, of the Commonwealth and who is participating in tertiary education, the following tuition fees will apply:

Weeks	Primary	Junior Secondary (Years 8-10)	Senior Secondary (Years 11-12)
1 to 5	\$1,675.00	\$1,950.00	\$2,125.00
6	\$2,010.00	\$2,340.00	\$2,550.00
7	\$2,345.00	\$2,730.00	\$2,975.00
8	\$2,680.00	\$3,120.00	\$3,400.00

Dated: 31 October 2019

R. PERSSE Chief Executive of Department for Education

EDUCATION ACT 1972

Notice Fixing Charges for Full Fee Paying Overseas Students

PURSUANT to Section 106B of the Education Act 1972, I fix the following charges payable by a full fee paying overseas student (defined in Section 72I of the Education Act 1972) of a Government school commencing school year 2022:

sined in Section 721 of the Education Flet 1772) of a Government school commencing school year 2022.	
1. Administration charge for application processing and school enrolment:	\$
(a) for a student holding a temporary visa under the Migration Act 1958, of the Commonwealth valid for a total period of 1 12 months or less and who is enrolled for the whole or part of school year	180
(b) in any other case:	
(i) for the first school year of enrolment	660
(ii) for each subsequent school year of enrolment	340
2. Tuition charge for student enrolled for whole school year:	
(a) if the student is a dependant of a person who holds a temporary visa under the Migration Act 1958, of the Commonwealth and who is participating in tertiary education:	
(i) for tuition in primary courses 64	400
(ii) for tuition in secondary courses or in an intensive English course at secondary level (Years 7 to 12) 7 e	600
(b) in any other case:	
(i) for tuition in primary courses or in an intensive English course at primary level 114	400
(ii) for tuition in secondary courses or in an intensive English course at secondary level:	
(A) for years 7 to 10 13 (600
(B) for years 11 to 12 15 (000

- 3. Tuition charge for student enrolled for part of school year—if a student is enrolled at a Government school for part of a school year, the tuition charge is:
 - (a) a proportion of the tuition charge that would be payable if the student were enrolled for the full school year, being the proportion that the number of school terms for the whole or part of which the student is enrolled bears to 4;
 - (b) If the student is enrolled in primary/secondary courses for a period of less than 9 weeks and the student is not a dependant of a person who holds a temporary visa under the Migration Act 1958, of the Commonwealth and who is participating in tertiary education, the following tuition fees will apply:

Weeks	Primary	Junior Secondary (Years 7-10)	Senior Secondary (Years 11-12)
1 to 5	\$1,675.00	\$1,950.00	\$2,125.00
6	\$2,010.00	\$2,340.00	\$2,550.00
7	\$2,345.00	\$2,730.00	\$2,975.00
8	\$2,680.00	\$3,120.00	\$3,400.00

Dated: 31 October 2019

R. PERSSE Chief Executive of Department for Education

FISHERIES MANAGEMENT ACT 2007

SECTION 115

Ministerial Exemption ME9903068

TAKE notice that pursuant to section 115 of the *Fisheries Management Act 2007* (the Act), a licence holder or a registered master of a Northern Zone Rock Lobster Fishery licence (the 'exemption holder') is exempt from Section 70 of the *Fisheries Management Act 2007*, Regulation 5 and clause 18(1)(a) of Schedule 6 of the *Fisheries Management (General) Regulations 2017*, but only insofar as the exemption holders are permitted to operate rock lobster pots set in waters specified in Schedule 1, less than 100 metres depth without a pot spike, being a metal rod fastened to the base of the pot, subject to conditions specified in Schedule 2, from 1 November 2019 until 30 October 2020, unless varied or revoked earlier.

SCHEDULE 1

Waters of the Northern Zone excluding aquatic reserves and Sanctuary Zones or Restricted Area Zones of any Marine Park.

SCHEDULE 2

- 1. The rock lobster pots used pursuant to this exemption must have a cove mouth opening (inner or outer) that consists of either:
 - a. A rigid metal frame rectangular or square in shape with two opposite sides opening to not more than 135 mm; or
 - b. A rigid metal frame circular in shape opening to not more than 150 mm in diameter.
- 2. Prior to using any rock lobster pot fitted as described in condition 1 in the 2019/20 fishing season the exemption holder must provide to the PIRSA Fisheries and Aquaculture in writing at GPO Box 1625, Adelaide 5001, or email <u>Annabel.jones@sa.gov.au</u> including the following information:
 - a. A description of the metal frame attached to the cove mouth of all pots to be used; and
 - b. The total number of pots fitted with the rectangular or circular metal frame on the cove mouth that are to be used by that licence holder.
- 3. The exemption holder must complete a South Australian Managed Fisheries Wildlife Interaction Form following any interaction between the exempted rock lobster pots and threatened, endangered or protected species (TEPS).

- 4. Completed South Australian Managed Fisheries Wildlife Interaction Forms must be submitted to SARDI within 28 days of any interaction.
- 5. Whilst engaged in the exempted activity, the exemption holder must have in their possession a copy of this notice, and produce that notice to a PIRSA Fisheries Officer upon request.
- 6. The exemption holder must not contravene or fail to comply with the *Fisheries Management Act 2007*, or any other regulations made under that Act, except where specifically exempted by this notice.

This notice does not purport to override the provisions or operation of any other Act including, but not limited to, the *Marine Parks Act 2007*. The exemption holder must comply with any relevant regulations, permits, requirements and directions from the Department for Environment and Water when undertaking activities within a marine park.

Dated: 17 October 2019

PETER DIETMAN A/Executive Director Fisheries and Aquaculture Delegate of the Minister for Primary Industries and Regional Development

FISHERIES MANAGEMENT ACT 2007

SECTION 115

Exemption Number ME9903076

TAKE NOTICE that pursuant to Section 115 of the *Fisheries Management Act 2007*, Aaron Izzard of City of Mt Gambier, 10 Watson Terrace, MOUNT GAMBIER SA 5290, (the 'exemption holder') or his nominated agents are exempt from the provision of Sections 70, 71 of the *Fisheries Management Act 2007* and Regulation 5 and clauses 63, 74 and 95 of Schedule 6 of the *Fisheries Management (General) Regulations 2017* but only insofar as he and his agents may use the gear specified in Schedule 1 (the 'exempted activity') from the waters specified in Schedule 2, subject to the conditions specified in Schedule 3, until 31 December 2019, unless varied or revoked earlier.

SCHEDULE 1

3 x Fyke Net (Single - 3 or 6m x 4mm mesh x 3m funnel, 0.6m high and double - 5m wing, 4mm mesh, 3m funnel, 0.6m high).

6 x bait nets (Rectangular and collapsible, 400mm in length, 250x250mm ends, 1mm mesh, 40 or 60mm inlets at both ends).

SCHEDULE 2

Artificial ponds at Railway Lands, Mount Gambier Railway Station, Wehl Street South, Mount Gambier.

SCHEDULE 3

- 1. The Southern Pygmy Perch collected pursuant to this Ministerial exemption may only be retained consistent with the requirements of Ministerial Permits MP0123 and MP0124.
- 2. All non-native fish species taken must be destroyed and disposed of appropriately.
- 3. The specimens taken by the exemption holder and agent must not be sold.
- 4. Nominated agents pursuant to this Ministerial exemption are
 - Ms Clair Harding, Department for Environment and Water, 11 Helen St, Mt Gambier SA;
 - Staff and Students of Grant High School under direct supervision of Ms Clair Harding;
 - Jawahar Patil, University of Tasmania. 15-21 Numbeena Cr, Taroona Tas; and
 - Staff and Students of University of Tasmania under direct supervision of Jawahar Patil.
- 5. While engaging in the exempted activity, the exemption holder and agents must be in possession of a copy of this exemption. It must be produced to a Fisheries Officer if requested.
- 6. Before conducting the exempted activity, the exemption holder or agent must contact PIRSA Fishwatch on 1800 065 522 and answer a series of questions about the exempted activity. They will need to have a copy of the exemption at the time of making the call, and be able to provide information about the area and time of the exempted activity, the vehicles and/or boats involved, the number of agents undertaking the exempted activity and other related questions.
- 7. The exemption holder must not contravene or fail to comply with the *Fisheries Management Act 2007* or any regulations made under that Act, except where specifically exempted by this notice.

Dated: 28 October 2019

SEAN SLOAN Executive Director Fisheries and Aquaculture Delegate of the Minister for Primary Industries and Regional Development

FISHERIES MANAGEMENT (PRAWN FISHERIES) REGULATIONS 2017

Fishing Activities in the Spencer Gulf Prawn Fishery

TAKE NOTE that pursuant to regulation 10 of the *Fisheries Management (Prawn Fisheries) Regulations 2017*, the notice dated 26 March 2019 on page 986 of the *South Australian Government Gazette* on 04 April 2019 prohibiting fishing activities in the Spencer Gulf Prawn Fishery, is hereby varied such that it will not be unlawful for a person fishing pursuant to a Spencer Gulf Prawn Fishery licence to use prawn trawl nets in the areas specified in Schedule 1, during the period specified in Schedule 2, and under the conditions specified in Schedule 3 SCHEDULE 1

The waters of the Spencer Gulf Prawn Fishery:

a) Except the Northern Closure area, which is defined as the area north of the following index points:

1.	33	0	31.50	S	137	0	16.00	Е
2.	33	0	31.50	S	137	0	34.00	Е
3.	33	0	40.00	S	137	0	32.50	Е
4.	33	0	47.70	S	137	0	41.80	Е

b)	Excep	t the Wa	allar	oo Closu	re area, v	which is	s def	ined as t	he waters	contained	d within	the follo	wing inc	lex points	s:
	1.	33	0	47.50	S	137	0	26.50	Е						
	2.	33	0	50.50	S S S	137	0	31.70	E						
	3.	33	0 0	52.50		137	0	30.00	E						
	4.	33		49.50	S	137	0	24.70	Е						
c)									he waters	contained	l within	the follo	wing inc	lex points	:
	1.	33	0	41.00	S S	137	0	06.00	E						
	2.	33	0 0	52.00	S	137	0 0	15.00	E						
	3. 4.	33 33	0	50.00 57.00	S S	137 137	0	22.10 21.70	E E						
	4. 5.	33	0	57.00	S	137	0	16.00	E						
	<i>6</i> .	34	0	14.00	S S	136	0	57.00	Ē						
	7.	34	0	23.00	S	136	0	57.00	E						
	8.	34	0	36.00	S	136	0	44.00	Е						
	9.	34	0	36.00	S	136	0	34.00	E						
	10.	34	0 0	19.00	S	136	0	38.50	E						
	11. 12.	34 34	0	17.00	S S	136	0 0	42.00	E						
	12. 13.	54 34	0	05.00 03.00	S S	136 136	0	48.00 51.50	E E						
	13.	33	0	52.00	S	136	o	40.00	Ē						
d)	Excep	t the Wa	arda				s def		he waters	contained	l within	the follo	wing inc	lex points	3:
	1.	34	0	10.00		137	0	28.00	Е				0	•	
	2.	34	0	21.00	S S	137	0	12.00	Ē						
	3.	34	0	45.00	S S	137	0	15.00	E						
	4.	34	0	48.53	S	137	0	09.45	E						
	5.	34	0 0	48.53	S	137	0 0	06.00	E						
	6. 7.	34 34	0	50.75 54.00	S S	137 137	0	$06.00 \\ 01.00$	E E						
e)			° orny							hin and be	ounded	by the fo	llowing	closure ir	ndex points:
	1. 2.	34 34	0	27.00 27.00	S S	136 137	0 0	53.00 02.00	E E						
	2. 3.	34 34	0	35.00	S	137	0	56.00	E						
	3. 4.	34	0	48.60	S	136	0	52.00	Ē						
	5.	34	0	54.00	ŝ	136	0	52.00	Е						
	6.	34	0	54.00	S	136	0	48.50	E						
	7.	34	0	49.50	S	136	0	48.50	E						
	8.	34	0 0	49.50	S	136	0	40.50	Е						
	9.	34		39.50	S	136	0	40.50	Е						
f)	-									ers contai	ined wit	hin the fo	ollowing	closure i	ndex points:
	1.	33	0	54.90	S	137	0	17.60	E						
	2.	33	0 0	54.40	S	137	0 0	19.40	E						
	3. 4.	33 33	0	54.70 55.20	S S	137 137	0	19.60 17.80	E E						
	4.					157		17.00	ы						
	Then back to point 1 SCHEDULE 2														

Commencing at sunset on 29 October 2019 and ending at sunrise on 5 November 2019.

SCHEDULE 3

- 1. The coordinates in Schedule 1 are defined as degrees decimal minutes and are based on the World Geodetic System 1984 (WGS 84).
- 2. No fishing activity may be undertaken between the prescribed times of sunrise and sunset for Adelaide (as published in the South Australian Government Gazette pursuant to the requirements of the *Proof of Sunrise and Sunset Act 1923*) during the period specified in Schedule 2.
- 3. Based on the best information available from the fleet, fishing must cease in an area in the Mid/North Gulf if the average prawn bucket count exceeds 260 prawns per 7kg; or in an area in the Southern Gulf if the average prawn bucket count exceeds 260 prawns/7kg.
- 4. No fishing activity may occur without the authorisation of Coordinator at Sea, Paul Watson, or other nominated Coordinator at Sea appointed by the Spencer Gulf and West Coast Prawn Fishermen's Association.
- 5. The authorisation of the Coordinator at Sea must be in writing, signed and record the day, date and permitted fishing area within the waters of Schedule 1 in the form of a notice sent to the fishing fleet or vary an earlier authorisation issued by the Coordinator at Sea.
- 6. The Coordinator at Sea must cause a copy of any authorisation for fishing activity or variation of same, made under this notice to be emailed to the Prawn Fisheries Manager immediately after it is made.

7. The Spencer Gulf and West Coast Prawn Fishermen's Association must keep records of all authorisations issued pursuant to this notice. Dated: 29 October 2019

PAUL WATSON Coordinator at Sea Spencer Gulf Prawn Fishery Delegate of the Minister for Primary Industries and Regional Development

FISHERIES MANAGEMENT (PRAWN FISHERIES) REGULATIONS 2017

Surveying in the Spencer Gulf Prawn Fishery

TAKE notice that pursuant to regulation 10 of the *Fisheries Management (Prawn Fisheries) Regulations 2017* the notice, on page 986 of the South Australian Government Gazette of 04 April 2019, prohibiting fishing activities in the Spencer Gulf Prawn Fishery is HEREBY varied such that it will not apply to the holders of a Spencer Gulf Prawn Fishery licence issued pursuant to the *Fisheries Management (Prawn Fisheries) Regulations 2017* listed in Schedule 1 or their registered master insofar as they may use prawn trawl nets in accordance with the conditions of their fishery licence for the purpose of undertaking a prawn survey during the period specified in Schedule 2, subject to the conditions contained in Schedule 3 unless this notice is varied or revoked.

SCHEDULE 1

Licence Number	Licence Holder	Boat Name
P04	Melanie B Nominees Pty Ltd	Melanie B
P06	Davies Nora	Lunar Sea
P08	Blaslov – Nelligan, Nansi	Grozdana B
P12	Fromager Pty Ltd	Brianna-Rene-Adele
P13	A Lukin Nominees Pty Ltd	Kylie
P14	Haldene Ross	Bartalumba K
P15	Palmer Investment Holding Pty Ltd	Millennium III
P16	Jillandra Nominees Pty Ltd	Night Stalker
P18	S & M Letinic Nominees Pty Ltd	Marija-L
P19	Lukin Fisheries Pty Ltd	Lukina
P21	Spencer Gulf Nominees Pty Ltd	Kylett
P24	Thornhill Pty Ltd	Sandy S
P26	Michelle Fisheries Pty Ltd	Michelle
P28	Lukin and Van Doorn Pty Ltd	Skandia
P29	Capital Seas Pty Ltd	Leila Jo
P30	PQ Nominees Pty Ltd	Roslyn Ann
P31	BJ Bowyer	Evelyn L
P33	Marnikol Fisheries Pty Ltd	Beauie J
P34	Bralic Fisheries Pty Ltd	Cvita B
P38	Tacoma Pty Ltd	Atlas HB

SCHEDULE 2

Commencing at sunset on 26 October 2019 and ending at sunrise on 30 June 2020.

SCHEDULE 3

- 1. For the purposes of this notice the trawl survey areas cannot include any waters of a habitat protection zone or a sanctuary zone of a marine park established under the *Marine Parks Act 2007*.
- 2. The licence holders listed in Schedule 1 or their registered master must comply with all regulations and conditions that apply to fishing activities undertaken pursuant to their licence, in addition to the conditions imposed by this notice.
- 3. The vessels participating in a survey, either a stock assessment or spot survey, must be listed in the table attached as Table 1. Table 1 is to be completed by either the Executive Officer or the Coordinator at Sea from the Spencer Gulf and West Coast Professional Fishermen's Association and emailed to <u>pirsa.fishwatch@sa.gov.au</u> and the Prawn Fishery Manager at <u>steve.shanks@sa.gov.au</u> at least one hour prior to departure of the first vessel from port to engage in the activity permitted under this notice.
- 4. All fish, other than King Prawns, Southern Calamari and Balmain Bugs taken during the activity permitted under this notice, are to be returned to the water immediately after capture.
- 5. While engaged in fishing activities or unloading the survey catch, the licence holders listed in Schedule 1 or their register master must have a copy of this notice on board the boat or near his person. This notice must be produced to a Fisheries Officer if requested.
- 6. No fishing activity may be undertaken between the prescribed times of sunrise and sunset for Adelaide (as published in the South Australian Government Gazette) during the period specified in Schedule 2.
- 7. The licence holders listed in Schedule 1 or their register master must not contravene or fail to comply with the *Fisheries Management Act 2007*, or any other regulations made under that Act except where specifically exempted by this notice.

This notice does not purport to override the provisions or operation of any other Act. The notice holder and his agents must comply with any relevant regulations, permits, requirements and directions from the Department of Environment, Water and Natural Resources when undertaking activities within a marine park.

Dated: 23 October 2019

SIMON CLARK Executive Officer

	-		Delegate of the Minister for Primary Industries and Regional Development								
	Required Fields	T Vessel 1	ABLE 1: SU Vessel 2	RVEY REPO Vessel 3	RT FOR THE Vessel 4	E SPENCER (Vessel 5	GULF PRAW	N FISHERY Vessel 7	Vessel 8	Vessel 9	Vessel 10
1. 2. 3. 4.	Licence prefix Licence no. Port commencing from Earliest date leaving port										

31 October 2019

	Required Fields	Vessel 1	Vessel 2	Vessel 3	Vessel 4	Vessel 5	Vessel 6	Vessel 7	Vessel 8	Vessel 9	Vessel 10
5.	Earliest time leaving port										
6.	Port of return										
7.	Activity undertaken										
8.	Name of person conducting activity										
9.	Dates of trawling commencement										
10.	Times of trawling										
11.	Where will activity take place										

HOUSING IMPROVEMENT ACT 2016

Rent Control

The Minister for Human Services Delegate in the exercise of the powers conferred by the *Housing Improvement Act 2016*, does hereby fix the maximum rental per week which shall be payable subject to Section 55 of the *Residential Tenancies Act 1995*, in respect of each house described in the following table. The amount shown in the said table shall come into force on the date of this publication in the Gazette.

Address of Premises	Allotment Section		Maximum Rental per week payable
12 Gordon Street, Risdon Park SA 5540	Allotment 19 Deposited Plan 2191 Hundred of Pirie	CT5726/457	\$0.00
Dated: 31 October 2019			CRAIG THOMPSON

Delegate of Minister for Human Services

HOUSING IMPROVEMENT ACT 2016

Rent Control Revocations

Whereas the Minister for Human Services Delegate is satisfied that each of the houses described hereunder has ceased to be unsafe or unsuitable for human habitation for the purposes of the *Housing Improvement Act 2016*, notice is hereby given that, in exercise of the powers conferred by the said Act, the Minister for Human Services Delegate does hereby revoke the said Rent Control in respect of each property.

Address of Premises	Allotment Section	<u>Certificate of Title</u> Volume/Folio
1 Third Street, Owen SA 5460	Allotment 1 Filed Plan 9239 Hundred of Dalkey	CT4152/348, CT5495/273
1 First ST, Ardrossan SA 5571	Allotment 859 Filed Plan 197420 Hundred of Cunningham	CT5374/230, CT5374/457, CT5374/458
241 Belair Road, Torrens Park SA 5062	Allotment 121 Filed Plan 19614 Hundred of Adelaide	CT5185/979
10 Seventh Street, Morgan SA 5320	Allotment 310 Filed Plan 177192 Hundred of Eba	CT5679/198
Lot 244 Armstrong Road, Waikerie SA 5330 (AKA13 Curtis Road)	Section 244 Deposited Plan 40322 Hundred of Holder	CT6048/345; CT5387/978
7 Seaview Street, Aldinga Beach SA 5173	Allotment 48 Deposited Plan 3244 Hundred of Willunga	CT5155/360

Dated: 31 October 2019

CRAIG THOMPSON Acting Housing Regulator and Registrar Housing Safety Authority, SAHA Delegate of Minister for Human Services

Acting Housing Regulator and Registrar Housing Safety Authority, SAHA

JUSTICES OF THE PEACE ACT 2005

PURSUANT TO SECTION 11(5)(A)

Removal from the Office of Justice of the Peace-Notice by the Attorney-General

I, Vickie Chapman, Attorney-General, pursuant to the power vested in me by section 11(5)(a) of the *Justices of the Peace Act 2005* (the 'Act'), do hereby remove Dorothea Lucy Parkinson, Justice of the Peace identification number 15082, from the office of Justice of the Peace for South Australia effective from the date of the publication of this notice in the *SA Government Gazette*.

Pursuant to section 11(6) of the Act, I declare that Dorothea Lucy Parkinson may not apply for reappointment as a justice for a period of five years from the date of the publication of this notice in the SA Government Gazette.

Dated: 23 October 2019

VICKIE CHAPMAN Deputy Premier Attorney-General

LAND ACQUISITION ACT 1969

SECTION 16

Form 5-Notice of Acquisition

1. Notice of acquisition

The Commissioner of Highways (the Authority), of 50 Flinders Street, Adelaide SA 5000, acquires the following interests in the following land:

Comprising an unencumbered estate in fee simple in that piece of land being the whole of Allotment 21 in Filed Plan No 1063 comprised in Certificate of Title Volume 5513 Folio 768.

This notice is given under section 16 of the Land Acquisition Act 1969.

2. Compensation

A person who has or had an interest in the land that is divested or diminished by the acquisition or the enjoyment of which is adversely affected by the acquisition who does not receive an offer of compensation from the Authority may apply to the Authority for compensation.

3. Inquiries

Inquiries should be directed to:

Petrula Pettas GPO Box 1533 Adelaide SA 5001 Telephone: (08) 8343 2619

Dated: 21 October 2019

The Common Seal of the COMMISSIONER OF HIGHWAYS was hereto affixed by authority of the Commissioner in the presence of:

MOHAMMED ELGAZZAR Manager, Property Portfolio & Strategy (Authorised Officer) Department of Planning, Transport and Infrastructure

DPTI 2019/04785/01

South Australia

Liquor Licensing (Dry Areas) Notice 2019

under section 131(1a) of the Liquor Licensing Act 1997

1—Short title

This notice may be cited as the Liquor Licensing (Dry Areas) Notice 2019.

2—Commencement

This notice comes into operation on 22 November 2019.

3—Interpretation

(1) In this notice—

principal notice means the *Liquor Licensing (Dry Areas) Notice 2015* published in the Gazette on 5.1.15, as in force from time to time.

(2) Clause 3 of the principal notice applies to this notice as if it were the principal notice.

4—Consumption etc of liquor prohibited in dry areas

- (1) Pursuant to section 131 of the Act, the consumption and possession of liquor in the area described in the Schedule is prohibited in accordance with the provisions of the Schedule.
- (2) The prohibition has effect during the periods specified in the Schedule.

- (3) The prohibition does not extend to private land in the area described in the Schedule.
- (4) Unless the contrary intention appears, the prohibition of the possession of liquor in the area does not extend to—
 - (a) a person who is genuinely passing through the area if—
 - (i) the liquor is in the original container in which it was purchased from licensed premises; and
 - (ii) the container has not been opened; or
 - (b) a person who has possession of the liquor in the course of carrying on a business or in the course of his or her employment by another person in the course of carrying on a business; or
 - (c) a person who is permanently or temporarily residing at premises within the area or on the boundary of the area and who enters the area solely for the purpose of passing through it to enter those premises or who enters the area from those premises for the purpose of leaving the area.

Schedule— Middleton Area 1

1—Extent of prohibition

The consumption of liquor is prohibited and the possession of liquor is prohibited.

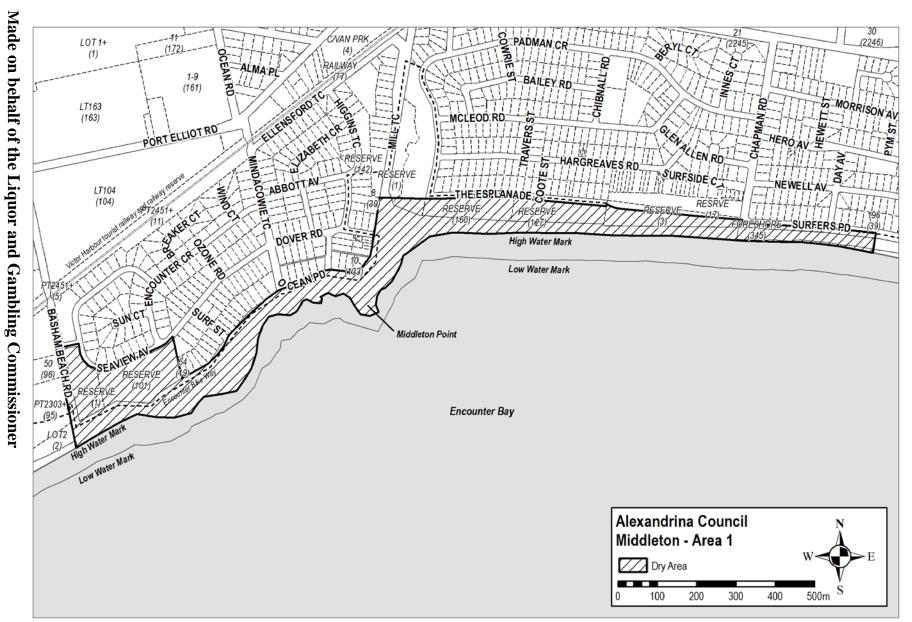
2—Period of prohibition

From 8 AM on Friday 22 November 2019 to 10 AM on Monday 25 November 2019.

3—Description of area

The area in and adjacent to Middleton bounded as follows: commencing at the point at which the prolongation in a straight line of the western boundary of Basham Beach Road intersects the high water mark of Encounter Bay, then north-westerly along that prolongation and boundary to the point at which it is intersected by the prolongation in a straight line of the southern boundary of Set Road, then north-easterly along that prolongation and boundary of Set Road to the western boundary of Seaview Avenue, then generally south-easterly and north-easterly along that boundary of Seaview Avenue to the point at which it meets the eastern boundary of Lot 101 DP 10654, then south-easterly along that boundary of Lot 101 to the south-western corner of Lot 19 DP 3145, then generally north-easterly along the southeastern boundary of Lot 19, the south-eastern boundaries of the adjoining Lots and the northern boundary of Ocean Parade to the south-eastern corner of Lot 133 FP 166507, then generally north-easterly and northerly along the easternmost boundaries of Lot 133 and the adjoining Lots (including the eastern boundary of Dover Road) to the north-eastern corner of Lot 39 DP 3262, then in a straight line by the shortest route to the north-western corner of Lot 160 DP 9417, then easterly along the southern boundary of the Esplanade to the western boundary of Lot 3 DP 13398, then northerly, easterly and southerly along the western, northern and eastern boundaries of that Lot to its south-eastern corner, then along the northern boundary of Section 345, Hundred of Goolwa, (the southern boundary of Surfer's Parade) to the point at which it is intersected by the prolongation in a straight line of the eastern boundary of Lot 39 DP 6156, then along that prolongation to the point at which it intersects the high water mark of Encounter Bay, then generally westerly and south-westerly along the high water mark to the point of commencement.

Dated: 23 October 2019



3599

31 October 2019

THE SOUTH AUSTRALIAN GOVERNMENT GAZETTE

31 October 2019

South Australia

Liquor Licensing (Dry Areas) Notice 2019

under section 131(1a) of the Liquor Licensing Act 1997

1—Short title

This notice may be cited as the Liquor Licensing (Dry Areas) Notice 2019.

2—Commencement

This notice comes into operation on 22 November 2019.

3—Interpretation

(1) In this notice—

principal notice means the *Liquor Licensing (Dry Areas) Notice 2015* published in the Gazette on 5.1.15, as in force from time to time.

(2) Clause 3 of the principal notice applies to this notice as if it were the principal notice.

4—Consumption etc of liquor prohibited in dry areas

- (1) Pursuant to section 131 of the Act, the consumption and possession of liquor in the area described in the Schedule is prohibited in accordance with the provisions of the Schedule.
- (2) The prohibition has effect during the periods specified in the Schedule.
- (3) The prohibition does not extend to private land in the area described in the Schedule.
- (4) Unless the contrary intention appears, the prohibition of the possession of liquor in the area does not extend to—
 - (a) a person who is genuinely passing through the area if—
 - (i) the liquor is in the original container in which it was purchased from licensed premises; and
 - (ii) the container has not been opened; or
 - (b) a person who has possession of the liquor in the course of carrying on a business or in the course of his or her employment by another person in the course of carrying on a business; or
 - (c) a person who is permanently or temporarily residing at premises within the area or on the boundary of the area and who enters the area solely for the purpose of passing through it to enter those premises or who enters the area from those premises for the purpose of leaving the area

Schedule— Port Elliott Area 3

1—Extent of prohibition

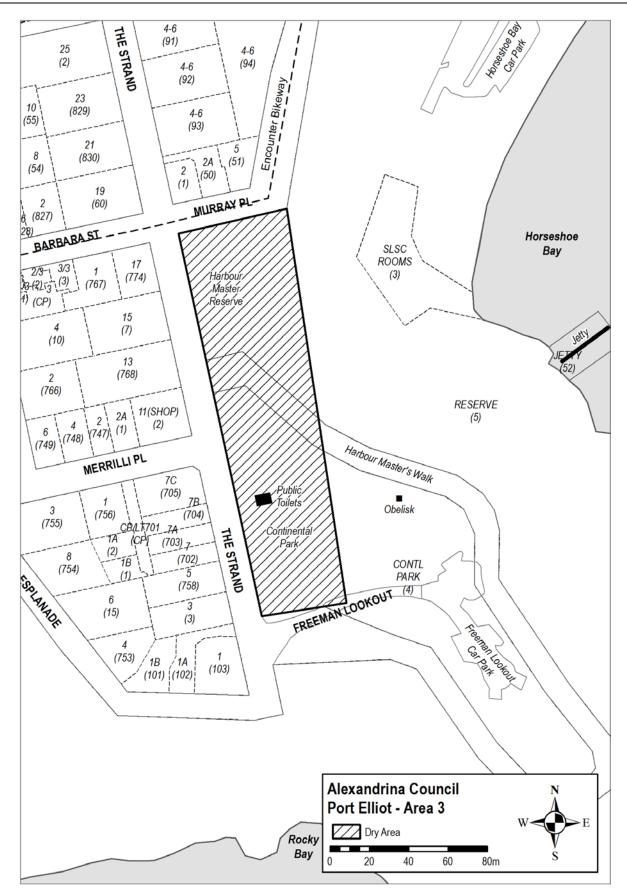
The consumption of liquor is prohibited and the possession of liquor is prohibited.

2—Period of prohibition

From 8 AM on Friday 22 November 2019 to 10 AM on Monday 25 November 2019.

3—Description of area

Commencing at the South Eastern corner of the intersection of The Strand and Murray Place and then traversing along the Eastern side of The Strand until the North Eastern side of the intersection of The Stand and Freeman Lookout. Then traverse along the Northern side of Freeman Lookout until the Eastern post of the gate into the Obelisk reserve then head West North West along the Western edge of the Soldiers' Memorial Gardens until Murray Place returning to the point of commencement.



Made on behalf of the Liquor and Gambling Commissioner

Dated: 23 October 2019

MAJOR EVENTS ACT 2013

SECTION 6B

2020 Adelaide International

PURSUANT to section 6B of the Major Events Act 2013, I, Hon David Wickham Ridgway MLC, Minister for Trade, Tourism and Investment declare the 2020 Adelaide International tennis event to be held from 12 to 18 January 2020 to be declared a major event. By virtue of the provisions of the Major Events Act 2013, I do hereby:

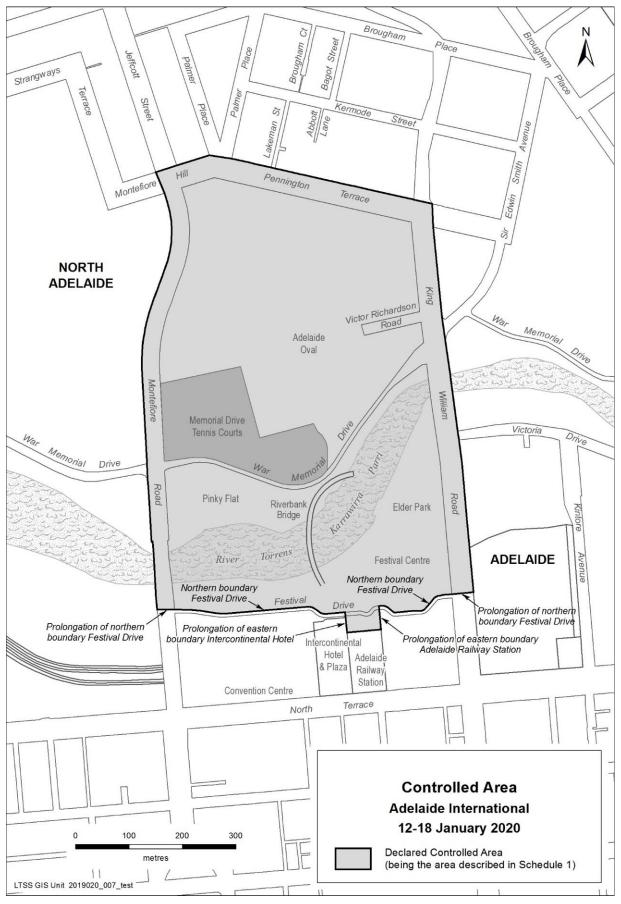
- 1. Specify the period for the event, being 12 to 18 January 2020
- 2. Declare the major event venue to be Memorial Drive
- 3. Designate Tennis Australia to be the event organisers for the event
- 4. Apply section 8 of the Major Events Act 2013 to the event
- 5. Apply section 10 of the Major Events Act 2013 to the event
- 6. Apply section 11 of the Major Events Act 2013 to the event
- 7. Apply section 12 of the Major Events Act 2013 to the event
- 8. Apply section 13 of the Major Events Act 2013 to the event
- Specify an area bounded by Festival Drive, King William Road, Pennington Terrace, Montefiore Hill and Montefiore Road as 9. a controlled area in relation to the event
- 10. Apply section 14 of the Major Events Act 2013 to the event by specifying the official title as the Adelaide International and the official logo as it appears below



Dated: 22 October 2019

HON DAVID WICKHAM RIDGWAY MLC Minister for Trade, Tourism and Investment

31 October 2019



Map of Controlled Area for the $2020\ Adelaide\ International$

MENTAL HEALTH ACT 2009

Authorised Mental Health Professionals

NOTICE is hereby given in accordance with Section 94(1) of the *Mental Health Act 2009*, that the Chief Psychiatrist has determined the following person as an Authorised Mental Health Professional commencing from date of Gazettal:

Bertha Madya

A person's determination as an Authorised Mental Health Professional expires three years after the commencement date. Dated: 31 October 2019

DR J BRAYLEY Chief Psychiatrist

MINING ACT 1971

DECLARATION OF A NEW MINE

Minerals Lease 6144

Pursuant to section 17A of the *Mining Act 1971*, I declare Minerals Lease (ML) 6144, located approximately 18kms south west of Swan Reach, to be a new mine for the purposes of section 17 – Royalty, of the *Mining Act 1971*. Dated: 31 October 2019

HON ROB LUCAS MLC Treasurer

MINING ACT 1971

NOTICE PURSUANT TO SECTION 28(5)

Exploration Licences

Notice is hereby given in accordance with Section 28(5) of the *Mining Act 1971* that the delegate of the Minister for Energy and Mining intends to grant Exploration Licences over the areas described below.

Applicant:	Marmota Limited
Location:	Muckanippie Outstation area - approximately 65km northwest of Tarcoola
Pastoral Leases:	Bulgunnia, Mulgathing
Term:	Two years
Area in km ² :	83
Reference number:	2019/00099
Applicant:	Karap Pty Ltd
Location:	Mount Victor Station area - approximately 50km west of Olary
Pastoral Leases:	Florina, Mount Victor
Term:	Two years
Area in km ² :	84
Reference number:	2019/00101
Applicant:	Longreach No 1 Pty Ltd
Location:	Bindarrah area - approximately 50km northeast of Olary
Pastoral Leases:	Bindarrah, Boolcoomatta
Term:	Two years
Area in km ² :	35
Reference number:	2019/00126

Plans and co-ordinates can be found on the Department for Energy and Mining website:

http://energymining.sa.gov.au/minerals/exploration/public_notices/exploration_licence_applications or by contacting Mineral Tenements on 08 8429 2572.

Community information on mineral exploration licence processes and requirements under the *Mining Act 1971* is available from: <u>http://energymining.sa.gov.au/minerals/exploration/public_notices/exploration_licence_applications</u> or hard copy on request to Mineral Tenements.

Dated: 31 October 2019

C BUTTFIELD A/Mining Registrar as delegate for the Minister for Energy and Mining Department for Energy and Mining

MINING ACT 1971

NOTICE PURSUANT TO SECTION 35A(1)

Extractive Minerals Lease

Notice is hereby given in accordance with Section 35A(1) of the *Mining Act 1971*, that an application for an Extractive Minerals Lease over the undermentioned mineral claim has been received:

Applicant:	S.C. Heinrich & Co Pty. Ltd.
Claim Number:	4483
Location:	Section 289, Hundred of Hall (Watchman area, approximately 8 km north of Balaklava)
Area:	42.06 hectares approximately
Purpose:	Construction Materials (Sand)
Reference:	2019/1327

To arrange an inspection of the proposal at the Department for Energy and Mining, please call the Department on 08 8463 3103.

An electronic copy of the proposal can be found on the Department for Energy and Mining website: <u>http://energymining.sa.gov.au/minerals/mining/public_notices_mining</u>. Written submissions in relation to this application are invited to be received at the Department for Energy and Mining, Mining Regulation, Attn: Business Support Officer, GPO Box 320 ADELAIDE SA 5001 or <u>dem.miningregrehab@sa.gov.au</u> by no later than 28 November 2019.

The delegate of the Minister for Energy and Mining is required to have regard to these submissions in determining whether to grant or refuse the application and, if granted, the terms and conditions on which it should be granted.

When you make a written submission, that submission becomes a public record. Your submission will be provided to the applicant and may be made available for public inspection.

Dated: 31 October 2019

C BUTTFIELD A/Mining Registrar as delegate for the Minister for Energy and Mining Department for Energy and Mining

NATIONAL PARKS AND WILDLIFE (NATIONAL PARKS) REGULATIONS 2016

Closure of Munga-Thirri – Simpson Desert Regional Reserve and Munga-Thirri –Simpson Desert Conservation Park

PURSUANT to Regulations 7 (3) (a) and 7 (3) (d) of the National Parks and Wildlife (National Parks) Regulations 2016, I, Stuart Anthony Maxwell Paul, Director Regional Programs, delegate of the Director of National Parks and Wildlife, close to the public the whole of the Munga-Thirri - Simpson Desert Regional Reserve and the whole of Munga-Thirri - Simpson Desert Conservation Park from: 6 p.m. on Saturday, 30 November 2019 until 6 p.m. on Sunday, 15 March 2020.

The purpose of the closure is in the interest of public safety as a result of anticipated high daytime temperatures likely to be experienced in the reserves during the closure period.

Dated: 23 October 2019

S. A. M. PAUL Director Regional Programs Department for Water and Environment

NATIONAL PARKS AND WILDLIFE (NATIONAL PARKS) REGULATIONS 2016

National Parks and Wildlife Reserves—Fire Restrictions

PURSUANT to Regulation 15 of the National Parks and Wildlife (National Parks) Regulations 2016, I, Michael Joseph Williams, Director of National Parks and Wildlife and authorised delegate of the Witjira National Park Co-management Board and Lake Gairdner National Park Co-management Board, in my capacity as Executive Director, National Parks and Wildlife Service, impose fire restrictions for National Parks and Wildlife Reserves located in the South Australian Country Fire Service Fire Ban Districts as listed in Schedule 1 below.

The purpose of these fire restrictions is to ensure the safety of visitors using the Reserves, and in the interests of protecting the Reserves and neighbouring properties.

Dated: 24 October 2019

M I WILLIAMS Director of National Parks and Wildlife Executive Director, National Parks and Wildlife Service

SCHEDULE 1

1. ADELAIDE METROPOLITAN

All Reserves: All wood fires, solid fuel fires, gas fires and liquid fuel fires are prohibited throughout the year.

Exception: Cobbler Creek Recreation Park: All wood fires, or solid fuel fires are prohibited throughout the year. Gas fires or liquid fuel fires are permitted in designated areas only, other than on days of total fire ban.

For further information, please refer to the DEW website <u>www.environment.sa.gov.au</u> or contact the Adelaide and Mount Lofty Ranges Natural Resources Centre (08) 8273 9100 or CFS Fire Bans Hotline 1300 362 361

2. MOUNT LOFTY RANGES

Belair National Park: All wood fires, or solid fuel fires are prohibited throughout the year. Gas fires or liquid fuel fires are permitted in designated areas only, other than on days of total fire ban.

Exception: Designated fixed gas barbeques may be used on days of total fire ban other than when the Director has formally closed the Reserve in accordance with Regulation 7(3)(b) of the National Parks and Wildlife (National Parks) Regulations 2016.

Anstey Hill Recreation Park, Black Hill Conservation Park, Brownhill Creek Recreation Park, Cleland Conservation Park, Gum Tree Gully Conservation Park, Hesperilla Conservation Park, Kaiserstuhl Conservation Park, , Morialta Conservation Park, Mount George Conservation Park, Newland Head Conservation Park, O'Halloran Hill Recreation Park, Sandy Creek Conservation Park, Shepherds Hill Recreation Park, Sturt Gorge Recreation Park: All wood fires or solid fuel fires are prohibited throughout the year. Gas fires or liquid fuel fires are permitted in designated areas only, other than on days of total fire ban.

Aldinga Scrub Conservation Park, Blackwood Forest Recreation Park, Charleston Conservation Park, Cox Scrub Conservation Park, Eric Bonython Conservation Park, Eurilla Conservation Park, Ferries - McDonald Conservation Park, Finniss Conservation Park, Giles Conservation Park, Greenhill Recreation Park, Hale Conservation Park, Horsnell Gully Conservation Park, Kenneth Stirling Conservation Park, Kyeema Conservation Park, Mark Oliphant Conservation Park, Moana Sands Conservation Park, Montacute Conservation Park, Mount Billy Conservation Park, Mount Magnificent Conservation Park, Mylor Conservation Park, Myponga Conservation Park, Nixon - Skinner Conservation Park, Onkaparinga River Recreation Park, Scott Conservation Park, Scott Creek Conservation Park, Spring Mount Conservation Park, Stipiturus Conservation Park, Talisker Conservation Park, The Knoll Conservation Park, Tolderol Game Reserve, Totness Recreation Park, Warren Conservation Park, Waitpinga Conservation Park, Wiljani Conservation Park and Yulte Conservation Park: All wood fires, solid fuel fires, liquid fuel and gas fires are prohibited throughout the year.

Deep Creek Conservation Park and Onkaparinga River National Park: All wood fires or solid fuel fires are prohibited from 1 November 2019 to 30 April 2020. Gas fires or liquid fuel fires are permitted other than on days of total fire ban.

Para Wirra Conservation Park: All wood fires or solid fuel fires are prohibited from 1 November 2019 to 30 April 2020. Gas fires or liquid fuel fires are permitted in designated areas other than on days of total fire ban.

All other Reserves: All wood fires or solid fuel fires are prohibited from 1 December 2019 to 30 April 2020. Gas fires or liquid fuel fires are permitted in designated areas other than on days of total fire ban.

For further information, please refer to the DEW website <u>www.environment.sa.gov.au</u> or contact the Adelaide and Mount Lofty Ranges Natural Resources Centre (08) 8273 9100, SA Murray – Darling Basin Natural Resources Centre (08) 8532 9100 or CFS Fire Bans Hotline 1300 362 361.

3. KANGAROO ISLAND

Lashmar Conservation Park: All wood fires or solid fuel fires are prohibited throughout the year. Gas fires or liquid fuel fires are permitted other than on days of total fire ban.

Exception: Antechamber Bay Campground - All wood fires or solid fuel fires are prohibited from 1 December 2019 to 30 April 2020, fires are permitted outside of these dates in designated areas only. Gas fires or liquid fuel fires are permitted other than on days of total fire ban.

Cape Gantheaume Conservation Park: All wood fires or solid fuel fires are prohibited throughout the year. Gas fires or liquid fuel fires are permitted other than on days of total fire ban.

Exception: Sewer Beach carpark - All wood fires or solid fuel fires are prohibited from 1 December 2019 to 30 April 2020, fires are permitted outside of these dates in designated areas only. Gas fires or liquid fuel fires are permitted other than on days of total fire ban.

Kelly Hill Conservation Park: All wood fires or solid fuel fires are prohibited throughout the year. Gas fires or liquid fuel fires are permitted other than on days of total fire ban.

Exception: Tea Tree Campsite, Grassdale - All wood fires or solid fuel fires are prohibited from 1 December 2019 to 30 April 2020, fires are permitted outside of these dates in designated areas only. Gas fires or liquid fuel fires are permitted other than on days of total fire ban.

All other Reserves: All wood fires or solid fuel fires are prohibited throughout the year. Gas fires or liquid fuel fires are permitted other than on days of total fire ban.

For further information, please refer to the DEW website <u>www.environment.sa.gov.au</u> or contact the Kangaroo Island Natural Resources Centre (08) 8553 4444 or CFS Fire Bans Hotline 1300 362 361.

4. MID NORTH

Clements Gap Conservation Park, Mokota Conservation Park and Mimbara Conservation Park: All wood fires, solid fuel fires, Gas fires or liquid fuel fires are prohibited throughout the year.

Pandappa Conservation Park and Spring Gully Conservation Park. All wood fires or solid fuel fires are prohibited throughout the year. Gas fires or liquid fuel fires are permitted other than on days of total fire ban.

All other Reserves: All wood fires or solid fuel fires are prohibited from 1 November 2019 to 30 April 2020. Gas fires or liquid fuel fires are permitted other than on days of total fire ban.

Exception: Adelaide International Bird Sanctuary National Park - Winaityiatyi Pangkara, Ocean beach foreshores - Wood fires or solid fuel fires are permitted between high water mark and low water mark, other than on days of total fire ban.

For further information, please refer to the DEW website <u>www.environment.sa.gov.au</u> or contact the Northern and Yorke Natural Resources Centre (08) 8841 3400 or CFS Fire Bans Hotline 1300 362 361.

5. YORKE PENINSULA

Innes National Park: All wood fires or solid fuel fires are prohibited from 1 November 2019 to 30 April 2020, fires are permitted outside of these dates in designated areas only. Gas fires or liquid fuel fires are permitted other than on days of total fire ban.

All other Reserves: All wood fires or solid fuel fires are prohibited throughout the year. Gas fires or liquid fuel fires are permitted other than on days of total fire ban.

For further information, please refer to the DEW website <u>www.environment.sa.gov.au</u> or contact the Northern and Yorke Natural Resources Centre (08) 8841 3400 or CFS Fire Bans Hotline 1300 362 361.

6. MURRAYLANDS

Bandon Conservation Park, Billiatt Conservation Park, Brookfield Conservation Park, Carcuma Conservation Park, Ettrick Conservation Park, Karte Conservation Park, Lowan Conservation Park, Marne Valley Conservation Park, Mowantjie Willauwar Conservation Park, Ngarkat Conservation Park, Peebinga Conservation Park, Poonthie Ruwe Conservation Park, Ridley Conservation Park, Swan Reach Conservation Park: All wood fires or solid fuel fires are prohibited from 1 November 2019 to 30 April 2020. Gas fires or liquid fuel fires are permitted other than on days of total fire ban.

Ngaut Ngaut Conservation Park: Please refer to separate notice published by the Ngaut Ngaut Conservation Park Co-management Board.

All other Reserves: All wood fires or solid fuel fires are prohibited throughout the year.

For further information, please refer to the DEW website <u>www.environment.sa.gov.au</u> or contact the SA Murray – Darling Basin Natural Resources Centres at Berri (08) 8580 1800 or Murray Bridge (08) 8532 9100 or CFS Fire Bans Hotline 1300 362 361.

7. RIVERLAND

Cooltong Conservation Park, Hogwash Bend Conservation Park, Pooginook Conservation park, All wood fires or solid fuel fires are prohibited throughout the year.

All other Reserves: All wood fires or solid fuel fires are prohibited from 1 November 2019 to 30 April 2020. Gas fires or liquid fuel fires are permitted other than on days of total fire ban.

For further information, please refer to the DEW website <u>www.environment.sa.gov.au</u> or contact either the SA Murray – Darling Basin Natural Resources Centres at Berri (08) 8580 1800 or Murray Bridge (08) 8532 9100 or CFS Fire Bans Hotline 1300 362 361.

8. UPPER SOUTH EAST

Aberdour Conservation Park, Bunbury Conservation Reserve, Hardings Springs Conservation Reserve, Mount Boothby Conservation Park, Mount Monster Conservation Park, and Poocher Swamp Game Reserve: All wood fires or solid fuel fires are prohibited throughout the year. Gas fires or liquid fuel fires are permitted other than on days of total fire ban.

Coorong National Park: All wood fires or solid fuel fires are prohibited throughout the year. Gas fires or liquid fuel fires are permitted other than on days of total fire ban.

Exceptions: Ocean beach foreshores - Wood fires or solid fuel fires are permitted between high water mark and low water mark, other than on days of total fire ban. 42 Mile Crossing Campground - wood fires or solid fuel fires are permitted in designated locations except from 1 October 2019 to 30 April 2020 inclusive and on days of total fire ban.

Gum Lagoon Conservation Park: All wood fires or solid fuel fires are prohibited from 15 November 2019 to 30 April 2020. Gas fires or liquid fuel fires are permitted other than on days of total fire ban.

All other Reserves: All wood fires or solid fuel fires are prohibited from 15 November 2019 to 30 April 2020. Gas fires or liquid fuel fires are permitted other than on days of total fire ban.

For further information, please refer to the DEW website <u>www.environment.sa.gov.au</u> or contact the South East Natural Resources Centre (08) 8735 1177 or CFS Fire Bans Hotline 1300 362 361.

9. LOWER SOUTH EAST

Bernouilli Conservation Reserve, Bool Lagoon Game Reserve, Butcher Gap Conservation Park, Desert Camp Conservation Reserve, Ewens Ponds Conservation Park, Hacks Lagoon Conservation Park, Lake Frome Conservation Park, Lower Glenelg River Conservation Park, and Paranki Lagoon Conservation Park: All wood fires or solid fuel fires are prohibited throughout the year. Gas fires or liquid fuel fires are permitted other than on days of total fire ban.

Piccaninnie Ponds Conservation Park: All wood fires or solid fuel fires are prohibited throughout the year. Gas fires or liquid fuel fires are permitted other than on days of total fire ban.

Exception: All reserves with ocean beach foreshores - Wood fires or solid fuel fires are permitted between high water mark and low water mark, provided

- (a) It is not a total fire ban day;
- (b) Wood has been supplied form outside the park;
- (c) A person is in attendance; and
- (d) The fire is extinguished before departure

All other Reserves: All wood fires or solid fuel fires are prohibited from 22 November 2019 to 30 April 2020. Gas fires or liquid fuel fires are permitted other than on days of total fire ban.

For further information, please refer to the DEW website <u>www.environment.sa.gov.au</u> or contact the South East Natural Resources Centre (08) 8735 1177 or CFS Fire Bans Hotline 1300 362 361.

10. FLINDERS

Ikara-Flinders Ranges National Park: All wood fires or solid fuel fires are prohibited from 22 October 2019 to 15 April 2020, fires are permitted outside of these dates in designated areas only. Gas fires or liquid fuel fires are permitted other than on days of total fire ban.

Exception: Within Wilpena Pound - All wood fires, solid fuel fires, liquid fuel or gas fires are prohibited throughout the year other than at Cooinda Camp where gas fires or liquid fuel fires are permitted other than on days of total fire ban.

Mount Remarkable National Park: All wood fires or solid fuel fires are prohibited throughout the year. Gas fires or liquid fuel fires are permitted other than on days of total fire ban.

Exception: Mambray Creek Campground and Baroota Campground – All wood fires or solid fuel fires are prohibited from 22 October 2019 to 9 April 2020, fires are permitted outside of these dates in designated areas only. Gas fires or liquid fuel fires are permitted other than on days of total fire ban.

All other Reserves: All wood fires or solid fuel fires are prohibited throughout the year. Gas fires or liquid fuel fires are permitted other than on days of total fire ban.

For further information, please refer to the DEW website <u>www.environment.sa.gov.au</u> or contact the SA Arid Lands Natural Resources Centre (08) 8648 5300, Northern and Yorke Natural Resources Centre (08) 8841 3400 or Wilpena Visitor Centre (08) 8648 0048 or CFS Fire Bans Hotline 1300 362 361.

11. NORTH EAST PASTORAL

Bimbowrie Conservation Park, Chowilla Regional Reserve, Danggali Conservation Park, Ediacara Conservation Park, Innamincka Regional Reserve, Lake Frome Regional Reserve, Lake Torrens National Park, Pualco Range Conservation Park, Munga-Thirri – Simpson Desert Conservation Park, Munga-Thirri – Simpson Desert Regional Reserve, Vulkathunha-Gammon Ranges National Park,: All wood fires or solid fuel fires are prohibited from 1 November to 31 March 2020. Gas fires or liquid fuel fires are permitted other than on days of total fire ban.

Malkumba-Coongie Lakes National Park, Kati Thanda-Lake Eyre National Park, Wabma Kadarbu Mound Springs Conservation Park: All wood fires or solid fuel fires are prohibited throughout the year. Gas fires or liquid fuel fires are permitted other than on days of total fire ban.

Witjira National Park: All wood fires are prohibited throughout the year. Solid fuel fires are prohibited from 1 November 2019 to 31 March 2020, solid fuel fires are permitted outside of these dates in portable fire pits, braziers with trays, or similar receptacles, other than on days of total fire ban. Gas fires or liquid fuel fires are permitted other than on days of total fire ban.

Exception: Mt Dare Campground – Gas fires or liquid fuel fires are permitted other than on days of total fire ban. Wood fires and solid fuel fires are prohibited from 1 November 2019 to 31 March 2020. Wood fires or solid fuel fires are otherwise permitted providing the following conditions are met:

- (a) it is not a total fire ban day;
- (b) wood has been supplied from outside the park;
- (c) a person is in attendance; and
- (d) the fire is extinguished before departure.

All other Reserves: All wood fires, solid fuel fires, gas fires and liquid fuel fires are prohibited throughout the year.

For further information, please refer to the DEW website <u>www.environment.sa.gov.au</u> or contact the SA Arid Lands Natural Resources Centre (08) 8648 5300, SA Murray – Darling Basin Natural Resources Centre (08) 8595 2111 or CFS Fire Bans Hotline 1300 362 361.

12. EASTERN EYRE PENINSULA

Caralue Bluff Conservation Park, Carappee Hill Conservation Park, Darke Range Conservation Park, Franklin Harbor Conservation Park, Heggaton Conservation Park, Ironstone Hill Conservation Park, Lake Gilles Conservation Park, Middle Camp Hills Conservation Park, Munyaroo Conservation Park, Pinkawillinie Conservation Park, Pinkawillinie Reservoir Conservation Reserve, Poolgarra Conservation Reserve, Rudall Conservation Park, Sheoak Hill Conservation Park, The Plug Range Conservation Park Verran Tanks Conservation Park, Wharminda Conservation Park, Yeldulknie Conservation Park: All wood fires or solid fuel fires are prohibited from 1 November 2019 to 15 April 2020. Gas fires or liquid fuel fires are permitted other than on days of total fire ban.

All other Reserves: All wood fires, solid fuel fires, gas fires and liquid fuel fires are prohibited throughout the year.

For further information, please refer to the DEWNR website <u>www.environment.sa.gov.au</u> or contact the Eyre Peninsula Natural Resources Centre (08) 8688 3111 or CFS Fire Bans Hotline 1300 362 361.

13. NORTH WEST PASTORAL

Lake Gairdner National Park, Lake Torrens National Park, Mamungari Conservation Park and Tallaringa Conservation Park: All wood fires or solid fuel fires are prohibited from 1 November 2019 to 31 March 2020. Gas fires and liquid fuel fires are permitted other than on days of total fire ban.

All other Reserves: All wood fires, solid fuel fires, gas fires and liquid fuel fires are prohibited throughout the year.

For further information, please refer to the DEW website <u>www.environment.sa.gov.au</u> or contact either the Alinytjara Wilurara Natural Resources Centre (08) 8625 3706, Eyre Peninsula Natural Resources Centre (08) 8688 3111 or CFS Fire Bans Hotline 1300 362.

14. LOWER EYRE PENINSULA

Coffin Bay National Park, Kellidie Bay Conservation Park, Lincoln National Park, , Mount Dutton Bay Conservation Park, Murrunatta Conservation Park, Sleaford Mere Conservation Park, Sir Joseph Banks Group Conservation Park, Shannon Conservation Park. All wood fires or solid fuel fires are prohibited from 1 November 2019 to 15 April 2020. Gas fires are permitted other than on days of total fire ban.

Exception: Coffin Bay National Park, Lincoln Nation Park. Wood fires or solid fuel fires are permitted between high water mark and low water mark, providing the following conditions are applied:

- (a) it is not a total fire ban day;
- (b) wood has been supplied from outside the park;
- (c) a person is in attendance; and
- (d) the fire is extinguished before departure.

Exception: Surfleet Cove Campground (Lincoln National Park) - All wood fires or solid fuel fires are prohibited to low water mark between Surfleet Point and Spalding Cove throughout the year. Gas fires or liquid fuel fires are permitted other than on days of total fire ban.

All other Reserves: All wood fires, solid fuel fires, gas fires and liquid fuel fires are prohibited throughout the year.

For further information, please refer to the DEW website www.environment.sa.gov.au or contact the Eyre Peninsula Natural Resources Centre (08) 8688 3111 or CFS Fire Bans Hotline 1300 362 361.

15. WEST COAST

Acraman Creek Conservation Park, Barwell Conservation Park, Bascombe Well Conservation Park, Boondina Conservation Park, Calpatanna Waterhole Conservation Park, Cape Blanche Conservation Park, Caratoola Recreation Park, Chadinga Conservation Park, Cocata Conservation Park, Corrobinnie Hill Conservation Park, Fowlers Bay Conservation Park, Gawler Ranges Conservation Park, Gawler Ranges National Park, Kulliparu Conservation Park, Laura Bay Conservation Park, Lake Gilles Conservation Park, Lake Newland Conservation Park, Nullarbor Regional Reserve, Nullarbor National Park, Peachna Conservation Park, Sceale Bay Conservation Park, Searcy Bay Conservation Park, Venus Bay Conservation Park, Wahgunyah Conservation Park, Wittelbee Conservation Park, Searcy Bay Conservation Park, Venus Bay Conservation Park, Wahgunyah Conservation Park, Wittelbee Conservation Park, Yellabinna Regional Reserve and Yumbarra Conservation Park: All wood fires or solid fuel fires are prohibited from 1 November 2019 to 15 April 2020. Gas fires or liquid fuel fires are permitted other than on days of total fire ban.

All other Reserves: All wood fires, solid fuel fires, gas fires and liquid fuel fires are prohibited throughout the year.

For further information, please refer to the DEW website <u>www.environment.sa.gov.au</u> or contact the Eyre Peninsula Natural Resources Centre(08) 8688 3111, Alinytjara Wilurara Natural Resources Centre (08) 8625 3706 or CFS Fire Bans Hotline 1300 362 361.

NATIONAL PARKS AND WILDLIFE (NATIONAL PARKS) REGULATIONS 2016

Nguat Ngaut Conservation Park—Fire Restrictions

PURSUANT to Regulation 15 of the National Parks and Wildlife (National Parks) Regulations 2016, the Ngaut Ngaut Conservation Park Co-management Board imposes fire restrictions for Ngaut Ngaut Conservation Park as follows:

All wood fires or solid fuel fires are prohibited from 1 November 2019 to 30 April 2020. Gas fires or liquid fuel fires are permitted other than on days of total fire ban.

The purpose of these fire restrictions is to ensure the safety of visitors using the reserve, and in the interests of protecting the reserve and neighbouring properties.

For further information, please refer to the DEW website <u>www.environment.sa.gov.au</u> or contact the SA Murray – Darling Basin Natural Resources Centers at Berri (08) 8580 1800 or Murray Bridge (08) 8532 9100 or CFS Fire Bans Hotline 1300 362 361.

Dated: 22 October 2019

NATIONAL PARKS AND WILDLIFE (NATIONAL PARKS) REGULATIONS 2016

Overnight Closure of Selected Tracks and Walking Trails within Ikara-Flinders Ranges National Park

PURSUANT to Regulations 7(3) (a) and 7(3) (d) of the National Parks and Wildlife (National Parks) Regulations 2016, I, Anthony Brett Magor, National Parks and Wildlife Manager Flinders and Outback, National Parks and Wildlife Service Division, an authorised delegate of the Ikara-Flinders Ranges National Park Co-management Board, close to the public -

- Trezona Track
- Mount Sunderland Track •
- Rifle Range Track
- Old Blinman Track
- Jones Camp Track
- Telegraph Track
- St Mary Peak outside trail
- Cooinda Track
- Pound Gap Track

within Ikara-Flinders Ranges National Park, every night from:

- 9 p.m. to 5 a.m. between Friday, 15 November 2019 and Friday, 31 January 2020

- 8.30 p.m. to 5 a.m. between Friday, 31 January 2020 and Saturday, 29 February 2020 8 p.m. to 5 a.m. between Saturday, 29 February 2020 and Saturday, 30 April 2020 6 p.m. to 5 a.m. between Monday, Thursday, 30 April 2020 and Friday, 31 July 2020 6.30 p.m. to 5 a.m. between Friday, 31 July 2020 and Wednesday, 30 September 2020
- 8.30 p.m. to 5 a.m. between Wednesday, 30 September 2020 and Saturday, 31 October 2020

All tracks and walking trails will remain open outside of these times.

The purpose of the closure is to ensure the safety of the public during a pest control program to be conducted after dark in the vicinity of these tracks.

Dated: 28 October 2019

A. B. MAGOR National Parks and Wildlife Manager Flinders and Outback Department for Environment and Water

NATIONAL PARKS AND WILDLIFE (NATIONAL PARKS) REGULATIONS 2016

Partial Closure of Ikara-Flinders Ranges National Park

PURSUANT to Regulations 7 (3) (a) and 7 (3) (d) of the National Parks and Wildlife (National Parks) Regulations 2016, I, Anthony Brett Magor, National Parks and Wildlife Manager Flinders and Outback, National Parks and Wildlife Service Division, an authorised delegate of the Ikara-Flinders Ranges National Park Co-management Board, close to the public, parts of Ikara-Flinders Ranges National Park from 6 p.m. on Saturday, 30 November 2019 until 6 a.m. on Sunday, 1 March 2020.

The partial closure applies to:

Cooinda Campground; and

The following walking/hiking trails from where they diverge from the Heysen Trail:-

- St Mary Peak (Ngarri Mudlanha) Hike loop route (inside trail)
- Malloga Falls Hike
- Cooinda Camp Trail
- St Mary Peak (Ngarri Mudlanha) Hike direct route (outside trail); and

The following walking/hiking trail from where it diverges from the Boom and Bust Trail (formerly known as the Drought Buster Hike):-

Mount Ohlssen-Bagge Hike

A map identifying the partial closure is available for viewing and/or downloading at the following website: www.parks.sa.gov.au

The purpose of the closure is in the interest of public safety as a result of anticipated high daytime temperatures likely to be experienced in these remote areas within the reserve during the period indicated.

Dated: 28 October 2019

A. B. MAGOR National Parks and Wildlife Manager, Flinders and Outback Department for Environment and Water

NATIONAL PARKS AND WILDLIFE (NATIONAL PARKS) REGULATIONS 2016

Yumbarra Conservation Park—Fire Restrictions

PURSUANT to Regulation 15 of the National Parks and Wildlife (National Parks) Regulations 2016, the Yumbarra Conservation Park Co-management Board imposes fire restrictions for Yumbarra Conservation Park as follows:

All wood fires or solid fuel fires are prohibited from 1 November 2019 to 31 March 2020. Gas fires or liquid fuel fires are 1. permitted other than on days of total fire ban.

The purpose of these fire restrictions is to ensure the safety of visitors using the reserve, and in the interests of protecting the reserve and neighbouring properties.

For further information, please refer to the DEW website <u>www.environment.sa.gov.au</u> or contact either the Alinytjara Wilurara Natural Resources Centre (08) 8625 3706, Eyre Peninsula Natural Resources Centre (08) 8688 3111, or CFS Fire Bans Hotline 1300 362. Dated: 28 October 2019

W. MILLER Board Chairperson

PETROLEUM AND GEOTHERMAL ENERGY ACT 2000

Application for the Renewal of Associated Activities Licence AAL 236

Pursuant to section 65(6) of the *Petroleum and Geothermal Energy Act 2000* (the Act) and Delegation dated 29 June 2018, notice is hereby given that an application for the renewal of Associated Activities Licence AAL 236 within the area described below has been received from:

Great Artesian Oil and Gas Pty Ltd Beach Energy Limited Drillsearch Gas Pty Limited

The renewal application will be determined on or after 28 November 2019.

Description of Renewal Area

All that part of the State of South Australia, bounded as follows:

All coordinates in GDA94, Zone 54					
Easting	Northing				
Area 1					
370764.11mE 370935.17mE 371158.21mE 370992.00mE	6906250.31mN 6906111.24mN 6905953.24mN 6905951.46mN				
370891.60mE 370865.23mE 370765.48mE 370764.11mE	6906021.67mN 6906042.18mN 6906123.50mN 6906250.31mN				
Area 2					
371177.37mE 371237.87mE 371237.87mE 371529.38mE 372090.55mE 372242.43mE 372402.63mE 372388.98mE 372061.48mE 372043.68mE 372023.51mE 371466.77mE 371466.77mE 371207.49mE 371207.49mE 371211.89mE 371211.89mE 371211.89mE 37117.35mE 371177.37mE	6905939.68mN 6905896.82mN 6905617.03mN 6905162.21mN 6905162.21mN 6905154.49mN 6905168.13mN 6904903.53mN 6904871.48mN 6904871.48mN 6905537.93mN 6905537.93mN 6905537.93mN 6905537.93mN 6905841.85mN 6905841.16mN 6905847.26mN 6905847.86mN				

AREA: 0.247 square kilometres approximately

Dated: 23 October 2019

NICK PANAGOPOULOS A/Executive Director Energy Resources Division Department for Energy and Mining Delegate of the Minister for Energy and Mining

PETROLEUM AND GEOTHERMAL ENERGY ACT 2000

Application for the Renewal of Pipeline Licence PL 10

Pursuant to section 65(6) of the *Petroleum and Geothermal Energy Act 2000* (the Act) and Delegation dated 29 June 2018, notice is hereby given that an application for the renewal of Pipeline Licence PL 10 has been received from:

Origin Energy Pipelines Pty Limited

The application for renewal will be determined after 28 November 2019.

Description of Application Area

All that part of the State of South Australia, bounded as follows:

Lines joining point of coordinates set out in the following table:

Australian Map Grid Zone 54

1	
421 879.100mE	6 889 568.889mN
421 879.096mE	6 889 568.468mN
421 879.085mE	6 889 567.468mN
421 873.787mE	6 889 567.525mN
421 870.251mE	6 889 564.065mN
421 869.995mE	6 889 540.266mN
421 887.154mE	6 889 540.081mN
421 892.443mE	6 889 558.728mN
421 900.829mE	6 889 563.406mN
421 901.950mE	6 889 564.032mN
421 903.945mE	6 889 564.011mN

Length: **0.085** km approximately Dated: 23 October 2019

NICK PANAGOPOULOS A/Executive Director Energy Resources Division Department for Energy and Mining Delegate of the Minister for Energy and Mining

PETROLEUM AND GEOTHERMAL ENERGY ACT 2000

SUSPENSION OF CONDITION EXTENSION OF LICENCE TERM

Petroleum Retention Licence PRL 77

Pursuant to section 76A of the *Petroleum and Geothermal Energy Act 2000*, notice is hereby given that Condition 12.1 and Schedule 2 of Petroleum Retention Licence PRL 77 has been suspended for the period from 11 May 2020 to 11 May 2021 inclusive, pursuant to delegated powers dated 29 June 2018.

The term of PRL 77 has been extended by a period corresponding to the period of suspension, such that PRL 77 will now expire on 11 May 2021.

Dated: 23 October 2019

NICK PANAGOPOULOS A/Executive Director Energy Resources Division Department for Energy and Mining Delegate of the Minister for Energy and Mining

PETROLEUM AND GEOTHERMAL ENERGY ACT 2000

SUSPENSION OF PETROLEUM RETENTION LICENCES

PRLs 78, 79, 80, 81, 82 and 84

Pursuant to section 90 of the *Petroleum and Geothermal Energy Act 2000*, notice is hereby given that the abovementioned Petroleum Retention Licences have been suspended for the period 11 November 2019 to 10 May 2020 inclusive, pursuant to delegated powers dated 29 June 2018.

PRLs 78, 79, 80, 81, 82 and 84 will now expire on 12 May 2022.

Dated: 23 October 2019

NICK PANAGOPOULOS A/Executive Director Energy Resources Division Department for Energy and Mining Delegate of the Minister for Energy and Mining

PLANNING, DEVELOPMENT AND INFRASTRUCTURE ACT 2016

SECTION 84(1)(J)

Variation of Riverland Regional Assessment Panel

Preamble

- 1. Section 84(1)(j) of the *Planning, Development and Infrastructure Act 2016* provides that the Minister for Planning may, by subsequent notice published in the Gazette, vary a notice under Section 84 (1) (a).
- Under Section 84(1)(a) of the *Planning, Development and Infrastructure Act 2016*, the Minister for Planning constituted the Riverland Regional Assessment Panel by notice published in the *Government Gazette* No. 67 on Friday 29 September 2017, page 4220 titled *Constitution of Riverland Regional Assessment Panel* with members terms of office from 1 October 2017 until 30 September 2019.
- Under Section 84(1)(j) of the Planning, Development and Infrastructure Act 2016, the Minister for Planning varied the members terms of office for the Riverland Regional Assessment Panel by notice published in the Government Gazette No. 50 on Thursday, 17 October 2019, page 3528 titled Variation of Riverland Regional Assessment Panel to 1 October 2017 until 30 September 2021.

NOTICE

PURSUANT to Section 84 (1) (j) of the *Planning, Development and Infrastructure Act 2016,* I, Stephan Knoll, Minister for Planning, to whom the administration of the Act is committed, vary the membership and member terms of office of the Riverland Regional Assessment Panel constituted under Section 84 (1) (a) and Schedule 13, Clause (1) (a) of the Act:-

Member: (from 1 October 2017 until 30 September 2021) Bruce Ballantyne (Presiding member) Julie Lewis Jake McVicar Geoff Parsons Cr Trevor Norton Dated: 26 October 2019

HON STEPHAN KNOLL MP Minister for Planning

RADIATION PROTECTION AND CONTROL ACT 1982

SECTION 44

Notice by Delegate of the Minister for Environment and Water

PURSUANT to section 44 of the Radiation Protection and Control Act 1982 (the Act), I, Amanda Fortanier, Team Leader, Radiation Health, Mining and Radiation Branch of the Environment Protection Authority, being a person to whom the powers of the Minister under that section have been delegated under the Act, exempt diagnostic radiographers from the requirements of Regulation 39 of the Radiation Protection and Control (Ionising Radiation) Regulations 2015, subject to the following conditions:

- 1 This exemption only applies to the exposure of a person to ionising radiation for the purposes of plain radiography of the abdomen, where the exposure has been directed by Amber Wilson while engaged in the capacity of Neonatal Nurse Practitioner at Flinders Medical Centre, and
- 2 The direction referred to in Condition 1 must comply with the following requirements:
 - (a) it must be in writing;
 - (b) it must contain details of the examination or treatment being undertaken;
 - (c) it must contain the clinical indications for the examination or treatment;
 - (d) it must contain a statement by Amber Wilson that she has due authority to give the direction;
 - (e) it must be signed by Amber Wilson; and
 - (f) it must be signed by the licensed person who is performing the examination or treatment.
- 3 Amber Wilson must, when directed to do so by the Environment Protection Authority, provide the Environment Protection Authority with a written report on diagnostic radiography authorised by her during a period specified by the Environment Protection Authority. The report must contain statistics of diagnostic radiography authorised and details of any radiation safety issues associated with the examinations during the specified period.

4 The exemption shall take effect commencing on the date of publication of this Notice in the *Government Gazette*.

Dated: 3 October 2019

A. J. FORTANIER Delegate of the Minister for Environment and Water

RADIATION PROTECTION AND CONTROL ACT 1982

SECTION 44

Notice by Delegate of the Minister for Environment and Water

PURSUANT to section 44 of the Radiation Protection and Control Act 1982 (the Act), I, Amanda Fortanier, Team Leader, Radiation Health, Mining and Radiation Branch of the Environment Protection Authority, being a person to whom the powers of the Minister under that section have been delegated under the Act, exempt diagnostic radiographers from the requirements of Regulation 39 of the Radiation Protection and Control (Ionising Radiation) Regulations 2015, subject to the following conditions:

- 1 This exemption only applies to the exposure of a person to ionising radiation for the purposes of plain radiography of the abdomen, where the exposure has been directed by Dalbir Singh while engaged in the capacity of Neonatal Nurse Practitioner at Lyell McEwin Hospital, and
- 2 The direction referred to in Condition 1 must comply with the following requirements:
 - (*a*) it must be in writing;
 - (b) it must contain details of the examination or treatment being undertaken;
 - (c) it must contain the clinical indications for the examination or treatment;
 - (d) it must contain a statement by Dalbir Singh that he has due authority to give the direction;
 - (e) it must be signed by Dalbir Singh; and
 - (f) it must be signed by the licensed person who is performing the examination or treatment.
- 3 Dalbir Singh must, when directed to do so by the Environment Protection Authority, provide the Environment Protection Authority with a written report on diagnostic radiography authorised by him during a period specified by the Environment Protection Authority. The report must contain statistics of diagnostic radiography authorised and details of any radiation safety issues associated with the examinations during the specified period.
- 4 The exemption shall take effect commencing on the date of publication of this Notice in the *Government Gazette*.

Dated: 3 October 2019

A. J. FORTANIER Delegate of the Minister for Environment and Water

RADIATION PROTECTION AND CONTROL ACT 1982

SECTION 44

Notice by Delegate of the Minister for Environment and Water

PURSUANT to section 44 of the Radiation Protection and Control Act 1982 (the Act), I, Amanda Fortanier, Team Leader, Radiation Health, Mining and Radiation Branch of the Environment Protection Authority, being a person to whom the powers of the Minister under that section have been delegated under the Act, exempt diagnostic radiographers from the requirements of Regulation 39 of the Radiation Protection and Control (Ionising Radiation) Regulations 2015, subject to the following conditions:

- 1 This exemption only applies to the exposure of a person to ionising radiation for the purposes of plain radiography of the abdomen, where the exposure has been directed by Johnny Gallardo Canales while engaged in the capacity of Neonatal Nurse Practitioner at Lyell McEwin Hospital, and
- 2 The direction referred to in Condition 1 must comply with the following requirements:
 - (*a*) it must be in writing;
 - (b) it must contain details of the examination or treatment being undertaken;

31 October 2019

- (c) it must contain the clinical indications for the examination or treatment;
- (d) it must contain a statement by Johnny Gallardo Canales that he has due authority to give the direction;
- (e) it must be signed by Johnny Gallardo Canales; and
- (f) it must be signed by the licensed person who is performing the examination or treatment.
- 3 Johnny Gallardo Canales must, when directed to do so by the Environment Protection Authority, provide the Environment Protection Authority with a written report on diagnostic radiography authorised by him during a period specified by the Environment Protection Authority. The report must contain statistics of diagnostic radiography authorised and details of any radiation safety issues associated with the examinations during the specified period.

4 The exemption shall take effect commencing on the date of publication of this Notice in the *Government Gazette*.

Dated: 3 October 2019

A. J. FORTANIER Delegate of the Minister for Environment and Water

RADIATION PROTECTION AND CONTROL ACT 1982

SECTION 44

Notice by Delegate of the Minister for Environment and Water

PURSUANT to Section 44 of the *Radiation Protection and Control Act 1982* (the Act), I, **Tony Circelli, Chief Executive** of the Environment Protection Authority, being a person to whom the powers of the Minister under that section have been delegated under the Act, exempt the holder of Licence 50979 issued pursuant to Section 24 of the Act from the requirement to pay the annual fee prescribed by Section 24(4a) of the Act on applying to renew licence 50979, subject to the following conditions:

The exemption will apply to the annual fee payable for one calendar year only from the commencement of Licence 50979 as renewed upon the expiration of the current term on 31 October 2019.

Dated: 22 October 2019

T. CIRCELLI Delegate of the Minister for Environment and Water

ROAD TRAFFIC ACT 1961

Operate Breath Analysing Instruments

I, GRANT STEVENS, Commissioner of Police, do hereby notify that on and from 29 August, 2019, the following persons were authorised by the Commissioner of Police to operate breath analysing instruments as defined in and for the purposes of the:

- Road Traffic Act 1961;

- Harbors and Navigation Act 1993;
- Security and Investigation Industry Act 1995; and

Rail Safety National Law (South Australia) Act 2012.

PD Number	Officer Name
77090	CLEMENTS, James John
75048	DANIELS, Ryan
77092	HUGHES, Thomas Daniel
76360	MCGINLEY, Cameron Alan
75193	STARK, Benjamin Alec
75140	TAYLOR, Kent Llewellyn
73844	TAYLOR, Steven
57556	VAN HETEREN, David Wayne
76884	VINCENT, Andrew Peter

Dated: 29 August 2019

Reference: 2019-0111

GRANT STEVENS Commissioner of Police

SOUTH AUSTRALIAN WATER CORPORATION ACT 1994

Access to Reservoir Reserves owned by SA Water

Pursuant to Section 18A of the South Australian Water Corporation Act 1994 a person is prohibited from entering and remaining on SA Water's land including reservoir reserves without authority.

Commencing 20 October 2019, Public Access is available at Warren and Bundaleer Reservoir Reserves to undertake recreational activities in accordance with SA Water's Conditions of Access and on-site signs/information. This includes the requirement to hold a valid permit for fishing at these sites.

All visitors must comply with access conditions, including signs and all reasonable directions made by persons authorised by SA Water to administer the access arrangements. Site entry may be refused and/or varied by persons authorised by SA Water and at any time for non-compliance with access conditions or other reason including SA Water operational requirements.

This notice supersedes any previous gazettal notices relating to public access at Warren and Bundaleer Reservoirs.

Dated: 20 October 2019

MARK GOBBIE A/Chief Executive SA Water ADELAIDE WATER DISTRICT

WATER MAINS AND SEWERS

Office of the South Australian Water Corporation

WATER MAINS LAID

Notice is hereby given that the following main pipes or parts of main pipes have been laid down by the South Australian Water Corporation in or near the undermentioned water districts and are now available for a constant supply of water to adjacent land.

ADELAIDE HILLS COUNCIL Buchanan Drive, Woodforde. p12-15 Anderson Street, Woodforde. p12-15 Lewis Walk, Woodforde. p12-15 MacIntyre Brae, Woodforde. p12-15 CAMPBELLTOWN CITY COUNCIL Fir Street, Rostrevor. p39 CITY OF CHARLES STURT Fourth Street, Bowden. p22 and 23 Guild Place, Bowden. p22 and 23 Plenty Place, Bowden. p22 and 23 Third Street, Bowden. p22 and 23 Easement in lot 7000 in LTRO DP 119362 (road shown as Laneway Three in Land Division number 252/G322/17), Third Street, Bowden. p22 and 23 TOWN OF GAWLER Luxton Avenue, Gawler East. p62 and 63 Ogilvy Road, Gawler East. p62 and 63 Stow Walk, Gawler East. p62 and 63 CITY OF MARION Moonya Avenue, Seacombe Gardens. p9 DISTRICT COUNCIL OF MOUNT BARKER Whittaker Terrace, Mount Barker. p24-26 CITY OF NORWOOD, PAYNEHAM & ST PETERS Amery Lane, Beulah Park. p30 CITY OF PLAYFORD Darling Street, Angle Vale. p3 and 4 Riverview Drive, Angle Vale. p3 and 4 Cooper Place, Angle Vale. p3 and 4 Brittlewood Drive, Eyre. p5 and 6 Waratah Avenue, Eyre. p5 and 6 Ash Lane, Eyre. p5 and 6 Sturt Circuit, Eyre. p5 and 6 Marigold Lane, Eyre. p5 and 6 CITY OF PORT ADELAIDE ENFIELD Idla Crescent, Enfield. p1 and 2

Pultawilta Avenue, Enfield. p1 and 2
 Easements in lot 500 in LTRO DP 121735 (roads shown as Yukita Drive, Poulis Lane and Road A in Land Division number 040/D129/18), Grand Junction Road, Enfield. p1 and 2

BUNDALEER COUNTRY LANDS WATER DISTRICT

WAKEFIELD REGIONAL COUNCIL Templeton Road, Balaklava. p16

TWO WELLS WATER DISTRICT

DISTRICT COUNCIL OF MALLALA

Easements in lot 300 in LTRO DP 117552 (roads shown as Road A and Road B in Land Division number 312/D003/16), Germantown Road, Lewiston. p70-73

SEWERS LAID

Notice is hereby given that the following sewers have been laid down by the South Australian Water Corporation in the undermentioned drainage areas and are now available for house connections.

ADELAIDE DRAINAGE AREA

ADELAIDE HILLS COUNCIL In and across Buchanan Drive, Woodforde. FB 1290 p45-49 In and across Chisolm Lane, Woodforde. FB 1290 p45, 46 and 48 Cameron Lane, Woodforde. FB 1290 p45, 46 and 48 Across and in Maxwell Lane, Woodforde. FB 1290 p45, 46 and 48 Across Anderson Street, Woodforde. FB 1290 p45, 465 and 48 Easements in lots 118-110 in LTRO DP 119157, Buchanan Drive, Woodforde. FB 1290 p45-48 In and across Lewis Walk, Woodforde. FB 1290 p45-47 and 49 Easement in lot 5004 in LTRO DP 114195, Norton Summit Road, Woodforde. FB 1290 p45, 46 and 49 CITY OF BURNSIDE Amery Lane, Beulah Park. FB 1291 p46

CAMPBELLTOWN CITY COUNCIL Fir Street, Rostrevor. FB 1291 p48 Ferris Street, Magill. FB 1291 p49

CITY OF CHARLES STURT Ryan Avenue, Woodville West. FB 1291 p43 Across Drayton Street, Bowden. FB 1290 p50-52 In and across Fourth Street, Bowden. FB 1290 p50-52 Plenty Place, Bowden. FB 1290 p50-52 Guild Place, Bowden. FB 1290 p50-52 In and across Third Street, Bowden. FB 1290 p50-52 Easements in lot 7000 in LTRO DP 119362 (proposed road currently shown as Laneway Three in Land Division Number 252/G384/17), Third Street, Bowden. FB 1290 p50-52 CITY OF HOLDFAST BAY Swan Street, Brighton. FB 1291 p40 Mott Terrace, Seacliff Park. FB 1291 p53 CITY OF MARION Railway Terrace, Ascot Park. FB 1291 p41 Struan Avenue, Warradale. FB 1291 p42 CITY OF NORWOOD PAYNEHAM & ST PETERS Edward Street, Norwood, FB 1291 p45 Wakelin Street, Glynde. FB 1291 p52 CITY OF ONKAPARINGA In and across Samuel Street, Hackham. FB 1294 p1 and 2 Easements in lot 77 in LTRO DP 120119, lots 9 and 8 in LTRO DP 15385 (proposed road Mina Parade in Land Division Number 145/D097/18) Gates Road, Hackham. FB 1294 p1 and 2 York Drive, Flagstaff Hill. FB 1291 p55 Bunbury Road, Port Noarlunga South. FB 1291 p58 CITY OF PLAYFORD Darling Street, Angle Vale. FB 1290 p39-41 Riverview Drive, Angle Vale. FB 1290 p39-41 Cooper Place, Angle Vale. FB 1290 p39-41 Easements in lot 8001 in LTRO DP 120400, Stebonheath Road, Eyre. FB 1290 p42-44 Marigold Lane, Eyre. FB 1290 p42-44 Across and in Sturt Circuit, Eyre. FB 1290 p42-44 CITY OF PORT ADELAIDE ENFIELD Pultawilta Avenue, Enfield. FB 1290 p36-38 Across and in Idla Crescent, Enfield. FB 1290 p36-38 road known as Road 'A' Easements in lot 500 in LTRO DP 121735 (proposed road known as Road 'A' and roads Poulis Lane, Yutika Drive in Land Division Number 040/D129/18), Grand Junction Road, Enfield. FB 1290 p36-38 Yutika Drive, Enfield. FB 1290 p36-38 Cole Street, Klemzig. FB 1291 p47 CITY OF WEST TORRENS Glengyle Terrace, Glandore. FB 1291 p50 MURRAY BRIDGE COUNTRY DRAINAGE AREA THR RURAL CITY OF MURRAY BRIDGE Easements in lot 901 in LTRO DP 120338 (proposed road shown as 'Road CL01' in Land Division Number 415/D015/17), Hindmarsh Road, Murray Bridge. FB 1290 p57, 58 and 60 Easements in lots 8-2 in LTRO DP 120338, Hindmarsh Road, Murray Bridge. FB 1290 p57, 58 and 60 Easements in lots 9-24 in LTRO DP 120338, Hindmarsh Road, Murray Bridge. FB 1290 p57-60 OUTSIDE ADELAIDE DRAINAGE AREA TOWN OF GAWLER OWN OF GAWLER Burford Street, Gawler East. FB 1290 p53-55 Easements in lot 7045 in LTRO DP 122316 (proposed roads Burford Street, Stow Walk, Ogilvy Road and Luxton Avenue in Land Division Number 490/D009/17), Balmoral Road, Gawler East. FB 1290 p53-56
Division LTRO DP 122316 Ogilvy Road. Gawler East. FB 1290 p53-55 Across and in Ogilvy Road, Gawler East. FB 1290 p53-55 Stow Walk, Gawler East. FB 1290 p53-55 Easement in lot 45 in LTRO DP 122316, Stow Walk, Gawler East. FB 1290 p53, 54 and 56 Luxton Avenue, Gawler East. FB 1290 p53, 54 and 56 Dated: 31 October 2019 MARK GOBBIE Acting Chief Executive Officer South Australian Water Corporation

WILDERNESS PROTECTION REGULATIONS 2006

Wilderness Protection Areas—Fire Restrictions

PURSUANT to Regulation 12 of the Wilderness Protection Regulations 2006, I, Michael Joseph Williams, Director of National Parks and Wildlife impose fire restrictions for Wilderness Protection Areas located in the South Australian Country Fire Service Fire Ban Districts as listed in Schedule 1 below.

The purpose of these fire restrictions is to ensure the safety of visitors, and in the interests of protecting the Wilderness Protection Areas and neighbouring properties.

Dated: 24 October 2019

M. J. WILLIAMS Director of National Parks and Wildlife

SCHEDULE 1

1. KANGAROO ISLAND

All Wilderness Protection Areas: All wood fires or solid fuel fires are prohibited throughout the year. Gas fires or liquid fuel fires are permitted other than on days of total fire ban.

For further information, please refer to the DEW website <u>www.environment.sa.gov.au</u> or contact the Kangaroo Island Natural Resources Centre (08) 8553 4444 or CFS Fire Bans Hotline 1300 362 361.

2. EASTERN EYRE PENINSULA

All Wilderness Protection Areas: All wood fires or solid fuel fires are prohibited throughout the year. Gas fires or liquid fuel fires are permitted other than on days of total fire ban.

For further information, please refer to the DEW website <u>www.environment.sa.gov.au</u> or contact the Eyre Peninsula Natural Resources Centre (08) 8688 3111 or CFS Fire Bans Hotline 1300 362 361.

3. LOWER EYRE PENINSULA

All Wilderness Protection Areas: All wood fires or solid fuel fires are prohibited to low water mark throughout the year. Gas fires or liquid fuel fires are permitted other than on days of total fire ban.

For further information, please refer to the DEW website <u>www.environment.sa.gov.au</u> or contact the Eyre Peninsula Natural Resources Centre (08) 8688 3111 or CFS Fire Bans Hotline 1300 362 361.

4. MURRAYLANDS

All Wilderness Protection Areas: All wood fires, solid fuel fires and gas fires or liquid fuel fires are prohibited throughout the year.

For further information, please refer to the DEW website <u>www.environment.sa.gov.au</u> or contact the SA Murray - Darling Basin Natural Resources Centre at Berri (08) 8580 1800 or Murray Bridge (08) 8532 9100 or CFS Fire Bans Hotline 1300 362 361.

5. NORTH EAST PASTORAL

All Wilderness Protection Areas: All wood fires or solid fuel fires are prohibited throughout the year. Gas fires or liquid fuel fires are permitted other than on days of total fire ban.

Danggali Wilderness Area: All wood fires or solid fuel fires and gas fires or liquid fuel fires are prohibited throughout the year.

For further information, please refer to the DEW website <u>www.environment.sa.gov.au</u> or contact the Natural Resources Centre (08) 8532 9100 or CFS Fire Bans Hotline 1300 362 361.

6. NORTH WEST PASTORAL

Yellabinna Wilderness Protected Area: All wood fires or solid fuel fires are prohibited from 1 November 2019 to 31 March 2020. Gas fires or liquid fuel fires are permitted other than on days of total fire ban.

For further information, please refer to the DEW website <u>www.environment.sa.gov.au</u> or contact the Alinytjara Wilurara Natural Resources Centre (08) 8625 5690 or Eyre Peninsula Natural Resources Centre (08) 8688 3111 or CFS Fire Bans Hotline 1300 362 361.

7. WEST COAST

Nullarbor Wilderness Protection Area: All wood fires or solid fuel fires are prohibited from 1 November 2019 to 15 April 2020. Gas fires or liquid fuel fires are permitted other than on days of total fire ban.

For further information, please refer to the DEW website <u>www.environment.sa.gov.au</u> or contact the Alinytjara Wilurara Natural Resources Centre (08) 8625 5690 or Eyre Peninsula Natural Resources Centre (08) 8688 3111 or CFS Fire Bans Hotline 1300 362 361.

31 October 2019

South Australia

Statutes Amendment (Attorney-General's Portfolio) (No 2) Act (Commencement) Proclamation 2019

1—Short title

This proclamation may be cited as the *Statutes Amendment (Attorney-General's Portfolio)* (*No 2*) *Act (Commencement) Proclamation 2019.*

2—Commencement of Parts

Parts 4 and 17 of the *Statutes Amendment* (*Attorney-General's Portfolio*) (*No 2*) *Act 2019* (No 21 of 2019) come into operation on 7 November 2019.

Made by the Governor

with the advice and consent of the Executive Council on 31 October 2019

South Australia

Statutes Amendment (Attorney-General's Portfolio No 3) Act (Commencement) Proclamation 2019

1—Short title

This proclamation may be cited as the *Statutes Amendment (Attorney-General's Portfolio No 3) Act (Commencement) Proclamation 2019.*

2—Commencement of Part

Part 12 of the *Statutes Amendment (Attorney-General's Portfolio No 3) Act 2017* (No 70 of 2017) comes into operation on 9 December 2019.

Made by the Governor

with the advice and consent of the Executive Council on 31 October 2019

South Australia

Administrative Arrangements (Administration of Public Interest Disclosure Act) Proclamation 2019

under section 5 of the Administrative Arrangements Act 1994

1—Short title

This proclamation may be cited as the Administrative Arrangements (Administration of Public Interest Disclosure Act) Proclamation 2019.

2—Commencement

This proclamation comes into operation on the day on which it is made.

3—Administration of Act committed to Attorney-General

The administration of the *Public Interest Disclosure Act 2018* is committed to the Attorney-General.

Made by the Governor

with the advice and consent of the Executive Council on 31 October 2019

South Australia

Planning, Development and Infrastructure (Swimming Pool Safety) Variation Regulations 2019

under the Planning, Development and Infrastructure Act 2016

Contents

Part 1—Preliminary

1 Short title

2 Commencement

3 Variation provisions

Part 2—Variation of *Planning*, *Development and Infrastructure* (Swimming Pool Safety) Regulations 2019

4 Variation of regulation 6—Requirements for designated safety features for swimming pools

Part 1—Preliminary

1—Short title

These regulations may be cited as the *Planning*, *Development and Infrastructure* (Swimming Pool Safety) Variation Regulations 2019.

2—Commencement

These regulations come into operation on the day on which they are made.

3—Variation provisions

In these regulations, a provision under a heading referring to the variation of specified regulations varies the regulations so specified.

Part 2—Variation of Planning, Development and Infrastructure (Swimming Pool Safety) Regulations 2019

4—Variation of regulation 6—Requirements for designated safety features for swimming pools

- (1) Regulation 6(1)—delete "and (3)(a)"
- (2) Regulation 6—after subregulation (1) insert:
 - (1a) For the purposes of section 156(3)(a) of the Act—
 - (a) the requirements under subregulation (1) are prescribed; and
 - (b) the designated owner of a swimming pool must ensure that designated safety features are installed and maintained in accordance with the relevant requirements under subregulation (1).

Note—

As required by section 10AA(2) of the *Subordinate Legislation Act 1978*, the Minister has certified that, in the Minister's opinion, it is necessary or appropriate that these regulations come into operation as set out in these regulations.

Made by the Governor

with the advice and consent of the Executive Council on 31 October 2019

No 225 of 2019

South Australia

Controlled Substances (Controlled Drugs, Precursors and Plants) (N-Ethylpentylone) Variation Regulations 2019

under the Controlled Substances Act 1984

Contents

Part 1—Preliminary

1 Short title

2 Commencement

3 Variation provisions

Part 2—Variation of Controlled Substances (Controlled Drugs, Precursors and Plants) Regulations 2014

4 Variation of Schedule 1—Controlled drugs

Part 1—Preliminary

1—Short title

These regulations may be cited as the Controlled Substances (Controlled Drugs, Precursors and Plants) (N-Ethylpentylone) Variation Regulations 2019.

2—Commencement

These regulations come into operation on the day on which they are made.

3—Variation provisions

In these regulations, a provision under a heading referring to the variation of specified regulations varies the regulations so specified.

Part 2—Variation of Controlled Substances (Controlled Drugs, Precursors and Plants) Regulations 2014

4—Variation of Schedule 1—Controlled drugs

Schedule 1, Part 1—after the table entry relating to "Benzethidine" insert the following entry (such that the amounts specified in the second, third and fourth columns below appear in the table under the headings "Large commercial (mixed)", "Commercial (mixed)" and "Trafficable (mixed)" respectively):

1-(1,3-Benzodioxol-5-yl)-	1 kg	0.5 kg	2 g
2-(ethylamino)pentan-1-			
one (N-Ethylpentylone)			

Note—

As required by section 10AA(2) of the *Subordinate Legislation Act 1978*, the Minister has certified that, in the Minister's opinion, it is necessary or appropriate that these regulations come into operation as set out in these regulations.

Made by the Governor

on the recommendation of the Controlled Substances Advisory Council and with the advice and consent of the Executive Council on 31 October 2019

No 226 of 2019

South Australia

Spent Convictions (Prescribed Exclusions) Variation Regulations 2019

under the Spent Convictions Act 2009

Contents

Part 1—Preliminary

- 1 Short title
- 2 Commencement
- 3 Variation provisions

Part 2—Variation of Spent Convictions Regulations 2011

Insertion of regulation 5AA
 5AA Prescribed exclusions (Schedule 1 clause a1 of Act)
 Substitution of regulation 6
 6 Prescribed exclusions (Schedule 1 clause 14 of Act)

Part 1—Preliminary

1—Short title

These regulations may be cited as the *Spent Convictions (Prescribed Exclusions) Variation Regulations 2019.*

2—Commencement

These regulations come into operation on the day on which Part 14 of the *Statutes* Amendment (Attorney-General's Portfolio) (No 2) Act 2019 comes into operation.

3—Variation provisions

In these regulations, a provision under a heading referring to the variation of specified regulations varies the regulations so specified.

Part 2—Variation of Spent Convictions Regulations 2011

4—Insertion of regulation 5AA

After regulation 5A insert:

5AA—Prescribed exclusions (Schedule 1 clause a1 of Act)

For the purposes of Schedule 1 clause a1(4) of the Act, the exclusions set out in the following clauses of Schedule 1 of the Act do not apply in relation to a finding (as constituting a conviction for the purposes of the Act) that is taken to be immediately spent under section 4(1a) of the Act:

- (a) clauses 2, 5 and 9;
- (b) clauses 10 to 13 (inclusive).

5—Substitution of regulation 6

Regulation 6—delete the regulation and substitute:

6—Prescribed exclusions (Schedule 1 clause 14 of Act)

- (1) Sections 10, 11 and 12 of the Act do not apply in relation to a person employed, or seeking employment, as a protective security officer under the *Protective Security Act 2007* (except in relation to a person in respect of whom a finding or conviction has been taken to be an immediately spent conviction).
- (2) If conduct that was the subject of a person's immediately spent conviction constituted a breach of the person's employment conditions, section 10 of the Act does not, for the prescribed period, operate to prevent—
 - (a) where the employer with whom the person was employed at the time the conduct occurred is still the employer of the person—the employer from having regard to the immediately spent conviction—
 - (i) for the purposes described in section 10(c); or
 - (ii) as a proper ground for the taking of an action described in section 10(d); or
 - (b) the employer with whom the person was employed at the time the conduct occurred (whether still the employer of the person or not) from disclosing the immediately spent conviction to a prospective employer of the person in the context of providing a reference (however described); or
 - (c) a prospective employer of the person from regarding the immediately spent conviction as a proper ground for the taking of an action described in section 10(d).
- (3) A reference in subregulation (2) to a person being *employed* will be taken to include a reference to a person who—
 - (a) carries out work under a contract for services; and
 - (b) undertakes practical training as part of an educational or vocational course,

and a reference to *employer* and *employment* is to be construed accordingly.

(4) In this regulation—

employment condition includes any condition or requirement breach of which would constitute grounds for the taking of an action described in section 10(d) of the Act (including, to avoid doubt, a requirement to observe a code of conduct);

immediately spent conviction means—

- (a) a finding (constituting a conviction for the purposes of the Act) that is taken to be immediately spent under section 4(1a) of the Act; or
- (b) a conviction for an offence that is taken to be immediately spent under section 6(4) of the Act;

prescribed period, in relation to an immediately spent conviction referred to in this regulation, means—

- (a) if the relevant finding or conviction is in relation to an eligible juvenile offence other than where the person was dealt with as an adult—5 consecutive years; or
- (b) in any other case—10 consecutive years,

from the day on which the finding or conviction is taken to be immediately spent.

Note—

As required by section 10AA(2) of the *Subordinate Legislation Act 1978*, the Minister has certified that, in the Minister's opinion, it is necessary or appropriate that these regulations come into operation as set out in these regulations.

Made by the Governor

with the advice and consent of the Executive Council on 31 October 2019

No 227 of 2019

South Australia

National Parks and Wildlife (Amendment of Schedules 7, 8 and 9 of Act) Regulations 2019

under section 80(2a) of the National Parks and Wildlife Act 1972

Contents

Part 1—Preliminary

- 1 Short title
- 2 Commencement
- 3 Amendment provisions

Part 2—Amendment of Schedule 7 of National Parks and Wildlife Act 1972

4 Amendment of Schedule 7—Endangered species

Part 3—Amendment of Schedule 8 of National Parks and Wildlife Act 1972

5 Amendment of Schedule 8—Vulnerable species

Part 4—Amendment of Schedule 9 of National Parks and Wildlife Act 1972

6 Amendment of Schedule 9—Rare species

Part 1—Preliminary

1—Short title

These regulations may be cited as the *National Parks and Wildlife (Amendment of Schedules 7, 8 and 9 of Act) Regulations 2019.*

2—Commencement

These regulations come into operation on 1 January 2020.

3—Amendment provisions

In these regulations, a provision under a heading referring to the amendment of a specified Schedule in the *National Parks and Wildlife Act 1972* amends the Schedule so specified.

Part 2—Amendment of Schedule 7 of National Parks and Wildlife Act 1972

4—Amendment of Schedule 7—Endangered species

(1) Schedule 7, Part 1, table—delete the table and substitute:

Common name	Species
Mammals	
	ACROBATIDAE
Feathertail Glider	Acrobates pygmaeus

Common name	Species
	BALAENOPTERIDAE
Blue Whale	BALAENOPTERIDAE Balaenoptera musculus
Blue whate	Dataenoptera musculus
	CHAEROPODIDAE
Pig-footed Bandicoot	Chaeropus ecaudatus
	DASYURIDAE
Agile Antechinus	Antechinus agilis
Swamp Antechinus (mainland)	Antechinus minimus maritimus
Brush-tailed Mulgara	Dasycercus blythi
Kowari	Dasyuroides byrnei
Western Quoll	Dasyurus geoffroii
Spotted-tailed Quoll	Dasyurus maculatus
Eastern Quoll	Dasyurus viverrinus
Red-tailed Phascogale	Phascogale calura
Brush-tailed Phascogale	Phascogale tapoatafa
Kangaroo Island Dunnart	Sminthopsis griseoventer aitkeni
	MACROPODIDAE
Rufous Hare-wallaby	Lagorchestes hirsutus
Eastern Hare-wallaby	Lagorchestes leporides
Toolache Wallaby	Macropus greyi
Crescent Nailtail Wallaby	Onychogalea lunata
Black-footed Rock-wallaby (MacDonnell Ranges race)	Petrogale lateralis (MacDonnell Ranges race)
Tasmanian Pademelon	Thylogale billardierii
	MEGADERMATIDAE
Ghost Bat	Macroderma gigas
	MURIDAE
White-footed Tree-rat	Conilurus albipes
Lesser Stick-nest Rat	Leporillus apicalis
Short-tailed Hopping-mouse	Notomys amplus
Long-tailed Hopping-mouse	Notomys longicaudatus
Shark Bay Mouse	Pseudomys fieldi
Gould's Mouse	Pseudomys gouldii
Heath Mouse	Pseudomys shortridgei

Common name	Species	
Pale Field-rat	Rattus tunneyi	
	MYRMECOBIIDAE	
Numbat	Myrmecobius fasciatus	
	ORNITHORHYNCHIDAE	
Platypus	Ornithorhynchus anatinus	
	OTARIIDAE	
Subantarctic Fur-seal	Arctocephalus tropicalis	
	PERAMELIDAE	
Golden Bandicoot	Isoodon auratus	
Western Barred Bandicoot	Perameles bougainville	
Desert Bandicoot	Perameles eremiana	
Eastern Barred Bandicoot	Perameles gunnii	
	PETAURIDAE	
Yellow-bellied Glider	Petaurus australis	
Squirrel Glider	Petaurus norfolcensis	
	POTORIDAE	
Burrowing Bettong	Bettongia lesueur	
Brush-tailed Bettong (eastern subspecies)	Bettongia penicillata penicillata	
Desert Rat-kangaroo	Caloprymnus campestris	
Long-nosed Potoroo	Potorous tridactylus	
	TACHYGLOSSIDAE	
Short-beaked Echidna (Kangaroo Island)	Tachyglossus aculeatus multiaculeatus	
	THYLACOMYIDAE	
Lesser Bilby	Macrotis leucura	
	VESPERTILIONIDAE	
Little Pied Bat	Chalinolobus picatus	
Eastern False Pipistrelle	Falsistrellus tasmaniensis	
Southern Bent-winged Bat	Miniopterus orianae bassanii	
Large-footed Myotis	Myotis macropus	
Gould's Long-eared Bat	Nyctophilus gouldi	

Common name	Species
Birds	
	ACANTHIZIDAE
Chestnut-rumped Heathwren (Mount Lofty Ranges)	Hylacola pyrrhopygia parkeri
	ACCIPITRIDAE
Grey Goshawk	Accipiter novaehollandiae
White-bellied Sea Eagle	Haliaeetus leucogaster
Square-tailed Kite	Lophoictinia isura
	ALCEDINIDAE
Azure Kingfisher	Ceyx azureus azureus
	ANSERANATIDAE
Magpie Goose	Anseranas semipalmata
	ARDEIDAE
Australasian Bittern	Botaurus poiciloptilus
Black-backed Bittern (Australian Little Bittern)	Ixobrychus dubius
	ARTAMIDAE
Pied Currawong (south east subspecies)	Strepera graculina ashbyi
Grey Currawong (far western subspecies)	Strepera versicolor plumbea
	CACATUIDAE
Red-tailed Black Cockatoo (south east subspecies)	Calyptorhynchus banksii graptogyne
Glossy Black Cockatoo (Kangaroo Island subspecies)	Calyptorhynchus lathami halmaturinus
	CASUARIIDAE
Kangaroo Island Emu	Dromaius novaehollandiae baudinianus
	CHARADRIIDAE
Lesser Sand Plover	Charadrius mongolus all subspecies
	CINCLOSOMATIDAE
Spotted Quailthrush (Mount Lofty Ranges subspecies)	Cinclosoma punctatum anachoreta

Cinclosoma punctatum punctatum

Spotted Quailthrush (south east subspecies)

Northern Royal Albatross Sooty Albatross Indian Yellow-nosed Albatross Atlantic Yellow-nosed Albatross

Little Tern Fairy Tern

Spinifexbird

Gawler Ranges Short-tailed Grasswren Southern Emuwren (Mount Lofty Ranges) Southern Emuwren (southern Eyre Peninsula) Mallee Emuwren

Regent Honeyeater Yellow Chat Black-eared Miner

Satin Flycatcher

Olive Whistler

Eastern Osprey

Plains-wanderer

King Quail

Species

DIOMEDEIDAE Diomedea sanfordi Phoebetria fusca Thalassarche carteri Thalassarche chlororhynchos

LARIDAE Sternula albifrons sinensis Sternula nereis nereis

LOCUSTELLIDAE Poodytes carteri

MALURIDAE Amytornis merrotsyi pedleri Stipiturus malachurus intermedius Stipiturus malachurus parimeda Stipiturus mallee

MELIPHAGIDAE Anthochaera phrygia Epthianura crocea crocea Manorina flavigula melanotis

MONARCHIDAE Myiagra cyanoleuca

PACHYCEPHALIDAE Pachycephala olivacea hesperus

PANDIONIDAE Pandion haliaetus cristatus

PEDIONOMIDAE Pedionomus torquatus

PHASIANIDAE Excalfactoria chinensis australis

Common name	Species
	POMATOSTOMIDAE
Grey-crowned Babbler (South East)	Pomatostomus temporalis temporalis
	PSITTACULIDAE
Swift Parrot	Lathamus discolor
Orange-bellied Parrot	Neophema chrysogaster
Little Lorikeet	Parvipsitta pusilla
Night Parrot	Pezoporus occidentalis
Eastern Ground Parrot	Pezoporus wallicus wallicus
	PSOPHODIDAE
White-bellied Whipbird (eastern subspecies)	Psophodes leucogaster leucogaster
white-benned whilpoind (eastern subspecies)	T sophoues reacogusier reacogusier
	PTILONORHYNCHIDAE
Spotted Bowerbird	Chlamydera maculata
Association Delinted anima	ROSTRATULIDAE
Australian Painted-snipe	Rostratula australis
	SCOLOPACIDAE
Red Knot	Calidris canutus rogersi
Curlew Sandpiper	Calidris ferruginea
Great Knot	Calidris tenuirostris
Far Eastern Curlew	Numenius madagascariensis
	STRIGIDAE
Powerful Owl	Ninox strenua
	TYTONIDAE
Australian Masked Owl	Tyto novaehollandiae novaehollandiae
Reptiles	
	CHELONIIDAE
Loggerhead Turtle	Caretta caretta
	PYGOPODIDAE
Eared Worm-lizard	Aprasia aurita
Striped Legless Lizard	Delma impar
r	······································

Pygmy Bluetongue

Common name	Species
	SCINCIDAE
Salamander Skink	Anepyschetosia maccoyi
Cunningham's Skink	Egernia cunninghami
Tjakura	Liopholis kintorei
Black-lined Desert Skink	Liopholis slateri
Swamp Skink	Lissolepis coventryi

Tiliqua adelaidensis

(2) Schedule 7, Part 2, table—delete the table and substitute:

Common Name	Species
	ACANTHACEAE
	Xerothamnella parvifolia
	AMARANTHACEAE
Narrow-leaf Yellow-tails	Ptilotus angustifolius
Lamb's Tails	Ptilotus semilanatus
	ASPLENIACEAE
Mother Spleenwort	Asplenium bulbiferum ssp. gracillimum
	BLECHNACEAE
Lance Water-fern	Blechnum chambersii
Small Rasp-fern	Blechnum rupestre
	CARYOPHYLLACEAE
Tufted Knawel	Scleranthus diander
Tuneu Knawei	Scieraninas alanaer
	CASUARINACEAE
Mount Compass Oak-bush	Allocasuarina robusta
	CHENOPODIACEAE
Coral Saltbush	Atriplex papillata
Black Cotton-bush	Maireana decalvans
Five-wing Bonefruit	Osteocarpum pentapterum
	COMPOSITAE
Series Francisco	COMPOSITAE
Spiny Everlasting	Acanthocladium dockeri

Common Name	Species
Tall Daisy	Brachyscome diversifolia
Corunna Daisy	Brachyscome muelleri
Milky Beauty-heads	Calocephalus lacteus
	Cassinia tegulata
Pale Everlasting	Coronidium gunnianum
Sand Ixodia	Ixodia achillaeoides ssp. arenicola
Lanky Buttons	Leptorhynchos elongatus
Arckaringa Daisy	Olearia arckaringensis
Moth Daisy-bush	Olearia erubescens
Sticky Daisy-bush	Olearia glutinosa
Small-flower Daisy-bush	Olearia microdisca
Clustered Daisy-bush	Olearia suffruticosa
	Pycnosorus chrysanthes
Chamomile Everlasting	Rhodanthe anthemoides
Behr's Groundsel	Senecio behrianus
	Senecio helichrysoides
Superb Groundsel	Senecio megaglossus
	CRASSULACEAE
Sieber's Crassula	Crassula sieberiana
	CRUCIFERAE
Winged Peppercress	Lepidium monoplocoides
Erect Peppercress	Lepidium pseudopapillosum
	CYPERACEAE
Bristle-rush	Chorizandra australis
Leafy Flat-sedge	Cyperus lucidus
Button Grass	Gymnoschoenus sphaerocephalus
Needle Bog-rush	Tricostularia pauciflora
	DENNSTAEDTIACEAE
Lacy Ground-fern	Dennstaedtia davallioides
Bat's-wing Fern	Histiopteris incisa
	DICKSONIACEAE
Soft Tree-fern	Dicksonia antarctica

Common Name	Species
	DILLENIACEAE
	Hibbertia sessiliflora
	Hibbertia tenuis
	DRYOPTERIDACEAE
Shiny Shield-fern	Lastreopsis acuminata
Mother Shield-fern	Polystichum proliferum
	ERIOCAULACEAE
Salt Pipewort	Eriocaulon carsonii ssp. carsonii
	EUPHORBIACEAE
Kangaroo Island Turpentine Bush	Beyeria subtecta
	GENTIANACEAE
Cleland's Gentian	Gentianella clelandii
	GOODENIACEAE
Aldinga Dampiera	Dampiera lanceolata var. intermedia
Lanky Goodenia	Goodenia elongata
Creeping Fanflower	Scaevola hookeri
	GRAMINEAE
Fine-head Spear-grass	Austrostipa oligostachya
Lake Millet	Echinochloa lacunaria
Spalding Blown-grass	Lachnagrostis limitanea
	GYROSTEMONACEAE
Slender Bell-fruit	Codonocarpus pyramidalis
	HALORAGACEAE
Prickly Raspwort	Haloragis eyreana
Clustered Milfoil	Myriophyllum glomeratum
	JUNCACEAE
	Juncus prismatocarpus
	LABIATAE
Monarto Mintbush	Prostanthera eurybioides

Species

LEGUMINOSAE

Teucrium grandiusculum ssp. pilosum

Spidery Wattle Chalky Wattle Jumping-jack Wattle Broom Wattle Hairy-pod Wattle Fat-leaf Wattle Senna Wattle Spiller's Wattle Three-nerve Wattle Whibley's Wattle Sword Bossiaea Mountain Scurf-pea Disjunct Bitter-pea Grey Parrot-pea Beyeria Bush-pea Silky Swainson-pea

Swamp Flax-lily Late-flowered Flax-lily Many-flower Mat-rush

Lagoon Nancy

One-flower Nancy Pygmy Yacca

Bog Clubmoss Bushy Clubmoss

Spafford's Square-fruit Mallee Mount Compass Swamp Gum Western Swamp-paperbark Acacia araneosa Acacia cretacea Acacia enterocarpa Acacia genistifolia Acacia glandulicarpa Acacia pinguifolia Acacia praemorsa Acacia spilleriana Acacia trineura Acacia whibleyana Bossiaea peninsularis Cullen microcephalum Daviesia sejugata Dillwynia cinerascens Pultenaea insularis Swainsona sericea

LILIACEAE Dianella callicarpa Dianella tarda Lomandra multiflora ssp. multiflora Thysanotus nudicaulis Wurmbea dioica ssp. lacunaria Wurmbea sinora Wurmbea uniflora

Xanthorrhoea minor ssp. lutea

LYCOPODIACEAE Lycopodiella serpentina Lycopodium deuterodensum

MYRTACEAE Eucalyptus calycogona ssp. spaffordii Eucalyptus paludicola Melaleuca cuticularis

2	63	7
J	05	1

NJADACEAEWater NymphNajas tenuifoliaAustral MoonwortOPHIOGLOSSACEAEAustral MoonwortOPHIOGLOSSACEAESustral MoonwortCaladenia argocallaWhite Beauty Spider-orchidCaladenia argocallaPink-lip Spider-orchidCaladenia calorataColoured Spider-orchidCaladenia colorataColoured Spider-orchidCaladenia conferaBlack-tongue CaladeniaCaladenia conferaBlack-tongue CaladeniaCaladenia conferaBlack-tongue CaladeniaCaladenia conferaBlack-tongue CaladeniaCaladenia conferaBrack-tongue CaladeniaCaladenia conferaBlack-tongue CaladeniaCaladenia conferaBrack-tongue CaladeniaCaladenia fulvaBrack-tongue CaladeniaCaladenia fulvaBrack-tongue CaladeniaCaladenia fulvaBrack-tongue CaladeniaCaladenia gladiolataBrack-tongue CaladeniaCaladenia macroclaviaBrack-tongue CaladeniaCaladenia macroclaviaBrack-tongue CaladeniaCaladenia macroclaviaBrack-tongue CaladeniaCaladenia macroclaviaBrack-tongue CaladeniaCaladenia norataBrage-tub Spider-orchidCaladenia orataLarge-club Spider-orchidCaladenia reginas (R. Bates 308) Caladenia sp. Homarso South (H. Goldsack 163 AD9710860SA)Spider-orchidCaladenia vantoclavianBrans Spider-orchidCaladenia vantoclavianBrans Spider-orchidCaladenia vantoclavianGrampians Spider-orchidCaladenia vantoclavianGrampians Spi	Common Name	Species
Austral MoonwortOPHIOGLOSSACEAEAustral MoonwortBotrychium australePink-lip Spider-orchidCaladenia argocallaPink-lip Spider-orchidCaladenia behriiLimestone Spider-orchidCaladenia calcicolaPlain-lip Spider-orchidCaladenia calcicolaPlain-lip Spider-orchidCaladenia calcicolaPlain-lip Spider-orchidCaladenia calcicolaColoured Spider-orchidCaladenia colorataColoured Spider-orchidCaladenia congestaBack-tongue CaladeniaCaladenia congestaBordertown Spider-orchidCaladenia intra CongestaBordertown Spider-orchidCaladenia gladiolataGreen-comb Spider-orchidCaladenia intutaBayonet Spider-orchidCaladenia intutaLarge-club Spider-orchidCaladenia intutaLarge-club Spider-orchidCaladenia macroclaviaMusky CaladeniaCaladenia macroclaviaMusky CaladeniaCaladenia ornataKangaroo Island Spider-orchidCaladenia ornataLithe Dip Spider-orchidCaladenia ornataKangaroo Island Spider-orchidCaladenia ornataKangaroo Island Spider-orchidCaladenia ovataLithe Dip Spider-orchidCaladenia valiaGreaming Spider-orchidCaladenia valiaGrampians Spider-orchidCaladenia valiaGrampians Spider-orchidCaladenia valiaGrampians Spider-orchidCaladenia valiaGrampians Spider-orchidCaladenia valiaGrampians Spider-orchidCaladenia valiaGrampians Spider-orchid<		NAJADACEAE
Austral MoonwortBotrychium australeORCHIDACEAEWhite Beauty Spider-orchidCaladenia argocallaPink-lip Spider-orchidCaladenia calcicolaLimestone Spider-orchidCaladenia calcicolaPini-lip Spider-orchidCaladenia colorataColoured Spider-orchidCaladenia colorataColoured Spider-orchidCaladenia confertaBlack-tongue CaladeniaCaladenia congestaBordertown Spider-orchidCaladenia congestaBordertown Spider-orchidCaladenia antuciformisGreen-comb Spider-orchidCaladenia antucaBayonet Spider-orchidCaladenia antucaGangeri Spider-orchidCaladenia anoschataLarge-club Spider-orchidCaladenia ovataMusky CaladeniaCaladenia ovataLittle Dip Spider-orchidCaladenia ovataKangaroo Island Spider-orchidCaladenia voltaStiff White Spider-orchidCaladenia voltaKangaroo Island Spider-orchidCaladenia voltaLittle Dip Spider-orchidCaladenia voltaSpider-orchidCaladenia voltaKangaroo Island Spider-orchidCaladenia voltaSpider-orchidCaladenia voltaSpider-orchidCaladenia voltaSpider-orchidCaladenia voltaSpider-orchidCaladenia voltaSpider-orchidCaladenia voltaSpider-orchidCaladenia voltaSpider-orchidCaladenia voltaColouck's Spider-orchidCaladenia voltackiorumGrampians Spider-orchidCaladenia voltockiorumGra	Water Nymph	Najas tenuifolia
ORCHIDACEAEWhite Beauty Spider-orchidCaladenia argocallaPink-lip Spider-orchidCaladenia calcicolaPinih-lip Spider-orchidCaladenia calcicolaPinin-lip Spider-orchidCaladenia calorigeraColoured Spider-orchidCaladenia colorataCoast Spider-orchidCaladenia confertaBlack-tongue CaladeniaCaladenia congestaBordertown Spider-orchidCaladenia congestaBordertown Spider-orchidCaladenia congestaBordertown Spider-orchidCaladenia congestaBordertown Spider-orchidCaladenia gladiolataCarage-club Spider-orchidCaladenia ancorclaviaMusky CaladeniaCaladenia macroclaviaMusky CaladeniaCaladenia ovataLittle Dip Spider-orchidCaladenia ovataKangaroo Island Spider-orchidCaladenia vartaKangaroo Island Spider-orchidCaladenia inchardsiorumKiff White Spider-orchidCaladenia vartaKangaroo Island Spider-orchidCaladenia sovataLittle Dip Spider-orchidCaladenia sovataKangaroo Island Spider-orchidCaladenia sovataColadenia spider-orchidCaladenia sovataKangaroo Island Spider-orchidCaladenia vartaGradenia richardsiorumCaladenia sovataKangaroo Island Spider-orchidCaladenia vartaKangaroo Island Spider-orchidCaladenia vartiaGradenia spider-orchidCaladenia vartaGradenia vartaCaladenia vartaColouter Spider-orchidCaladenia vartaGradenia sovataCaladen		OPHIOGLOSSACEAE
White Beauty Spider-orchidCaladenia argocallaPink-lip Spider-orchidCaladenia behriiLimestone Spider-orchidCaladenia calcicolaPlain-lip Spider-orchidCaladenia calvigeraColoured Spider-orchidCaladenia colorataCoast Spider-orchidCaladenia confertaBlack-tongue CaladeniaCaladenia confertaBordertown Spider-orchidCaladenia cruciformisGreen-comb Spider-orchidCaladenia cruciformisGreen-comb Spider-orchidCaladenia dilatataBayonet Spider-orchidCaladenia gladiolataBayonet Spider-orchidCaladenia intutaGhost Spider-orchidCaladenia moschataCaladeniaCaladenia moschataCaladeniaCaladenia ornataKangaroo Island Spider-orchidCaladenia ornataKangaroo Island Spider-orchidCaladenia ornataKangaroo Island Spider-orchidCaladenia ornataKangaroo Island Spider-orchidCaladenia rothardsiorumStiff White Spider-orchidCaladenia rothardsiorumKangaroo Island Spider-orchidCaladenia rothardsiorumStiff White Spider-orchidCaladenia sp. Monarto South (H.Goldsack 163 AD9770805A)Robust Spider-orchidCaladenia vanitochilaGrampians Spider-orchidCaladenia vanitochilaGrampians Spider-orchidCaladenia vanitochilaGrampians Spider-orchidCaladenia vanitochilaGrampians Spider-orchidCaladenia vanitochilaGrampians Spider-orchidCaladenia vanitochilaGrampians Spider-orchidCaladenia vanitochila<	Austral Moonwort	Botrychium australe
Pink-lip Spider-orchidCaladenia behriiLimestone Spider-orchidCaladenia calcicolaPlain-lip Spider-orchidCaladenia calcicolaColoured Spider-orchidCaladenia colorataCoast Spider-orchidCaladenia confertaBlack-tongue CaladeniaCaladenia congestaBordertown Spider-orchidCaladenia cruciformisGreen-comb Spider-orchidCaladenia cruciformisGreen-comb Spider-orchidCaladenia fulvaBayonet Spider-orchidCaladenia gladiolataGreen-comb Spider-orchidCaladenia intutaLarge-club Spider-orchidCaladenia macroclaviaMusky CaladeniaCaladenia moschataCaladenia ornataCaladenia ornataKangaroo Island Spider-orchidCaladenia rigidaStiff White Spider-orchidCaladenia rigidaSpider-orchidCaladenia rigidaStiff White Spider-orchidCaladenia rigidaSpider-orchidCaladenia sp. Finniss (R.Bates 308)Cilif White Spider-orchidCaladenia versicolorSpider-orchidCaladenia versicolorStiff White Spider-orchidCaladenia versicolorSpider-orchidCaladenia versicolorSpider-orchidCaladenia versicolorSpider-orchidCaladenia versicolorSpider-orchidCaladenia vanthochilaGrampians Spider-orchidCaladenia vanthochilaGrampians Spider-orchidCaladenia versicolorYellow-lip Spider-orchidCaladenia versicolorSpider-orchidCaladenia vanthochilaGrampians Spider-orchidCala		ORCHIDACEAE
Linestone Spider-orchidCaladenia calcicolaPlain-lip Spider-orchidCaladenia clavigeraColoured Spider-orchidCaladenia colorataCoast Spider-orchidCaladenia confertaBlack-tongue CaladeniaCaladenia congestaBordertown Spider-orchidCaladenia cruciformisGreen-comb Spider-orchidCaladenia dilatataGreen-comb Spider-orchidCaladenia gladiolataGreen-comb Spider-orchidCaladenia gladiolataGreen-comb Spider-orchidCaladenia nutaGrage-chub Spider-orchidCaladenia intutaLarge-chub Spider-orchidCaladenia macroclaviaMusky CaladeniaCaladenia noschataCaladenia ornataCaladenia ornataKangaroo Island Spider-orchidCaladenia ornataKiff White Spider-orchidCaladenia sp. Finniss (R.Bates 308)Stiff White Spider-orchidCaladenia volacosoln (H.Goldsack 163 AD97708605A)Robust Spider-orchidCaladenia volacockiorumStiff White Spider-orchidCaladenia volacosoln (H.Goldsack 163 AD97708605A)Robust Spider-orchidCaladenia versicolorGrampians Spider-orchidCaladenia versicolorYellow-lip Spider-orchidCaladenia vanthochilaGrampians Spider-orchidCaladenia versicolorYellow-lip Spider-orchidCaladenia versicolorYellow-lip Spider-orchidCaladenia vanthochilaGrampians Spider-orchidCaladenia vanthochilaGrampians Spider-orchidCaladenia vanthochilaGrampians Spider-orchidCaladenia vanthochilaGranpian Spider	White Beauty Spider-orchid	Caladenia argocalla
Plain-lip Spider-orchidCaladenia clavigeraColoured Spider-orchidCaladenia colorataCoast Spider-orchidCaladenia confertaBlack-tongue CaladeniaCaladenia congestaBordertown Spider-orchidCaladenia cruciformisGreen-comb Spider-orchidCaladenia fulvaBayonet Spider-orchidCaladenia gladiolataGreen-corchidCaladenia fulvaBayonet Spider-orchidCaladenia fulvaGaldenia Spider-orchidCaladenia ntutaCarge-club Spider-orchidCaladenia macroclaviaMusky CaladeniaCaladenia ornataKangaroo Island Spider-orchidCaladenia rigidaStiff White Spider-orchidCaladenia rigidaStiff White Spider-orchidCaladenia rigidaStiff White Spider-orchidCaladenia sp. Monarto South (H.Goldsack 163 SD97708605A)Robust Spider-orchidCaladenia validaGrampians Spider-orchidCaladenia valitochilaGrampians Spider-orchidCaladenia valitochila <t< td=""><td>Pink-lip Spider-orchid</td><td>Caladenia behrii</td></t<>	Pink-lip Spider-orchid	Caladenia behrii
Coloured Spider-orchidCaladenia colorataCoast Spider-orchidCaladenia confertaBlack-tongue CaladeniaCaladenia congestaBordertown Spider-orchidCaladenia cruciformisGreen-comb Spider-orchidCaladenia dilatata Caladenia fulvaBayonet Spider-orchidCaladenia gladiolataGhost Spider-orchidCaladenia nutuaLarge-club Spider-orchidCaladenia moschata Caladenia ornataMusky CaladeniaCaladenia ornataKangaroo Island Spider-orchidCaladenia rigidaLittle Dip Spider-orchidCaladenia rigidaStiff White Spider-orchidCaladenia rigidaStiff White Spider-orchidCaladenia sp. finniss (R.Bates 308) Caladenia sp. Monarto South (H.Goldsack 163 AD97708605A)Robust Spider-orchidCaladenia validaGrampians Spider-orchidCaladenia valitochilaGrampians Spider-orchidCaladenia valitochilaGrampians Spider-orchidCalade	Limestone Spider-orchid	Caladenia calcicola
Coast Spider-orchidCaladenia confertaBlack-tongue CaladeniaCaladenia congestaBordertown Spider-orchidCaladenia cruciformisGreen-comb Spider-orchidCaladenia dilatataBayonet Spider-orchidCaladenia gladiolataGhost Spider-orchidCaladenia intutaGhost Spider-orchidCaladenia macroclaviaMusky CaladeniaCaladenia macroclaviaMusky CaladeniaCaladenia ornataKangaroo Island Spider-orchidCaladenia rotharaKift White Spider-orchidCaladenia rotharaKift White Spider-orchidCaladenia rotharaKift White Spider-orchidCaladenia rotharaStift White Spider-orchidCaladenia rotharaKangaroo Island Spider-orchidCaladenia rotharaKift White Spider-orchidCaladenia rotharaStift White Spider-orchidCaladenia sp. Monarto South (H.Goldsack 163 AD9708605A)Sprometos Spider-orchidCaladenia valiaGrampians Spider-orchidCaladenia valia<	Plain-lip Spider-orchid	Caladenia clavigera
Black-tongue CaladeniaCaladenia congestaBordertown Spider-orchidCaladenia cruciformisGreen-comb Spider-orchidCaladenia dilatata Caladenia fulvaBayonet Spider-orchidCaladenia gladiolataGhost Spider-orchidCaladenia intutaGhost Spider-orchidCaladenia macroclaviaMusky CaladeniaCaladenia moschata Caladenia ornataKangaroo Island Spider-orchidCaladenia rortadKift White Spider-orchidCaladenia rortadKift White Spider-orchidCaladenia rortadKift White Spider-orchidCaladenia sp. Finniss (R.Bates 308) Caladenia sp. Monaro South (H.Goldsack 163 AD97708605A)Stift White Spider-orchidCaladenia valiaGrampians Spider-orchidCaladenia valia	Coloured Spider-orchid	Caladenia colorata
Bordertown Spider-orchidCaladenia cruciformisGreen-comb Spider-orchidCaladenia dilatata Caladenia fulvaBayonet Spider-orchidCaladenia gladiolataGhost Spider-orchidCaladenia nutuaLarge-club Spider-orchidCaladenia macroclaviaMusky CaladeniaCaladenia macroclaviaMusky CaladeniaCaladenia moschata Caladenia ornataKangaroo Island Spider-orchidCaladenia ornataKangaroo Island Spider-orchidCaladenia ornataStiff White Spider-orchidCaladenia rigidaStiff White Spider-orchidCaladenia rigidaSpider-orchidCaladenia sp. Finniss (R.Bates 308) Caladenia sp. Monarto South (H.Goldsack 163 AD97708605A)Robust Spider-orchidCaladenia validaGrampians Spider-orchidCaladenia validaGrampians Spider-orchidCaladenia validaYollow-lip Spider-orchidCaladenia validaGrampians Spider-orchidCaladenia validaGrampians Spider-orchidCaladenia validaYollow-lip Spider-orchidCaladenia validaGrampians Spider-orchidCaladenia valida<	Coast Spider-orchid	Caladenia conferta
Green-comb Spider-orchidCaladenia dilatata Caladenia fulvaBayonet Spider-orchidCaladenia gladiolataGhost Spider-orchidCaladenia nutuaLarge-club Spider-orchidCaladenia macroclaviaMusky CaladeniaCaladenia macroclaviaMusky CaladeniaCaladenia moschata Caladenia ornataKangaroo Island Spider-orchidCaladenia ovataLittle Dip Spider-orchidCaladenia rigidaStiff White Spider-orchidCaladenia rigidaStiff White Spider-orchidCaladenia sp. Finniss (R.Bates 308) Caladenia sp. Monarto South (H.Goldsack 163 AD97708605A)Robust Spider-orchidCaladenia validaGrampians Spider-orchidCaladenia validaGrampians Spider-orchidCaladenia validaYollow-lip Spider-orchidCaladenia validaGreen Bird-orchidCaladenia valinoleucaCopper Beard-orchidCaladenia xanthochilaGreen Bird-orchidCaladenia sp. finnis CornutaDinty Bird-orchidCaladenia validaGreen Bird-orchidCaladenia valinoleucaCorpha Beard-orchidCaladenia valinoleucaGreen Bird-orchidCaladenia valinoleucaGreen Bird-orchidChiloglottis cornutaDinty Bird-orchidCalorhilus cupreusGreen Bird-orchidCorybas dentatusStim Shird-orchidCorybas dentatusStim Shird-orchidCorybas dentatusCorpha Helmet-orchidCorybas fordhamii	Black-tongue Caladenia	Caladenia congesta
ACaladenia fulvaBayonet Spider-orchidCaladenia gladiolataGhost Spider-orchidCaladenia intutaLarge-club Spider-orchidCaladenia moschataMusky CaladeniaCaladenia ovataMusky CaladeniaCaladenia ovataKangaroo Island Spider-orchidCaladenia richardsiorumKangaroo Island Spider-orchidCaladenia richardsiorumStiff White Spider-orchidCaladenia richardsiorumStiff White Spider-orchidCaladenia sp. Finniss (R.Bates 308)Stiff White Spider-orchidCaladenia sp. Monarto South (H.Goldsack 163 AD97708605A)Robust Spider-orchidCaladenia vantalaGrampians Spider-orchidCaladenia vantalocuraYolocock's Spider-orchidCaladenia vantalocuraGrampians Spider-orchidCaladenia vanthochilaFinders Ranges White CaladeniaCaladenia xanthochilaFinders Ranges White CaladeniaCaladenia sunthochilaGreen Bird-orchidChiloglottis cornutaGreen Bird-orchidChiloglottis trapeziformisGreen Bird-orchidChiloglottis trapeziformisSump Helmet-orchidCorybas dentatus	Bordertown Spider-orchid	Caladenia cruciformis
Bayonet Spider-orchidCaladenia gladiolataGhost Spider-orchidCaladenia intutaLarge-club Spider-orchidCaladenia macroclaviaMusky CaladeniaCaladenia macroclaviaMusky CaladeniaCaladenia moschataKangaroo Island Spider-orchidCaladenia ovataLittle Dip Spider-orchidCaladenia richardsiorumStiff White Spider-orchidCaladenia rigidaFinniss Spider-orchidCaladenia sp. Finniss (R.Bates 308)Finniss Spider-orchidCaladenia sp. Monarto South (H.Goldsack 163 AD97708605A)Robust Spider-orchidCaladenia validaGrampians Spider-orchidCaladenia validaGrampians Spider-orchidCaladenia validaYellow-lip Spider-orchidCaladenia xulhochilaFinders Ranges White CaladeniaCaladenia xuthochilaFinders Ranges White CaladeniaCaladenia xutholeucaGreen Bird-orchidCalochilus cupreusGreen Bird-orchidChiloglottis cornutaSump Helmet-orchidCorybas dentatusSwamp Helmet-orchidCorybas fordhamii	Green-comb Spider-orchid	Caladenia dilatata
Ghost Spider-orchidCaladenia intutaLarge-club Spider-orchidCaladenia macroclaviaMusky CaladeniaCaladenia moschataMusky CaladeniaCaladenia ornataKangaroo Island Spider-orchidCaladenia ovataLittle Dip Spider-orchidCaladenia richardsiorumStiff White Spider-orchidCaladenia sp. finniss (R.Bates 308)Finniss Spider-orchidCaladenia validaFonsy Spider-orchidCaladenia validaFinniss Spider-orchidCaladenia validaGrampians Spider-orchidCaladenia validaGrampians Spider-orchidCaladenia vanthochilaYellow-lip Spider-orchidCaladenia xanthochilaFinders Ranges White CaladeniaCaladenia xanthochilaFinders Ranges White CaladeniaCaladenia sp. finnissGreen Bird-orchidCaladenia corrutaCopper Beard-orchidCaladenia xanthochilaFinders Ranges White CaladeniaCaladenia xanthochilaFinders Ranges White CaladeniaCaladenia sonthochilaFinders Ranges White CaladeniaCaladenia xanthochilaCopper Beard-orchidCaladenia xanthochilaFinders Ranges White CaladeniaCaladenia sonthochilaFinders Ranges White CaladeniaCaladenia sonthochilaFinders Ranges White CaladeniaCaladenia xanthochilaCopper Beard-orchidCaladenia sonthochilaCorbed Helmet-orchidCorybas dentatusSonther Chilog Dittis trapeziformisCantatasConter Helmet-orchidCorybas forthanmiCorbes Kanges White CaladeniaCorybas forthanmi <td></td> <td>Caladenia fulva</td>		Caladenia fulva
Large-club Spider-orchidCaladenia macroclaviaMusky CaladeniaCaladenia macroclaviaMusky CaladeniaCaladenia ornataKangaroo Island Spider-orchidCaladenia ovataLittle Dip Spider-orchidCaladenia richardsiorumStiff White Spider-orchidCaladenia rigidaFinniss Spider-orchidCaladenia sp. Finniss (R.Bates 308)Finniss Spider-orchidCaladenia sp. Monarto South (H.Goldsack 163 AD97708605A)Robust Spider-orchidCaladenia validaGrampians Spider-orchidCaladenia validaGrampians Spider-orchidCaladenia validaYellow-lip Spider-orchidCaladenia vanthochilaFlinders Ranges White CaladeniaCaladenia xanthochilaFlinders Ranges White CaladeniaCaladenia sumthochilaGreen Bird-orchidCaladenia sumthochilaDainty Bird-orchidChiloglottis cornutaCothed Helmet-orchidCorybas dentatusSwamp Helmet-orchidCorybas fordhamii	Bayonet Spider-orchid	Caladenia gladiolata
Musky CaladeniaCaladenia moschata Caladenia ornataKangaroo Island Spider-orchidCaladenia ovataLittle Dip Spider-orchidCaladenia richardsiorumStiff White Spider-orchidCaladenia rigidaFinniss Spider-orchidCaladenia sp. Finniss (R.Bates 308)Finniss Spider-orchidCaladenia sp. Monarto South (H.Goldsack 163 AD97708605A)Robust Spider-orchidCaladenia validaGrampians Spider-orchidCaladenia validaYoolcock's Spider-orchidCaladenia validaYoolgock's Spider-orchidCaladenia validaGrampians Spider-orchidCaladenia validaYoolgock's Spider-orchidCaladenia validaYoolgock's Spider-orchidCaladenia validaYoolgock's Spider-orchidCaladenia validaGrampians Spider-orchidCaladenia validaYoolgock's	Ghost Spider-orchid	Caladenia intuta
Angaroo Island Spider-orchidCaladenia ornataKangaroo Island Spider-orchidCaladenia ovataLittle Dip Spider-orchidCaladenia richardsiorumStiff White Spider-orchidCaladenia rigidaFinniss Spider-orchidCaladenia sp. Finniss (R.Bates 308)Robust Spider-orchidCaladenia validaRobust Spider-orchidCaladenia validaMolocck's Spider-orchidCaladenia versicolorYoolcock's Spider-orchidCaladenia versicolorYoolcock's Spider-orchidCaladenia vanthochilaYoolper Beard-orchidCaladenia xantholeucaGreen Bird-orchidCalochilus cupreusGreen Bird-orchidChiloglottis trapeziformisDainty Bird-orchidCorybas dentatusYoolcochi Helmet-orchidCorybas forthaniiCorybas forthiCorybas forthiYoolcochi Helmet-orchidCorybas forthiYoolcochi Helmet-orchidCorybas forthiYoolcochi Helmet-orchidCorybas forthiYoolcochi Helmet-orchidCorybas forthiYoolcochi Helmet-orchiCorybas forthiYoolcochi Helmet-orchiCorybas forthiYoolcochi Helmet-orchiYoolcochi Helmet-orchi <td>Large-club Spider-orchid</td> <td>Caladenia macroclavia</td>	Large-club Spider-orchid	Caladenia macroclavia
Kangaroo Island Spider-orchidCaladenia ovataLittle Dip Spider-orchidCaladenia richardsiorumStiff White Spider-orchidCaladenia rigidaFinniss Spider-orchidCaladenia sp. Finniss (R.Bates 308)Robust Spider-orchidCaladenia versicolorRobust Spider-orchidCaladenia versicolorGrampians Spider-orchidCaladenia versicolorYoolcock's Spider-orchidCaladenia versicolorYellow-lip Spider-orchidCaladenia versicolorYenger Beard-orchidCaladenia versicolorYenger Beard-orchidCaladenia versicolorYenger Beard-orchidCalochilus cupreusYenger Beard-orchidChiloglottis trapeziformisYenger Beard-orchidCorybas dentatusYenger Beard-orchidCorybas dentatus <t< td=""><td>Musky Caladenia</td><td>Caladenia moschata</td></t<>	Musky Caladenia	Caladenia moschata
Little Dip Spider-orchidCaladenia richardsiorumStiff White Spider-orchidCaladenia rigidaFinniss Spider-orchidCaladenia sp. Finniss (R.Bates 308)Caladenia sp. Monarto South (H.Goldsack 163 AD97708605A)Caladenia validaRobust Spider-orchidCaladenia validaGrampians Spider-orchidCaladenia versicolorWoolcock's Spider-orchidCaladenia voolcockiorumYellow-lip Spider-orchidCaladenia xanthochilaFlinders Ranges White CaladeniaCaladenia xantholeucaCopper Beard-orchidCalochilus cupreusGreen Bird-orchidChiloglottis cornutaDainty Bird-orchidCorybas dentatusSwamp Helmet-orchidCorybas fordhamii		Caladenia ornata
Stiff White Spider-orchidCaladenia rigidaFinniss Spider-orchidCaladenia sp. Finniss (R.Bates 308)Caladenia sp. Monarto South (H.Goldsack 163 AD97708605A)Robust Spider-orchidCaladenia validaGrampians Spider-orchidCaladenia versicolorWoolcock's Spider-orchidCaladenia voolcockiorumYellow-lip Spider-orchidCaladenia xanthochilaFinders Ranges White CaladeniaCaladenia xantholeucaGreen Bird-orchidCalochilus cupreusGreen Bird-orchidChiloglottis cornutaToothed Helmet-orchidCorybas dentatusSwamp Helmet-orchidCorybas fordhamii	Kangaroo Island Spider-orchid	Caladenia ovata
Finniss Spider-orchidCaladenia sp. Finniss (R.Bates 308) Caladenia sp. Monarto South (H.Goldsack 163 AD97708605A)Robust Spider-orchidCaladenia validaGrampians Spider-orchidCaladenia versicolorWoolcock's Spider-orchidCaladenia woolcockiorumYellow-lip Spider-orchidCaladenia xanthochilaFinders Ranges White CaladeniaCaladenia xantholeucaGreen Bird-orchidCalochilus cupreusGreen Bird-orchidChiloglottis cornutaDainty Bird-orchidCorybas dentatusSwamp Helmet-orchidCorybas fordhamii	Little Dip Spider-orchid	Caladenia richardsiorum
Robust Spider-orchidCaladenia sp. Monarto South (H.Goldsack 163 AD97708605A)Robust Spider-orchidCaladenia validaGrampians Spider-orchidCaladenia versicolorWoolcock's Spider-orchidCaladenia woolcockiorumYellow-lip Spider-orchidCaladenia xanthochilaFlinders Ranges White CaladeniaCaladenia xantholeucaCopper Beard-orchidCalochilus cupreusGreen Bird-orchidChiloglottis cornutaDainty Bird-orchidChiloglottis trapeziformisToothed Helmet-orchidCorybas dentatusSwamp Helmet-orchidCorybas fordhamii	Stiff White Spider-orchid	Caladenia rigida
AD97708605A)Robust Spider-orchidCaladenia validaGrampians Spider-orchidCaladenia versicolorWoolcock's Spider-orchidCaladenia woolcockiorumYellow-lip Spider-orchidCaladenia xanthochilaFlinders Ranges White CaladeniaCaladenia xantholeucaCopper Beard-orchidCalochilus cupreusGreen Bird-orchidChiloglottis cornutaDainty Bird-orchidChiloglottis trapeziformisToothed Helmet-orchidCorybas dentatusSwamp Helmet-orchidCorybas fordhamii	Finniss Spider-orchid	Caladenia sp. Finniss (R.Bates 308)
A constraintCaladenia versicolorGrampians Spider-orchidCaladenia versicolorWoolcock's Spider-orchidCaladenia woolcockiorumYellow-lip Spider-orchidCaladenia xanthochilaFlinders Ranges White CaladeniaCaladenia xantholeucaCopper Beard-orchidCalochilus cupreusGreen Bird-orchidChiloglottis cornutaDainty Bird-orchidChiloglottis trapeziformisToothed Helmet-orchidCorybas dentatusSwamp Helmet-orchidCorybas fordhamii		1
Woolcock's Spider-orchidCaladenia woolcockiorumYellow-lip Spider-orchidCaladenia xanthochilaFlinders Ranges White CaladeniaCaladenia xantholeucaCopper Beard-orchidCalochilus cupreusGreen Bird-orchidChiloglottis cornutaDainty Bird-orchidChiloglottis trapeziformisToothed Helmet-orchidCorybas dentatusSwamp Helmet-orchidCorybas fordhamii	Robust Spider-orchid	Caladenia valida
Yellow-lip Spider-orchidCaladenia xanthochilaFlinders Ranges White CaladeniaCaladenia xantholeucaCopper Beard-orchidCalochilus cupreusGreen Bird-orchidChiloglottis cornutaDainty Bird-orchidChiloglottis trapeziformisToothed Helmet-orchidCorybas dentatusSwamp Helmet-orchidCorybas fordhamii	Grampians Spider-orchid	Caladenia versicolor
Flinders Ranges White CaladeniaCaladenia xantholeucaCopper Beard-orchidCalochilus cupreusGreen Bird-orchidChiloglottis cornutaDainty Bird-orchidChiloglottis trapeziformisToothed Helmet-orchidCorybas dentatusSwamp Helmet-orchidCorybas fordhamii	Woolcock's Spider-orchid	Caladenia woolcockiorum
Copper Beard-orchidCalochilus cupreusGreen Bird-orchidChiloglottis cornutaDainty Bird-orchidChiloglottis trapeziformisToothed Helmet-orchidCorybas dentatusSwamp Helmet-orchidCorybas fordhamii	Yellow-lip Spider-orchid	Caladenia xanthochila
Green Bird-orchidChiloglottis cornutaDainty Bird-orchidChiloglottis trapeziformisToothed Helmet-orchidCorybas dentatusSwamp Helmet-orchidCorybas fordhamii	Flinders Ranges White Caladenia	Caladenia xantholeuca
Dainty Bird-orchidChiloglottis trapeziformisToothed Helmet-orchidCorybas dentatusSwamp Helmet-orchidCorybas fordhamii	Copper Beard-orchid	Calochilus cupreus
Toothed Helmet-orchidCorybas dentatusSwamp Helmet-orchidCorybas fordhamii	Green Bird-orchid	Chiloglottis cornuta
Swamp Helmet-orchid Corybas fordhamii	Dainty Bird-orchid	Chiloglottis trapeziformis
-	Toothed Helmet-orchid	Corybas dentatus
Dipodium punctatum	Swamp Helmet-orchid	Corybas fordhamii
		Dipodium punctatum

Common Name	Species
Short-leaf Donkey-orchid	Diuris brevifolia
	Diuris chryseopsis
Purple Donkey-orchid	Diuris punctata var. punctata
Swamp Parson's Bands	Eriochilus paludosus
Swamp Midge-orchid	Genoplesium ciliatum
Bearded Midge-orchid	Genoplesium morrisii
	Microtis eremaea
Black-beak Duck-orchid	Paracaleana disjuncta
West Coast Leek-orchid	Prasophyllum catenemum
Maroon Leek-orchid	Prasophyllum frenchii
Goldsack's Leek-orchid	Prasophyllum goldsackii
Lax Leek-orchid	Prasophyllum laxum
Coast Leek-orchid	Prasophyllum litorale
	Prasophyllum murfetii
Plum Leek-orchid	Prasophyllum pruinosum
	Prasophyllum rotundiflorum
	Prasophyllum sp. Enigma (R.Bates 2350)
	Prasophyllum sp. Waterholes (R.Bates 9037)
Dense Leek-orchid	Prasophyllum spicatum
Hindmarsh Valley Greenhood	Pterostylis bryophila
	Pterostylis chlorogramma
Trim Greenhood	Pterostylis concinna
Leafy Greenhood	Pterostylis cucullata ssp. cucullata
Leafy Greenhood	Pterostylis cucullata ssp. sylvicola
Lowly Greenhood	Pterostylis despectans
Bangham Rustyhood	Pterostylis ferruginea
Halbury Rustyhood	Pterostylis lepida
	Pterostylis lingua
Forked Greenhood	Pterostylis lustra
Large Rufous Greenhood	Pterostylis maxima
	Pterostylis melagramma
	Pterostylis parviflora
Two-bristle Greenhood	Pterostylis psammophila
Bristly Greenhood	Pterostylis setifera
	Pterostylis sp. Rock ledges (pl. 185, Bates & Weber 1990)
	Pterostylis sp. Triloba (pl. 191, Bates & Weber 1990)
Marsh Greenhood	Pterostylis uliginosa
Great Sun-orchid	Thelymitra aristata

Common Name	Species
Naked Sun-orchid	Thelymitra circumsepta
	Thelymitra cyanapicata
	Thelymitra cyanea
Metallic Sun-orchid	Thelymitra epipactoides
Blue Star Sun-orchid	Thelymitra hygrophila
Spotted Sun-orchid	Thelymitra ixioides
Mauve-tufted Sun-orchid	Thelymitra malvina
Spiral Sun-orchid	Thelymitra matthewsii
	OSMUNDACEAE
King Fern	Todea barbara
	PITTOSPORACEAE
	Billardiera sp. Yorke Peninsula (P.C.Heyligers 80164)
	PROTEACEAE
Dissected Holly-leaf Grevillea	Grevillea angustiloba ssp. wirregaensis
	PSILOTACEAE
Skeleton Fork-fern	Psilotum nudum
	RHAMNACEAE
MacGillivray Spyridium	Spyridium eriocephalum var. glabrisepalum
Woods Well Spyridium	Spyridium fontis-woodii
	RUBIACEAE
	Asperula sp. A (A.B.Cashmore September 1933)
Maori Bedstraw	Galium propinquum
Matted Nertera	Nertera granadensis
	RUTACEAE
De Mole River Correa	Correa calycina var. halmaturorum
Kangaroo Island Phebalium	Leionema equestre
Glandular Phebalium	Phebalium glandulosum ssp. macrocalyx
Scaly Phebalium	Phebalium squamulosum ssp. squamulosum
	SANTALACEAE

Leptomeria preissiana

Common Name	Species
	SAPINDACEAE
	Dodonaea subglandulifera
	SCROPHULARIACEAE
Mount Lofty Speedwell	Derwentia derwentiana ssp. homalodonta
	Euphrasia collina ssp. trichocalycina
Mueller's Eyebright	Euphrasia collina ssp. muelleri
Osborn's Eyebright	Euphrasia collina ssp. osbornii
Swamp Eyebright	Euphrasia collina ssp. paludosa
Rough Eyebright	Euphrasia scabra
Derwent Speedwell	Veronica derwentiana ssp. derwentiana
Port Lincoln Speedwell	Veronica parnkalliana
	STERCULIACEAE
Trailing Commersonia	Androcalva multiloba
	THYMELAEACEAE
Tall Riceflower	Pimelea ligustrina ssp. ligustrina
	UMBELLIFERAE
Kangaroo Island Pennywort	Hydrocotyle diantha
Australian Carraway	Oreomyrrhis eriopoda
	VIOLACEAE
Showy Violet	Viola betonicifolia ssp. betonicifolia

Part 3—Amendment of Schedule 8 of National Parks and Wildlife Act 1972

5—Amendment of Schedule 8—Vulnerable species

(1) Schedule 8, Part 1, table—delete the table and substitute:

Common name	Species
Mammals	
	BALAENIDAE
Southern Right Whale	Eubalaena australis
	BALAENOPTERIDAE
Sei Whale	Balaenoptera borealis
Fin Whale	Balaenoptera physalus

Common name	Species
Humpback Whale	Megaptera novaeangliae
	BURRAMYIDAE
Eastern Pygmy-possum	Cercartetus nanus
	DASYURIDAE
Yellow-footed Antechinus	Antechinus flavipes
Sandhill Dunnart	Sminthopsis psammophila
	MACROPODIDAE
Yellow-footed Rock-wallaby	Petrogale xanthopus
	MOLOSSIDAE
Bristle-faced Free-tailed Bat	Mormopterus eleryi
	MURIDAE
Greater Stick-nest Rat	Leporillus conditor
Fawn Hopping-mouse	Notomys cervinus
Dusky Hopping-mouse	Notomys fuscus
Plains Mouse	Pseudomys australis
	OTARIIDAE
Australian Sea-lion	Neophoca cinerea
	PERAMELIDAE
Southern Brown Bandicoot (Nuyts Archipelago subspecies)	Isoodon obesulus nauticus
Southern Brown Bandicoot (SA mainland and Kangaroo Island subspecies)	Isoodon obesulus obesulus
	THYLACOMYIDAE
Greater Bilby	Macrotis lagotis
	VESPERTILIONIDAE
Corben's Long-eared Bat	Nyctophilus corbeni
Birds	
	ACANTHIZIDAE

Acanthiza iredalei rosinae

Slender-billed Thornbill (Gulf St Vincent)

Common name	Species
Chestnut-rumped Heathwren (Flinders Ranges)	Hylacola pyrrhopygia pedleri
Chestnut-rumped Heathwren (South East)	Hylacola pyrrhopygia pyrrhopygia
	ACCIPITRIDAE
Letter-winged Kite	Elanus scriptus
Little Eagle	Hieraaetus morphnoides
	ANATIDAE
Freckled Duck	Stictonetta naevosa
	APODIDAE
White-throated Needletail	Hirundapus caudacutus caudacutus
	CACATUIDAE
Yellow-tailed Black Cockatoo	Zanda funerea whiteae
	CHARADRIIDAE
Hooded Plover	Thinornis cucullatus cucullatus
	DIOMEDEIDAE
Southern Royal Albatross	Diomedea epomophora
Wandering Albatross	Diomedea exulans
Light-mantled Albatross	Phoebetria palpebrata
Buller's Albatross	Thalassarche bulleri
Shy Albatross	Thalassarche cauta cauta
Grey-headed Albatross	Thalassarche chrysostoma
Campbell Albatross	Thalassarche impavida
Salvin's Albatross	Thalassarche salvini
	ESTRILDIDAE
Diamond Firetail	Stagonopleura guttata
	GRUIDAE
Brolga	Grus rubicunda
	MALURIDAE
Flinders Ranges Short-tailed Grasswren	Amytornis merrotsyi merrotsyi
Western Grasswren	Amytornis textilis myall

Green Turtle

Common name	Species
	MEGAPODIIDAE
Malleefowl	Leipoa ocellata
	MELIPHAGIDAE
Black-chinned Honeyeater	Melithreptus gularis gularis
	OTIDIDAE
Australian Bustard	Ardeotis australis
Australian Dustaru	Tracons austrans
	PETROICIDAE
Flame Robin	Petroica phoenicea
	PHASIANIDAE
Brown Quail	Coturnix ypsilophora australis
	PROCELLARIIDAE
Southern Giant Petrel	Macronectes giganteus
	PSITTACULIDAE
Blue-winged Parrot	Neophema chrysostoma
Princess Parrot	Polytelis alexandrae
Regent Parrot	Polytelis anthopeplus monarchoides
	RALLIDAE
Lewin's Rail	Lewinia pectoralis pectoralis
	RECURVIROSTRIDAE
Banded Stilt	Cladorhynchus leucocephalus
	STERCORARIIDAE
Brown Skua	Stercorarius antarcticus lonnbergi
Dontilos	
Reptiles	CHELIDAE
Broad-shelled Turtle	Chelodina expansa
Macquarie River Turtle	Emydura macquarii
	CHELONIIDAE
С Т (I	

Chelonia mydas

Common name	Species
	DERMOCHELYIDAE
Leatherback Turtle	Dermochelys coriacea
	ELAPIDAE
Desert Death Adder	Acanthophis pyrrhus
	SCINCIDAE
Yellow-bellied Water Skink	Eulamprus heatwolei
Musgrave Slider	Lerista speciosa
Glossy Grass Skink	Pseudemoia rawlinsoni
	VARANIDAE
Heath Goanna	Varanus rosenbergi
Amphibians	
	HYLIDAE
Southern Bell Frog	Litoria raniformis
	MYOBATRACHIDAE
Shoemaker Frog	Neobatrachus sutor
Central Ranges Toadlet	Pseudophryne robinsoni
Marbled Toadlet	Pseudophryne semimarmorata

(2) Schedule 8, Part 2, table—delete the table and substitute:

Common name	Species
	ADIANTACEAE
Dainty Maiden-hair	Adiantum capillus-veneris
	AIZOACEAE
Ridged Noon-flower	Sarcozona bicarinata
	AMARANTHACEAE
Pigface Hemichroa	Hemichroa mesembryanthema
	Ptilotus aristatus var. eichlerianus
Ironstone Mulla Mulla	Ptilotus beckerianus
	Ptilotus robynsianus
	Ptilotus sp. Cordillo Downs (B.Lay 1487)

Drumsticks

Common name	Species
	BORAGINACEAE
	Plagiobothrys orthostatus
	CALLITRICHACEAE
	Callitriche umbonata
	CAMPANULACEAE
Showy Lobelia	Lobelia beaugleholei
White-flower Matted Pratia	Lobelia pedunculata
Naked Bluebell	Wahlenbergia gymnoclada
	CARYOPHYLLACEAE
Coast Colobanth	Colobanthus apetalus
	CHENOPODIACEAE
	Atriplex humifusa
Koch's Saltbush	Atriplex kochiana
	Atriplex morrisii
Bottle Fissure-plant	Maireana excavata
Slender Soft-horns	Malacocera gracilis
	Sclerolaena fusiformis
Symon's Bindyi	Sclerolaena symoniana
	Tecticornia cupuliformis
Bead Samphire	Tecticornia flabelliformis
	COMPOSITAE
Black-fruit Daisy	Brachyscome melanocarpa ssp. melanocarpa
Swamp Buttons	Craspedia paludicola
Slender Bottle-daisy	Lagenophora gracilis
	Leptorhynchos melanocarpus
Desert Daisy-bush	Olearia arida
Swamp Daisy-bush	Olearia glandulosa
Silver Daisy-bush	Olearia pannosa ssp. pannosa
	Ozothamnus pholidotus
	Ozothamnus scaber
Silver Candles	Pleuropappus phyllocalymmeus
Button Podolepis	Podolepis muelleri

Pycnosorus globosus

Common name	Species
Twin-leaf Everlasting	Rhodanthe oppositifolia ssp. oppositifolia
Large-fruit Groundsel	Senecio macrocarpus
	Senecio psilocarpus
	Vittadinia australasica var. oricola
	CONVOLVULACEAE
Tasmanian Dodder	Cuscuta tasmanica
	CRUCIFERAE
Spade-leaf Bitter-cress	Cardamine gunnii
Shade Peppercress	Lepidium pseudotasmanicum
	Microlepidium alatum
Nullarbor Cress	Phlegmatospermum richardsii
	CYPERACEAE
	Cyperus dactylotes
Tuber Spike-rush	Eleocharis atricha
Nutty Club-rush	Isolepis producta
Stiff Rapier-sedge	Lepidosperma neesii
Medusa Bog-rush	Schoenus latelaminatus
	DILLENIACEAE
Ooldea Guinea-flower	Hibbertia crispula
	Hibbertia obtusibracteata
	DROSERACEAE
Erect Sundew	Drosera stricticaulis
	ELATINACEAE
	Bergia occultipetala
	FRANKENIACEAE
	Frankenia plicata
	GENTIANACEAE
Mountain Gentian	Gentianella gunniana
	GOODENIACEAE
Grampians Goodenia	Goodenia gracilis

Common name	Species
Leafless Lechenaultia	Lechenaultia aphylla
Dune Fanflower	Scaevola calendulacea
	Scaevola obovata
	GRAMINEAE
Club Spear-grass	Austrostipa nullanulla
Small Bent-grass	Deyeuxia minor
Ruddy Bent	Lachnagrostis rudis ssp. rudis
Fine-leaf Tussock-grass	Poa meionectes
	Polypogon tenellus
Hairy Rice-grass	Tetrarrhena distichophylla
	HALORAGACEAE
Upright Milfoil	Myriophyllum crispatum
	JUNCACEAE
	Juncus amabilis
Wiry Rush	Juncus homalocaulis
Hoary Rush	Juncus radula
Pale Woodrush	Luzula flaccida
	JUNCAGINACEAE
Turret Arrowgrass	Triglochin turrifera
	LABIATAE
West Coast Mintbush	Prostanthera calycina
Mount Illbillie Mintbush	Prostanthera nudula
	Teucrium grandiusculum ssp. grandiusculum
	LEGUMINOSAE
Needle Wattle	Acacia carneorum
Arkaroola Wattle	Acacia confluens
Menzel's Wattle	Acacia menzelii
Weeping Myall	Acacia pendula
Resin Wattle	Acacia rhetinocarpa
Sweet Wattle	Acacia suaveolens
Small Scurf-pea	Cullen parvum
Clover Glycine	Glycine latrobeana

Common name	Species
Common Hovea	Hovea heterophylla
Clustered Bush-pea	Pultenaea dentata
	Pultenaea villifera var. glabrescens
Behr's Swainson-pea	Swainsona behriana
	Swainsona dictyocarpa
	Swainsona kingii
Small-flower Swainson-pea	Swainsona minutiflora
Murray Swainson-pea	Swainsona murrayana
Broughton Pea	Swainsona procumbens
	Swainsona vestita
Creeping Darling Pea	Swainsona viridis
Leafy Templetonia	Templetonia stenophylla
	LENTIBULARIACEAE
Beauglehole's Bladderwort	Utricularia beaugleholei
Small Bladderwort	Utricularia lateriflora
	LILIACEAE
Pale Vanilla-lily	Arthropodium milleflorum
Eastern Blue Tinsel-lily	Calectasia intermedia
	Dianella porracea
Nodding Grass-lily	Stypandra glauca
Tufted Lily	Thelionema caespitosum
Tuber Fringe-lily	Thysanotus tuberosus ssp. parviflorus
Tuber Fringe-lily	Thysanotus tuberosus ssp. tuberosus
Broad-leaf Nancy	Wurmbea latifolia ssp. latifolia
	Wurmbea nilpinna
	LOGANIACEAE
Kangaroo Island Logania	Logania insularis
Hairy Mitrewort	Mitrasacme pilosa var. pilosa
	Phyllangium sulcatum
	MALVACEAE
Australian Mallow	Althaea australis
	MENYANTHACEAE

Nymphoides geminata Ornduffia umbricola var. beaugleholei

Entire Marshwort

Beauglehole's Marsh-flower

Carpenter Rocks Manna Gum Southern Blue Gum Glaucous Long-leaf Box Snow Gum

Winter Spider-orchid Drooping Spider-orchid Elegant Spider-orchid Scented Spider-orchid Large White Spider-orchid West Wind Spider-orchid Large Duck-orchid Red Beard-orchid Dune Helmet-orchid Moose Orchid Bell-flower Hyacinth-orchid Leopard Hyacinth-orchid

Sharp Midge-orchid Swamp Onion-orchid Small Duck-orchid Limestone Leek-orchid Mount Remarkable Leek-orchid Sandhill Greenhood Mount Olinthus Greenhood Hale Greenhood

Swamp Greenhood Desert Greenhood Dark Bud Sun-orchid Blue Star Sun-orchid

Species

MYRTACEAE

Eucalyptus arcana Eucalyptus bicostata Eucalyptus goniocalyx ssp. exposa Eucalyptus pauciflora ssp. pauciflora

ORCHIDACEAE

Caladenia bicalliata ssp. cleistogama Caladenia brumalis Caladenia flaccida Caladenia formosa Caladenia fragrantissima Caladenia venusta Caladenia zephyra Caleana major Calochilus paludosus Corybas expansus Cryptostylis subulata Dipodium campanulatum Dipodium pardalinum Diuris behrii Gastrodia vescula Genoplesium despectans Microtis orbicularis Paracaleana minor Prasophyllum calcicola Prasophyllum validum Pterostylis arenicola Pterostylis mirabilis Pterostylis sp. Hale (R.Bates 21725) Pterostylis sp. Sandheath (D.Murfet 3190) Pterostylis tasmanica Pterostylis tenuissima Pterostylis xerophila Thelymitra crenulata Thelymitra holmesii Thelymitra inflata Thelymitra peniculata

Common name	Species
	PITTOSPORACEAE
Twining Finger-flower	Cheiranthera volubilis
	PLANTAGINACEAE
	Plantago multiscapa
	PORTULACACEAE
Waterblinks	Montia fontana ssp. chondrosperma
	POTAMOGETONACEAE
Thin Pondweed	Potamogeton australiensis
	PROTEACEAE
Scarlet Grevillea	Grevillea treueriana
	RANUNCULACEAE
Mountain Clematis	Clematis aristata
Shining Buttercup	Ranunculus glabrifolius
Large River Buttercup	Ranunculus papulentus
Smooth-fruit Ferny Buttercup	Ranunculus pumilio var. politus
Annual Buttercup	Ranunculus sessiliflorus var. pilulifer
	RESTIONACEAE
	Baloskion tetraphyllum ssp. tetraphyllum
Bundled Cord-rush	Desmocladus diacolpicus
Flat Cord-rush	Eurychorda complanata
	RHAMNACEAE
	Pomaderris halmaturina ssp. continentis
Kangaroo Island Pomaderris	Pomaderris halmaturina ssp. halmaturina
Marble Range Spyridium	Spyridium bifidum ssp. bifidum
Wanilla Spyridium	Spyridium bifidum ssp. wanillae
Butterfly Spyridium	Spyridium coactilifolium
Rusty Spyridium	Spyridium tricolor
	RUBIACEAE
Mountain Woodruff	Asperula tetraphylla

Common name	Species
	RUTACEAE
Downy Star-bush	Asterolasia phebalioides
Desert Lime	Citrus glauca
Hindmarsh Correa	Correa calycina var. calycina
Deep Creek Correa	Correa eburnea
Lowan Phebalium	Phebalium lowanense
Small-leaf Wax-flower	Philotheca difformis ssp. difformis
Bendigo Wax-flower	Philotheca verrucosa
	SANTALACEAE
Sandalwood	Santalum spicatum
	SAPINDACEAE
Trailing Hop-bush	Dodonaea procumbens
	SCHIZAEACEAE
Forked Comb-fern	Schizaea bifida
Narrow Comb-fern	Schizaea fistulosa
	SCROPHULARIACEAE
Purple Eyebright	Euphrasia collina ssp. collina
	Glossostigma sp. Long stout-pedicelled (W.R.Barker 2481)
Granite Mudwort	Limosella granitica
Swamp Mazus	Mazus pumilio
Slender Speedwell	Veronica gracilis
Slender Speedwell	Veronica subtilis
	SOLANACEAE
	Nicotiana burbidgeae
	STACKHOUSIACEAE
Annual Candles	Stackhousia annua
	STERCULIACEAE
Brittle-leaf Rulingia	Commersonia craurophylla
	STYLIDIACEAE
Slender Stylewort	Levenhookia sonderi

Species Stylidium desertorum Stylidium inaequipetalum THYMELAEACEAE Pimelea hewardiana

UMBELLIFERAE Centella uniflora Eryngium ovinum

Blue Devil

Part 4—Amendment of Schedule 9 of National Parks and Wildlife Act 1972

6—Amendment of Schedule 9—Rare species

(1) Schedule 9, Part 1, table—delete the table and substitute:

Common name	Species
Mammals	
	BALAENOPTERIDAE
Dwarf Minke Whale	Balaenoptera acutorostrata
Bryde's Whale	Balaenoptera edeni
	DASYURIDAE
Lesser Hairy-footed Dunnart	Sminthopsis youngsoni
	DELPHINIDAE
Short-finned Pilot Whale	Globicephala macrorhynchus
Risso's Dolphin	Grampus griseus
False Killer Whale	Pseudorca crassidens
	EMBALLONURIDAE
Yellow-bellied Sheathtail Bat	Saccolaimus flaviventris
Hill's Sheathtail Bat	Taphozous hilli
	KOGIIDAE
Pygmy Sperm Whale	Kogia breviceps
Dwarf Sperm Whale	Kogia simas

Common name	Species
	MACROPODIDAE
Black-footed Rock Wallaby (Pearson Island subspecies)	Petrogale lateralis pearsoni
	MURIDAE
Swamp Rat	Rattus lutreolus
	NEOBALAENIDAE
Pygmy Right Whale	Caperea marginata
	OTARIIDAE
Australian Fur-seal	Arctocephalus pusillus
	PETAURIDAE
Sugar Glider	Petaurus breviceps
	PHALANGERIDAE
Common Brushtail Possum	Trichosurus vulpecula
	PHOCIDAE
Leopard Seal	Hydrurga leptonyx
Southern Elephant Seal	Mirounga leonina
	PHYSETERIDAE
Sperm Whale	Physeter macrocephalus
	POTORIDAE
Brush-tailed Bettong (western subspecies)	Bettongia penicillata ogilbyi
	PTEROPODIDAE
Grey-headed Flying-fox	Pteropus poliocephalus
Little Red Flying-fox	Pteropus scapulatus
	VOMBATIDAE
Common Wombat	Vombatus ursinus
	ZIPHIIDAE
Arnoux's Beaked Whale	Berardius arnouxi
Southern Bottlenose Whale	Hyperoodon planifrons

Andrew's Beaked Whale Gray's Beaked Whale Hector's Beaked Whale Shepherd's Beaked Whale Cuvier's Beaked Whale

Birds

Dark Thornbill (upper South East) Slender-billed Thornbill (western) Chestnut-breasted Whiteface Shy Heathwren (subspecies *cauta*) Shy Heathwren (Kangaroo Island) Western Gerygone White-throated Gerygone

Black-breasted Buzzard

Musk Duck Cape Barren Goose Blue-billed Duck Australasian Shoveler

Australasian Darter

Intermediate Egret Eastern Cattle Egret Little Egret Pacific Reef Heron

Bush Stone-curlew

Major Mitchell's Cockatoo

Species

Mesoplodon bowdoini Mesoplodon grayi Mesoplodon hectori Tasmacetus shepherdi Ziphius cavirostris

ACANTHIZIDAE

Acanthiza iredalei hedleyi Acanthiza iredalei iredalei Aphelocephala pectoralis Hylacola cauta cauta Hylacola cauta halmaturina Gerygone fusca Gerygone olivacea olivacea

ACCIPITRIDAE Hamirostra melanosternon

ANATIDAE Biziura lobata menziesi Cereopsis novaehollandiae novaehollandiae Oxyura australis Spatula rhynchotis

ANHINGIDAE Anhinga novaehollandiae novaehollandiae

ARDEIDAE Ardea intermedia plumifera Bubulcus ibis coromandus Egretta garzetta nigripes Egretta sacra sacra

BURHINIDAE Burhinus grallarius

CACATUIDAE Lophochroa leadbeateri

Common name	Species
	CAMPEPHAGIDAE
White-bellied Cuckooshrike	Coracina papuensis robusta
	CHARADRIIDAE
Pacific Golden Plover	Pluvialis fulva
Greater Sand Plover	Charadrius leschenaultii leschenaultii
	CINCLOSOMATIDAE
Chestnut Quailthrush (Chestnut-backed Quailthrush)	Cinclosoma castanotum
	CLIMACTERIDAE
White-browed Treecreeper	Climacteris affinis
	COLUMBIDAE
Spinifex Pigeon	Geophaps plumifera leucogaster
Flock Bronzewing	Phaps histrionica
	CORCORACIDAE
White-winged Chough	Corcorax melanorhamphos
	DASYORNITHIDAE
Rufous Bristlebird	Dasyornis broadbenti broadbenti
	ESTRILDIDAE
Painted Finch	Emblema pictum
Beautiful Firetail	Stagonopleura bella
	FALCONIDAE
Grey Falcon	Falco hypoleucos
Peregrine Falcon	Falco peregrinus macropus
Black Falcon	Falco subniger
	FALCUNCULIDAE
Eastern Shriketit	Falcunculus frontatus frontatus
	HAEMATOPODIDAE
Sooty Oystercatcher	Haematopus fuliginosus fuliginosus

Common name

Pied Oystercatcher

Kelp Gull Common Tern

Grey Grasswren Striated Grasswren Southern Emuwren (Kangaroo Island) Southern Emuwren (South East) Rufous-crowned Emuwren

Grey Honeyeater Blue-faced Honeyeater Painted Honeyeater Purple-gaped Honeyeater (mainland subspecies) Brown Honeyeater Golden-backed Honeyeater Little Friarbird Striped Honeyeater

Restless Flycatcher

Olive-backed Oriole

Gilbert's Whistler Red-lored Whistler

Hooded Robin (subspecies *cucullata*) Jacky Winter (subspecies *fascinans*) Scarlet Robin

Species Haematopus longirostris

1 0

LARIDAE Larus dominicanus dominicanus Sterna hirundo longipennis

MALURIDAE

Amytornis barbatus diamantina Amytornis striatus Stipiturus malachurus halmaturinus Stipiturus malachurus polionotum Stipiturus ruficeps

MELIPHAGIDAE

Conopophila whitei Entomyzon cyanotis cyanotis Grantiella picta Lichenostomus cratitius occidentalis Lichmera indistincta indistincta Melithreptus gularis laetior Philemon citreogularis citreogularis Plectorhyncha lanceolata

MONARCHIDAE

Myiagra inquieta

ORIOLIDAE Oriolus sagittatus sagittatus

PACHYCEPHALIDAE Pachycephala inornata Pachycephala rufogularis

PETROICIDAE Melanodryas cucullata cucullata Microeca fascinans fascinans Petroica boodang boodang 31 October 2019

Common name	Species
	PODICIPEDIDAE
Great Crested Grebe	Podiceps cristatus australis
	POMATOSTOMIDAE
Red-breasted Babbler (North West)	Pomatostomus temporalis rubeculus
	PROCELLARIIDAE
Flesh-footed Shearwater	Ardenna carneipes
	PSITTACULIDAE
Red-winged Parrot	Aprosmictus erythropterus erythropterus
Elegant Parrot	Neophema elegans elegans
Rock Parrot	Neophema petrophila zietzi
Scarlet-chested Parrot	Neophema splendida
Naretha Bluebonnet	Northiella narethae
	PSOPHODIDAE
White-bellied Whipbird (Kangaroo Island subspecies)	Psophodes leucogaster lashmari
	PTILONORHYNCHIDAE
Western Bowerbird	Chlamydera guttata guttata
	RALLIDAE
Spotless Crake	Zapornia tabuensis tabuensis
	SCOLOPACIDAE
Common Sandpiper	Actitis hypoleucos
Ruddy Turnstone	Arenaria interpres interpres
Sanderling	Calidris alba alba
Pectoral Sandpiper	Calidris melanotos
Ruff	Calidris pugnax
Long-toed Stint	Calidris subminuta
Latham's Snipe	Gallinago hardwickii
Bar-tailed Godwit	Limosa lapponica baueri
Black-tailed Godwit	Limosa limosa melanuroides
Whimbrel	Numenius phaeopus variegatus
Grey-tailed Tattler	Tringa brevipes
Wood Sandpiper	Tringa glareola

Common name	Species
Terek Sandpiper	Xenus cinereus
	STRIGIDAE
Barking Owl	Ninox connivens connivens
	THRESKIORNITHIDAE
Glossy Ibis	Plegadis falcinellus
	TURDIDAE
Bassian Thrush	Zoothera lunulata
Dassian finasi	
	TURNICIDAE
Red-chested Buttonquail	Turnix pyrrhothorax
Painted Buttonquail	Turnix varius varius
	TYTONIDAE
Eastern Grass Owl	Tyto longimembris longimembris
Reptiles	
	AGAMIDAE
Jacky Lizard	Amphibolurus muricatus
Nullarbor Spotted Sand Dragon McKenzie's Dragon	Ctenophorus maculatus Ctenophorus mckenziei
Claypan Dragon	Ctenophorus salinarum
Chaypan Dragon	Cichophoras saunaram
	CARPHODACTYLIDAE
Pernatty Knob-tailed Gecko	Nephrurus deleani
	DIPLODACTYLIDAE
Patchwork Gecko	Diplodactylus pulcher
Map Gecko	Lucasium steindachneri
Banded Velvet Gecko	Oedura cincta
	ELAPIDAE
Channel Country Whipsnake	Demansia rimicola
White-lipped Snake Bardick	Drysdalia coronoides Echiopsis curta
Western Black-naped Snake	Echiopsis curta Neelaps bimaculatus
Speckled Brown Snake	Pseudonaja guttata
Specaled Drown Shuke	2 Sendonaja Sanana

Common name	Species	
Common Bandy Bandy	Vermicella annulata	
	PYGOPODIDAE	
Northern Snake-lizard	Delma borea	
Bronzeback Legless Lizard	Ophidiocephalus taeniatus	
	PYTHONIDAE	
Woma	Aspidites ramsayi	
Carpet Python	Morelia spilota	
	SCINCIDAE	
Western Three-lined Skink	Acritoscincus trilineatus	
Ashy-downs Ctenotus	Ctenotus astarte	
Giant Desert Ctenotus	Ctenotus grandis	
Greer's Ctenotus	Ctenotus greeri	
Blacksoil Ctenotus	Ctenotus joanae	
Paleface Ctenotus	Ctenotus piankai	
Southern Water Skink	Eulamprus tympanum	
Beach Slider	Lerista arenicola	
Speckled Slider	Lerista baynesi	
Dwarf Four-toed Slider	Lerista distinguenda	
Long-legged Slider	Lerista microtis	
Desert Glossy Skink	Notoscincus ornatus	
Blacksoil Skink	Proablepharus kinghorni	
Bight Coast Skink	Pseudemoia baudini	
Tussock Skink	Pseudemoia pagenstecheri	
	VARANIDAE	
Short-tailed Pygmy Goanna	Varanus brevicauda	
Lace Monitor	Varanus varius	
Amphibians		
	HYLIDAE	
Knife-footed Frog	Cyclorana cultripes	
	MYOBATRACHIDAE	

Geocrinia laevis

Pseudophryne bibronii

Uperoleia capitulata

Smooth Frog Brown Toadlet Small-headed Toadlet

Common name

Species

(2) Schedule 9, Part 2, table—delete the table and substitute:

Common name	Species
	ADIANTACEAE
Annual Fern	Anogramma leptophylla
	AMARANTHACEAE
	Ptilotus aristatus var. aristatus
Barker's Mulla Mulla	Ptilotus barkeri
Hairy-tails	Ptilotus erubescens
Horse Mulla Mulla	Ptilotus schwartzii
Symon's Mulla Mulla	Ptilotus symonii
	ARACEAE
	Typhonium alismifolium
	ASPLENIACEAE
Common Spleenwort	Asplenium trichomanes
	BAUERACEAE
Wiry Bauera	Bauera rubioides
	BLECHNACEAE
Fishbone Water-fern	Blechnum nudum
Hard Water-fern	Blechnum wattsii
	BORAGINACEAE
	Embadium johnstonii
	Embadium stagnense
	CALLITRICHACEAE
Matted Water Starwort	Callitriche sonderi
	CAMPANULACEAE
Swamp Isotome	Isotoma fluviatilis ssp. australis
Salt Isotome	Isotoma scapigera
Poison Pratia	Lobelia concolor
	Lobelia heterophylla

Common name	Species
Poison Lobelia	Lobelia pratioides
	CARYOPHYLLACEAE
Rayless Starwort	Stellaria multiflora
Swamp Starwort	Stellaria palustris var. tenella
Prickly Starwort	Stellaria pungens
	CENTROLEPIDACEAE
Cushion Centrolepis	Centrolepis cephaloformis ssp. cephaloformis
Cushion Centrolepis	Centrolepis cephaloformis ssp. murrayi
Smooth Centrolepis	Centrolepis glabra
	CERATOPHYLLACEAE
Hornwort	Ceratophyllum demersum
	CHENOPODIACEAE
	Atriplex australasica
Eichler's Saltbush	Atriplex eichleri
Papery Goosefoot	Chenopodium erosum
Black-fruit Bluebush	Maireana melanocarpa
Slender Fissure-plant	Maireana pentagona
Rohrlach's Bluebush	Maireana rohrlachii
Lax Bluebush	Maireana suaedifolia
Wingless Bonefruit	Osteocarpum acropterum var. deminutum
Black's Bindyi	Sclerolaena blackiana
	Sclerolaena fontinalis
Five-spine Bindyi	Sclerolaena muricata var. villosa
	Tecticornia lepidosperma
	COMPOSITAE
Kangaroo Island River Daisy	Achnophora tatei
Swamp Daisy	Allittia cardiocarpa
	Allittia uliginosa
	Basedowia tenerrima
Hill Daisy	Brachyscome aculeata
Short-stem Daisy	Brachyscome breviscapis
	Brachyscome ciliaris var. subintegrifolia

Brachyscome graminea

Brachyscome paludicola

Grass Daisy Swamp Daisy

Common name	Species
Coast Daisy	Brachyscome parvula
Reader's Daisy	Brachyscome readeri
Nullarbor Daisy	Brachyscome tatei
Yellow-fruit Daisy	Brachyscome xanthocarpa
Pale Beauty-heads	Calocephalus sonderi
Tufted Burr-daisy	Calotis scapigera
Wingwort	Ceratogyne obionoides
Salt Button-daisy	Chondropyxis halophila
Branched Everlasting	Coronidium adenophorum
Shiny Elachanth	Elachanthus glaber
	Gratwickia monochaeta
Dogwood Haeckeria	Haeckeria cassiniiformis
Small Nut-heads	Haegiela tatei
	Hyalosperma stoveae
	Iotasperma sessilifolium
	Leiocarpa pluriseta
	Leptinella reptans
	Leptorhynchos orientalis
Annual Buttons	Leptorhynchos scaber
Wiry Buttons	Leptorhynchos tenuifolius
Musk Daisy-bush	Olearia adenolasia
Velvet Daisy-bush	Olearia pannosa ssp. cardiophylla
Sticky Daisy-bush	Olearia passerinoides ssp. glutescens
Rasp Daisy-bush	Olearia picridifolia
Squat Picris	Picris squarrosa
Showy Copper-wire Daisy	Podolepis jaceoides
Gawler Ranges Groundsel	Senecio gawlerensis
Gypsum Groundsel	Senecio gypsicola
Cut-leaf Groundsel	Senecio laceratus
	Senecio pinnatifolius var. pinnatifolius
	CRASSULACEAE
Large-fruit Crassula	Crassula exserta
Purple Crassula	Crassula peduncularis

CRUCIFERAE

Cardamine paucijuga

Cardamine tenuifolia

Irenepharsus phasmatodes

Annual Bitter-cress Slender Bitter-cress Kangaroo Island Cress

Common name	Species
Bushy Peppercress	Lepidium desvauxii
	Lepidium pseudoruderale
	Menkea lutea
Hairy Shepherd's-purse	Microlepidium pilosulum
Spreading Cress	Phlegmatospermum eremaeum
Forest Bitter-cress	Rorippa dictyosperma
Jagged Bitter-cress	Rorippa laciniata
	CYPERACEAE
Pale Twig-rush	Baumea acuta
Slender Twig-rush	Baumea gunnii
Lax Twig-rush	Baumea laxa
	Bulbostylis pyriformis
	Bulbostylis turbinata
Mountain Sedge	Carex gunniana
Leafy Twig-rush	Cladium procerum
Downs Flat-sedge	Cyperus bifax
	Cyperus castaneus
	Cyperus concinnus
Flaccid Flat-sedge	Cyperus flaccidus
	Cyperus lhotskyanus
	Cyperus nervulosus
Dark Flat-sedge	Cyperus sanguinolentus
	Cyperus sphaeroideus
	Eleocharis geniculata
	Eleocharis papillosa
	Eleocharis plana
Summer Fringe-rush	Fimbristylis aestivalis
Tall Saw-sedge	Gahnia clarkei
	Gahnia halmaturina
Spiky Saw-sedge	Gahnia hystrix
Thatch Saw-sedge	Gahnia radula
Remote Sword-sedge	Lepidosperma avium
	Lepidosperma gahnioides
Tiny Bog-rush	Schoenus discifer
	Schoenus laevigatus
Slender Bog-rush	Schoenus lepidosperma ssp. lepidosperma
Gimlet Bog-rush	Schoenus sculptus
Grassy Bog-rush	Schoenus tesquorum

Coral Fern

Common name	Species
	DENNSTAEDTIACEAE
Duddy Cround form	
Ruddy Ground-fern	Hypolepis rugosula
	DILLENIACEAE
Port Lincoln Guinea-flower	Hibbertia cinerea
Central Australian Guinea-flower	Hibbertia glaberrima
	Hibbertia glebosa ssp. oblonga
	DROSERACEAE
Forked Sundew	Drosera binata
Early Sundew	Drosera praefolia
	ELATINACEAE
Waterwort	Elatine gratioloides
	EPACRIDACEAE
Cleland's Beard-heath	Leucopogon clelandii
Hairy Beard-heath	Leucopogon hirsutus
	Leucopogon obovatus ssp. obovatus
Pink Swamp-heath	Sprengelia incarnata
	EUPHORBIACEAE
Snowdrop Spurge	Phyllanthus calycinus
Fringed Pseudanthus	Pseudanthus micranthus
	Synostemon ramosissimus
	FRANKENIACEAE
	Frankenia cinerea
	Frankenia cupularis
	Frankenia subteres
	GERANIACEAE
	Erodium sp. Blesing (J.R.Wheeler 471)
	Geranium sp. Linear segments (K.Preiss 128)
	GLEICHENIACEAE
Canal Fam	

Gleichenia microphylla

Common name	Species	
	GOODENIACEAE	
	Dampiera roycei	
	Goodenia anfracta	
Bentham's Goodenia	Goodenia benthamiana	
	Goodenia brunnea	
	Goodenia chambersii	
	Goodenia glandulosa	
Spreading Goodenia	Goodenia heteromera	
Flinders Ranges Goodenia	Goodenia saccata	
Myrtle Fanflower	Scaevola myrtifolia	
	Velleia cycnopotamica	
	GRAMINEAE	
Pointed Swamp Wallaby-grass	Amphibromus archeri	
Long-nosed Swamp Wallaby-grass	Amphibromus macrorhinus	
Dark Swamp Wallaby-grass	Amphibromus recurvatus	
	Aristida arida	
	Aristida australis	
Cane Spear-grass	Austrostipa breviglumis	
Foxtail Spear-grass	Austrostipa densiflora	
Spiny Spear-grass	Austrostipa echinata	
	Austrostipa gibbosa	
	Austrostipa multispiculis	
Flinders Ranges Spear-grass	Austrostipa petraea	
	Austrostipa plumigera	
	Austrostipa tenuifolia	
Tucker's Spear-grass	Austrostipa tuckeri	
Vickery's Spear-grass	Austrostipa vickeryana	
Red-leg Grass	Bothriochloa macra	
Heath Bent-grass	Deyeuxia densa	
Rough-bearded Grass	Echinopogon ovatus	
Barren Cane-grass	Eragrostis infecunda	
Purple Love-grass	Eragrostis lacunaria	
Bentham's Fescue	Festuca benthamiana	
Narrow-leaf Blown-grass	Lachnagrostis punicea ssp. filifolia	

Lachnagrostis punicea ssp. punicea

Pentapogon quadrifidus var. quadrifidus

Lachnagrostis robusta

Neurachne lanigera

Tall Blown-grass Woolly Mulga-grass Five-awn Spear-grass

Common name	Species
Knotted Poa	Poa drummondiana
Scaly Poa	Poa fax
Soft Tussock-grass	Poa morrisii
Velvet Tussock-grass	Poa rodwayi
	Poa sieberiana var. sieberiana
Shade Tussock-grass	Poa umbricola
Smooth Wallaby-grass	Rytidosperma laeve
Short-awn Wallaby-grass	Rytidosperma tenuius
Gummy Spinifex	Triodia pungens
	Zoysia macrantha ssp. walshii
	GUTTIFERAE
Matted St John's Wort	Hypericum japonicum
	HALORAGACEAE
Shade Raspwort	Gonocarpus humilis
Creeping Raspwort	Gonocarpus micranthus ssp. micranthus
Swamp Raspwort	Haloragis brownii
Eichler's Raspwort	Haloragis eichleri
	Haloragis myriocarpa
Broad Milfoil	Myriophyllum amphibium
Tiny Milfoil	Myriophyllum integrifolium
Robust Milfoil	Myriophyllum papillosum
Varied Milfoil	Myriophyllum variifolium
	HYDROCHARITACEAE
Waterthyme	Hydrilla verticillata
Swamp Lily	Ottelia ovalifolia ssp. ovalifolia
	ISOETACEAE
Plain Quillwort	Isoetes drummondii ssp. drummondii
	JUNCACEAE
Austral Rush	Juncus australis
Tall Rush	Juncus procerus
	Luzula ovata
	JUNCAGINACEAE

Cycnogeton alcockiae

Alcock's Water-ribbons

Common name	Species
Tiny Arrowgrass	Triglochin minutissima
	LABIATAE
Slender Mint	Mentha diemenica
Native Pennyroyal	Mentha satureioides
	Microcorys macredieana
Green Mintbush	Prostanthera chlorantha
Dwarf Skullcap	Scutellaria humilis
	LEGUMINOSAE
Alcock's Wattle	Acacia alcockii
	Acacia ammobia
Baratta Wattle	Acacia barattensis
Hop-bush Wattle	Acacia dodonaeifolia
Prickly Wattle	Acacia erinacea
Georgina Gidgea	Acacia georginae
Graceful Wattle	Acacia gracilifolia
Ploughshare Wattle	Acacia gunnii
Helm's Wattle	Acacia helmsiana
	Acacia hemiteles
Six-nerve Spine-bush	Acacia hexaneura
Feathery Wattle	Acacia imbricata
Flinders Ranges Wattle	Acacia iteaphylla
Coonavittra Wattle	Acacia jennerae
Latz's Wattle	Acacia latzii
Streaked Wattle	Acacia lineata
Nealie	Acacia loderi
Mitchell's Wattle	Acacia mitchellii
Mallee Wattle	Acacia montana
	Acacia mutabilis ssp. angustifolia
Pickard's Wattle	Acacia pickardii
Quorn Wattle	Acacia quornensis
Dagger-leaf Wattle	Acacia rhigiophylla
Minni Ritchi	Acacia rhodophloia
	Acacia simmonsiana
Hop Wattle	Acacia stricta
Symon's Wattle	Acacia symonii
	Acacia tenuior
	Acacia tenuissima

31 October 2019

Common name	Species
	Acacia toondulya
Mallee Bitter-pea	Daviesia benthamii ssp. humilis
Zig-zag Bitter-pea	Daviesia pectinata
Flinders Ranges Bitter-pea	Daviesia stricta
	Hovea purpurea
Scented Bush-pea	Pultenaea graveolens
Tothill Bush-pea	Pultenaea kraehenbuehlii
Rough Bush-pea	Pultenaea scabra
Tufted Bush-pea	Pultenaea trichophylla
Leafless Globe-pea	Sphaerolobium minus
	Swainsona fuscoviridis
Lee's Swainson-pea	Swainsona leeana
Wild Violet	Swainsona microcalyx
	Swainsona oligophylla
Yellow Swainson-pea	Swainsona pyrophila
Spiny Templetonia	Templetonia battii
Native Broom	Viminaria juncea
	LENTIBULARIACEAE
Yellow Bladderwort	Utricularia australis
Violet Bladderwort	Utricularia violacea
	LILIACEAE
Pale Grass-lily	Caesia parviflora var. minor
Sand Lily	Corynotheca licrota
	Dianella longifolia var. grandis
Wattle Mat-rush	Lomandra filiformis ssp. coriacea
Grassy Fringe-lily	Thysanotus tenellus
Eyre Peninsula Fringe-lily	Thysanotus wangariensis
Trailing Nancy	Wurmbea decumbens
Desert Nancy	Wurmbea deserticola
	Wurmbea latifolia ssp. vanessae
	Wurmbea stellata
Tate's Grass-tree	Xanthorrhoea semiplana ssp. tateana
Desert Grass-tree	Xanthorrhoea thorntonii
	LOGANIACEAE
Rock Logania	Logania saxatilis
Rough Logania	Logania scabrella
Rough Loguina	Loguna scuorena

Common name	Species
Tiny Mitrewort	Phyllangium distylis
	LYCOPODIACEAE
Slender Clubmoss	Lycopodiella lateralis
Pigmy Clubmoss	Phylloglossum drummondii
	LYTHRACEAE
Purple Loosestrife	Lythrum salicaria
	MALVACEAE
Swamp Chinese-lantern	Abutilon oxycarpum ssp. Prostrate (A.A.Mitchell PRP 1266)
Showy Lawrencia	Lawrencia berthae
	Sida sp. Wakaya Desert (C.Dunlop 1984)
	MARSILEACEAE
Austral Pillwort	Pilularia novae-hollandiae
	MENYANTHACEAE
Wavy Marshwort	Nymphoides crenata
	MYOPORACEAE
Blue Range Emubush	Eremophila barbata
Coccid Emubush	Eremophila gibbifolia
Hill's Emubush	Eremophila hillii
	Eremophila interstans ssp. interstans
Small-leaf Emubush	Eremophila parvifolia ssp. parvifolia
	Eremophila pentaptera
Twiggy Emubush	Eremophila polyclada
	Eremophila praecox
Green-flower Emubush	Eremophila subfloccosa ssp. glandulosa
Creeping Boobialla	Myoporum parvifolium
	MYRTACEAE

Prickly Bottlebrush Kangaroo Island Heath-myrtle Kingsmill's Mallee White Box Broad-leaf Box

Callistemon brachyandrus Calytrix smeatoniana Eucalyptus alatissima Eucalyptus albens Eucalyptus behriana

Common name	Species
	Eucalyptus canescens ssp. beadellii
Port Lincoln Mallee	Eucalyptus conglobata ssp. conglobata
Darke Peak Mallee	Eucalyptus cretata
Candlebark Gum	Eucalyptus dalrympleana ssp. dalrympleana
	Eucalyptus diversifolia ssp. hesperia
Pink Gum	Eucalyptus fasciculosa
Mount Lindsay Gum	Eucalyptus gillenii
Whipstick Mallee	Eucalyptus leptopoda ssp. elevata
Large-fruit Blue Gum	Eucalyptus leucoxylon ssp. megalocarpa
Red Stringybark	Eucalyptus macrorhyncha ssp. macrorhyncha
Ribbed White Mallee	Eucalyptus percostata
	Eucalyptus phenax ssp. compressa
Manna Gum	Eucalyptus viminalis ssp. viminalis
Green Mallee	Eucalyptus viridis ssp. viridis
Wimmera Mallee	Eucalyptus wimmerensis
Wyola Lake Mallee	Eucalyptus wyolensis
Needle-leaf Honey-myrtle	Melaleuca armillaris ssp. akineta
Wrinkled Honey-myrtle	Melaleuca fulgens ssp. corrugata
Pungent Honey-myrtle	Melaleuca leiocarpa
Dwarf-leaf Honey-myrtle	Melaleuca nanophylla
Pointed-leaf Honey-myrtle	Melaleuca oxyphylla
Swamp Honey-myrtle	Melaleuca squamea
Bottlebrush Tea-tree	Melaleuca squarrosa
Wilson's Honey-myrtle	Melaleuca wilsonii
Fringed Heath-myrtle	Micromyrtus ciliata
	OLACACEAE

Large Adder's-tongue

Flinders Ranges Caladenia Hooded Caladenia Narrow-lip Spider-orchid Late Spider-orchid Small Green-comb Spider-orchid OPHIOGLOSSACEAE

Olax obcordata

Ophioglossum polyphyllum

ORCHIDACEAE Caladenia bicalliata ssp. bicalliata Caladenia coactilis Caladenia cucullata Caladenia leptochila Caladenia necrophylla Caladenia parva

Common name	Species
Pygmy Caladenia	Caladenia pusilla
Veined Spider-orchid	Caladenia reticulata
	Caladenia sanguinea
Star Spider-orchid	Caladenia stellata
Plain Caladenia	Caladenia vulgaris
Plains Beard-orchid	Calochilus campestris
Small Helmet-orchid	Corybas unguiculatus
Tiger Orchid	Diuris sulphurea
Potato Orchid	Gastrodia sesamoides
Yellow Onion-orchid	Microtis atrata
Sweet Onion-orchid	Microtis rara
Austral Leek-orchid	Prasophyllum australe
Tawny Leek-orchid	Prasophyllum constrictum
Fertile Leek-orchid	Prasophyllum fecundum
Cryptic Leek-orchid	Prasophyllum occultans
Pale Leek-orchid	Prasophyllum pallidum
Blunt Greenhood	Pterostylis curta
Slender Greenhood	Pterostylis foliata
	Pterostylis striata
Austral Lady's Tresses	Spiranthes australis
Frog-mouth Sun-orchid	Thelymitra batesii
Small Pink Sun-orchid	Thelymitra carnea
Twisted Sun-orchid	Thelymitra flexuosa
Giant Sun-orchid	Thelymitra grandiflora
Plum Sun-orchid	Thelymitra mucida
Western Sky Sun-orchid	Thelymitra occidentalis
	OROBANCHACEAE
Native Broomrape	Orobanche cernua var. australiana
	PITTOSPORACEAE
Eastern Apple-berry	Billardiera scandens var. scandens
White Rhytidosporum	Rhytidosporum procumbens
	PLANTAGINACEAE
	Plantago sp. A (A.C.Robinson 704)

POLYGONACEAE Duma horrida ssp. horrida

Wiry DockRumex damosusBead PurslaneCalandrinia spherophylla Calandrinia stagnerophylla Calandrinia stagnerophyllaBlunt PondweedPOTAMOGETONACEAE Portamogeton ochreatusDesert SamolusPROTEACEAE Grevillea audifolia Grevillea audifolia Grevillea alamaturina sep. laevis Grevillea lalmaturina sep. laevis Grevillea pauciflora sep. leptophylla Calandrinia Grevillea pauciflora sep. leptophylla Calandrinia Calendrinia canandatis Calandrinia canandatis Calandrinia canandulata Calandrinia canandulata Calandrinia canandulata Spridium calinia Calandrinia canandulata Spridium bildini var. integrifolium SpridiumFinders Chase SpyridiumSpridium calinia Spridium calinia	Common name	Species
Bead PurslaneCalandrinia shaerophylla Calandrinia stagnensisWhite PurslaneMontia australasicaWhite PurslanePOTAMOGETONACEAE Potamogeton ochreatusBlunt PondweedPRIMULACEAE Samolus eremaeusDesert SamolusPRIMULACEAE Grevillea nanehifolia Grevillea halmaturina ssp. halmaturina Grevillea halmaturina ssp. halmaturina Grevillea halmaturina ssp. laevis Grevillea halmaturina ssp. laevis Halmacea sep. raevis Halmacea sep. raevis Stender ButtercupKier Buttercup Stender ButtercupKanunculus inundatus kanunculus inundatus sonaiticulaeKier Buttercup Stender Butte	Wiry Dock	Rumex dumosus
Calandrinia stagnensisWhite PurslaneMontia australasicaBlunt PondweedPOTAMOGETONACEAE Potamogeton ochreatusDesert SamolusPRIMULACEAE Samolus eremaeusPasert SamolusPROTEACEAE Grevillea austriloita Grevillea naethifolia Grevillea halmaturina ssp. halmaturina Grevillea halmaturina ssp. halmaturina Grevillea halmaturina ssp. laevis Grevillea halmaturina Grevillea halmatur		PORTULACACEAE
White PurslaneMontia australasicaBlunt PondweedPOTAMOGETONACEAE Potamogeton ochreatusDesert SamolusPRIMULACEAE Samolus eremaeusPrickly GrevilleaPROTEACEAE Grevillea auethifolia Grevillea halmaturina ssp. halmaturina Grevillea halmaturina ssp. halmaturina Grevillea halmaturina ssp. laevis Grevillea halmaturina ssp.	Bead Purslane	Calandrinia sphaerophylla
Bunt PondweedPOTAMOGETONACEAE Paramogeton ochreatusDesert SamolusPRIMULACEAE Samolus eremaeusPresert SamolusPROTEACEAE Grevillea anethifolia Grevillea anethifolia Grevillea anethifolia Grevillea anethifolia Grevillea halmaturina ssp. halmanurina Grevillea halmaturina ssp. havis Grevillea halmaturina ssp. havis Grevillea halmaturina ssp. laevis Grevillea halmaturina ssp. laevis Halmaturina ssp. laevis Grevillea halmaturina ssp. laevis Halmaturina ssp. laevis Grevillea halmaturina ssp. laevis Grevillea halmaturina ssp. laevis Halmaturina ssp. laevis Grevillea halmaturina ssp. laevis Halmaturina ssp. laevis Grevillea halmaturina ssp. laevis Halmaturina ssp. laevis h		Calandrinia stagnensis
Blunt PondweedPotamogeton ochreatusDesert SamolusRIMULACEAE Samolus eremaeusPrickly GrevilleaROTEACEAE Grevillea anethifolia Grevillea anethifolia Grevillea halmaturina ssp. halmaturina Grevillea halmaturina ssp. halmaturina Grevillea halmaturina ssp. laevis Grevillea halmaturina ssp. laevis Haeta anethifolia Grevillea halmaturina ssp. laevis Grevillea halmaturina ssp. laevis Haeta enerigma Haeta tephrospermaRongen BrakeHakea aenigma Hakea tephrospermaRiver Buttercup Slender ButtercupRANUNCULACEAE Ranunculus inundatus Ranunculus robertsoniiKangaroo Island Scale-rushRESTIONACEAE Leyrodia valliculaeKangaroo Island Scale-rushRESTIONACEAE Cryptandra campanulata Pomaderris forrestiana Spyridium bifidum var. integrifolium	White Purslane	Montia australasica
NotesPRIMULACEAE Samolus eremaeusDesert SamolusPROTEACEAE Grevillea anethifolia Grevillea anethifolia Grevillea aquifolium Grevillea halmaturina ssp. halmaturina Grevillea halmaturina ssp. halmaturina Grevillea halmaturina ssp. halmaturina (Grevillea halmaturina ssp. laevis Grevillea halmaturina ssp. laevis Haeva anetigma Hakea aenigma Hakea tephrospermaRonger Disland HakeaHakea aenigma Hakea tephrospermaHooked NeedlewoodPTERIDACEAE Heris tremulaRiver Buttercup Slender ButtercupRANUNCULACEAE Ranunculus robertsoniiKangaroo Island Scale-rushRESTIONACEAE Leyrodia valliculaeKangaroo Island Scale-rushRESTIONACEAE Leyrodia valliculaeLong-flower CryptandraRHAMNACEAE Sryptidum bifidum var. integrifolium		POTAMOGETONACEAE
Desert SamolusSamolus eremaeusProtext SamolusPROTEACEAE Grevillea anethifolia Grevillea anethifolia Grevillea anethifolia Grevillea anethifolia Grevillea halmaturina ssp. halmaturina Suevis Grevillea halmaturina ssp. halmaturina Grevillea halmaturina Grevillea halmaturina ssp. halmaturina Grevillea halmaturina ssp. halmaturina Grevillea	Blunt Pondweed	Potamogeton ochreatus
ProtecterPrickly GrevilleaPrickly		PRIMULACEAE
Prickly GrevilleaGrevillea anethifoliaPrickly GrevilleaGrevillea aquifoliumGrevillea halmaturina ssp. halmaturinaGrevillea halmaturina ssp. halmaturinaGrevillea halmaturina ssp. laevisGrevillea halmaturina ssp. laevisRough Spider-flowerGrevillea muricataKangaroo Island HakeaHakea aenigmaHooked NeedlewoodHakea tephrospermaTender BrakeFTERIDACEAERiver ButtercupRANUNCULACEAESlender ButtercupRanunculus inundatusSlender ButtercupESTIONACEAELong-flower CryptandraRIAMNACEAELong-flower CryptandraRIAMNACEAESignidium bifidum var. integrifoliumSignidium bifidum var. integrifolium	Desert Samolus	Samolus eremaeus
Prickly GrevilleaGrevillea aquifolium Grevillea halmaturina ssp. halmaturina (Grevillea halmaturina ssp. halmaturina (Grevillea halmaturina ssp. laevis Grevillea halmaturina ssp. laevis (Grevillea halmaturina ssp. laevis) (Grevillea halmaturina ssp. laevis (Grevillea halmaturina ssp. rogersii)Rough Spider-flowerGrevillea halmaturina ssp. laevis (Grevillea pauciflora ssp. rogersii)Rangaroo Island HakeaHakea aenigma Hakea tephrospermaHooked NeedlewoodHakea tephrospermaTender BrakePTERIDACEAE Pteris tremulaRiver ButtercupRANUNCULACEAE Ranunculus inundatus Ranunculus robertsoniiSlender ButtercupRESTIONACEAE Lepyrodia valliculaeKangaroo Island Scale-rushRESTIONACEAE Cryptandra Oraderris forrestiana Spridium bifidum var. integrifolium		PROTEACEAE
Grevillea halmaturina ssp. halmaturina Grevillea halmaturina ssp. halmaturina Grevillea halmaturina ssp. laevis Grevillea lavandulacea ssp. rogersii Grevillea nuricata Grevillea pauciflora ssp. leptophylla Kangaroo Island Hakea Hooked Needlewood Hakea aenigma Hakea aenigma Hakea aenigma Hakea tephrosperma PTERIDACEAE Pteris tremula RANUNCULACEAE Ranunculus inundatus Slender Buttercup Slender Buttercup Kangaroo Island Scale-rush Kangaroo Island Kangaroo Island Kangaroo Island Scale-rush Kangaroo Island Kangaroo Island Kangaroo Island Scale-rush Kangaroo Island Kangaroo Island K		Grevillea anethifolia
Nough Spider-flowerGrevillea halmaturina ssp. laevis Grevillea lavandulacea ssp. rogersiiRough Spider-flowerGrevillea muricata Grevillea pauciflora ssp. leptophyllaKangaroo Island HakeaHakea aenigma Hakea tephrospermaHooked NeedlewoodHakea tephrospermaTender BrakePTERIDACEAE Pteris tremulaRiver ButtercupRANUNCULACEAE Ranunculus inundatus Slender ButtercupKangaroo Island Scale-rushRESTIONACEAE Lepyrodia valliculaeKangaroo Island Scale-rushRESTIONACEAE Lepyrodia valliculaeKong-flower CryptandraSpiridium bifidum var. integrifolium	Prickly Grevillea	Grevillea aquifolium
Grevillea lavandulacea ssp. rogersiiRough Spider-flowerGrevillea muricata Grevillea pauciflora ssp. leptophyllaKangaroo Island HakeaHakea aenigmaHooked NeedlewoodHakea tephrospermaTender BrakePTERIDACEAE Pteris tremulaRiver ButtercupRANUNCULACEAE Ranunculus robertsoniiSlender ButtercupRestIONACEAE Lepyrodia valliculaeKangaroo Island Scale-rushRESTIONACEAE CryptandraRiver GuttercupRestIONACEAE Lepyrodia valliculaeKangaroo Island Scale-rushRestIONACEAE Cryptandra campanulata Pomaderris forrestiana Spridium bifidum var. integrifolium		Grevillea halmaturina ssp. halmaturina
Rough Spider-flowerGrevillea muricata Grevillea pauciflora ssp. leptophyllaKangaroo Island HakeaHakea aenigmaHooked NeedlewoodHakea tephrospermaTender BrakePTERIDACEAE Pteris tremulaRiver ButtercupRANUNCULACEAE Ranunculus inundatus Ranunculus robertsoniiSlender ButtercupRESTIONACEAE Lepyrodia valliculaeKangaroo Island Scale-rushRESTIONACEAE Lepyrodia valliculaeKong-flower CryptandraRHAMNACEAE Cryptandra campanulata Spyridium bifidum var. integrifolium		Grevillea halmaturina ssp. laevis
Grevillea pauciflora ssp. leptophyllaKangaroo Island HakeaHakea aenigmaHooked NeedlewoodHakea tephrospermaTender BrakePTERIDACEAE Pteris tremulaRiver ButtercupRANUNCULACEAE Ranunculus inundatus Ranunculus robertsoniiSlender ButtercupRESTIONACEAE Lepyrodia valliculaeKangaroo Island Scale-rushRESTIONACEAE Lepyrodia valliculaeKong-flower CryptandraRHAMNACEAE Cryptandra campanulata Pomaderris forrestiana Spridium bifidum var. integrifolium		Grevillea lavandulacea ssp. rogersii
Kangaroo Island HakeaHakea aenigmaHooked NeedlewoodHakea tephrospermaPtender BrakePTERIDACEAE Pteris tremulaRiver ButtercupRANUNCULACEAE Ranunculus inundatus Ranunculus robertsoniiSlender ButtercupRESTIONACEAE Lepyrodia valliculaeKangaroo Island Scale-rushRESTIONACEAE Lepyrodia valliculaeLong-flower CryptandraRHAMNACEAE Pomaderris forrestiana Spyridium bifidum var. integrifolium	Rough Spider-flower	Grevillea muricata
Hooked NeedlewoodHakea tephrospermaFender BrakePTERIDACEAE Pteris tremulaRiver ButtercupRANUNCULACEAE Ranunculus inundatus Ranunculus robertsoniiSlender ButtercupRESTIONACEAE Lepyrodia valliculaeKangaroo Island Scale-rushRESTIONACEAE Lepyrodia valliculaeLong-flower CryptandraRHAMNACEAE Cryptandra campanulata Pomaderris forrestiana Spyridium bifidum var. integrifolium		Grevillea pauciflora ssp. leptophylla
PTERIDACEAETender BrakePteris tremulaRiver ButtercupRANUNCULACEAERiver ButtercupRanunculus inundatusSlender ButtercupRanunculus robertsoniiKangaroo Island Scale-rushRESTIONACEAE Lepyrodia valliculaeKong-flower CryptandraRHAMNACEAE Cryptandra campanulata Pomaderris forrestiana Spyridium bifidum var. integrifolium	Kangaroo Island Hakea	Hakea aenigma
Tender BrakePteris tremulaRiver ButtercupRANUNCULACEAEStender ButtercupRanunculus inundatusStender ButtercupRESTIONACEAEKangaroo Island Scale-rushRESTIONACEAELong-flower CryptandraRHAMNACEAEStender Stender Stende	Hooked Needlewood	Hakea tephrosperma
River Buttercup Ranunculus inundatus Sender Buttercup Ranunculus robertsonii Kangaroo Island Scale-rush RESTIONACEAE Lopyrodia valliculae RHAMNACEAE Pomaderris forrestiana Spyridium bifidum var. integrifolium		PTERIDACEAE
River ButtercupRanunculus inundatusSlender ButtercupRanunculus robertsoniiKangaroo Island Scale-rushRESTIONACEAE Lepyrodia valliculaeLong-flower CryptandraRHAMNACEAE Cryptandra campanulata Pomaderris forrestiana Spyridium bifidum var. integrifolium	Tender Brake	Pteris tremula
Slender Buttercup Ranunculus robertsonii RESTIONACEAE Kangaroo Island Scale-rush Lepyrodia valliculae Kangaroo Island Scale-rush Cryptandra Campanulata Pomaderris forrestiana Spyridium bifidum var. integrifolium		RANUNCULACEAE
RESTIONACEAE Kangaroo Island Scale-rush RESTIONACEAE Long-flower Cryptandra RHAMNACEAE Pomaderris forrestiana Pomaderris forrestiana Spyridium bifidum var. integrifolium	River Buttercup	Ranunculus inundatus
Kangaroo Island Scale-rushLepyrodia valliculaeKangaroo Island Scale-rushRHAMNACEAELong-flower CryptandraCryptandra campanulataPomaderris forrestianaPomaderris forrestianaSpyridium bifidum var. integrifolium	Slender Buttercup	Ranunculus robertsonii
RHAMNACEAE Long-flower Cryptandra Cryptandra campanulata Pomaderris forrestiana Spyridium bifidum var. integrifolium		RESTIONACEAE
Long-flower CryptandraCryptandra campanulataPomaderris forrestianaSpyridium bifidum var. integrifolium	Kangaroo Island Scale-rush	Lepyrodia valliculae
Pomaderris forrestiana Spyridium bifidum var. integrifolium		RHAMNACEAE
Spyridium bifidum var. integrifolium	Long-flower Cryptandra	Cryptandra campanulata
		Pomaderris forrestiana
Flinders Chase SpyridiumSpyridium coalitum		Spyridium bifidum var. integrifolium
	Flinders Chase Spyridium	Spyridium coalitum

Pale-fruit Cherry

Kangaroo Island Speedwell

Small Monkey-flower

Glandular Brooklime

Stalked Brooklime

Common name	Species	
Cloaked Spyridium	Spyridium erymnocladum	
Silvery Spyridium	Spyridium leucopogon	
Rough Spyridium	Spyridium scabridum	
Spoon-leaf Spyridium	Spyridium spathulatum	
	Stenanthemum arens	
	RUBIACEAE	
Water Woodruff	Asperula subsimplex	
Southern Flinders Woodruff	Asperula syrticola	
Tight Bedstraw	Galium curvihirtum	
Dwarf Nertera	Leptostigma reptans	
	RUTACEAE	
Rough Star-bush	Asterolasia muricata	
	Boronia nana var. hyssopifolia	
	Boronia nana var. pubescens	
Swamp Boronia	Boronia parviflora	
Hairy Boronia	Boronia pilosa ssp. torquata	
Hairy Correa	Correa aemula	
White Correa	Correa alba var. pannosa	
	Correa backhouseana var. orbicularis	
	Correa glabra var. leucoclada	
Wilga	Geijera parviflora	
Mount Lofty Phebalium	Leionema hillebrandii	
	Leionema microphyllum	
Narrow-leaf Wax-flower	Philotheca angustifolia ssp. angustifolia	
	Zieria veronicea ssp. insularis	
	Zieria veronicea ssp. veronicea	
	SANTALACEAE	
Yellow Sour-bush	Choretrum chrysanthum	
Spiked Sour-bush	Choretrum spicatum ssp. spicatum	

Choretrum spicatum ssp. spicatum Exocarpos strictus

SCROPHULARIACEAE Derwentia derwentiana ssp. anisodonta Elacholoma prostrata Gratiola pedunculata Gratiola pubescens

Common name	Species
Dwarf Brooklime	Gratiola pumilo
Haegi's Stemodia	Stemodia sp. Haegii (J.Z.Weber 9055)
Showy Speedwell	Veronica decorosa
	SOLANACEAE
Narrow-leaf Ray-flower	Anthocercis angustifolia
Port Lincoln Ray-flower	Anthocercis anisantha ssp. anisantha
	Nicotiana truncata
Rare Nightshade	Solanum eremophilum
	STERCULIACEAE
Western Tar-vine	Gilesia biniflora
	STYLIDIACEAE
	Levenhookia stipitata
Beauglehole's Trigger-plant	Stylidium beaugleholei
	Stylidium ecorne
Kangaroo Island Trigger-plant	Stylidium tepperianum
	THELYPTERIDACEAE
Soft Shield-fern	Christella dentata
	THYMELAEACEAE
Sandhill Riceflower	Pimelea penicillaris
Williamson's Riceflower	Pimelea williamsonii
	UMBELLIFERAE
Prostrate Blue Devil	Eryngium vesiculosum
Fringe-fruit Pennywort	Hydrocotyle comocarpa
Spreading Pennywort	Hydrocotyle crassiuscula
	Neosciadium glochidiatum
Kangaroo Island Platysace	Platysace heterophylla var. tepperi
Native Parsnip	Trachymene thysanocarpa
Southern Xanthosia	Xanthosia tasmanica
	XYRIDACEAE
Tall Yellow-eye	Xyris operculata

Species
ZANNICHELLIACEAE
Zannichellia palustris
ZOSTERACEAE
Zostera muelleri ssp. mucronata
ZYGOPHYLLACEAE
Roepera crassissima
Roepera humillima
Roepera hybrida

Note—

As required by section 10AA(2) of the *Subordinate Legislation Act 1978*, the Minister has certified that, in the Minister's opinion, it is necessary or appropriate that these regulations come into operation as set out in these regulations.

Made by the Governor

with the advice and consent of the Executive Council on 31 October 2019

No 228 of 2019

RULES OF COURT

SOUTH AUSTRALIA

District Court Civil Supplementary Rules 2014 (Amendment No 9)

By virtue and in pursuance of section 51 of the *District Court Act 1991* and all other enabling powers, we, Michael Grieg Evans, Chief Judge, and Rauf Soulio and Paul Vincent Slattery, Judges of the District Court of South Australia, make the following Rules of Court.

- 1. These Rules may be cited as the District Court Civil Supplementary Rules 2014 (Amendment No 9).
- 2. The amendments made by these Rules come into effect on 1 November 2019 or the date of their gazettal, whichever is later.
- 3. The District Court Civil Supplementary Rules 2014 are amended as set out below.
- 4. Supplementary rule 219 is amended by:
 - (1) amending subrule (8) by inserting "to 31 October 2019" after "1 December 2018";
 - (2) inserting supplementary rule 219(9) as follows:
 - "(9) For work done in the period from 1 November 2019, the costs specified in Schedule 2 are to be increased by 31.27%."

Dated: 29 October 2019

M G EVANS Chief Judge
R SOULIO Judge
P V SLATTERY Judge

CITY OF NORWOOD PAYNEHAM & ST PETERS

Exclusion of Land from Classification as Community Land

NOTICE is hereby given pursuant to Section 193(6)(a) of the *Local Government Act 1999* (SA), that at its meeting held on 1 July 2019, the City of Norwood Payneham & St Peters resolved the following:

That the Council resolves, in accordance with Section 193(4) of the Local Government Act 1999, to exclude from Community Land classification the land designated as Reserve on the Proposed Plan of Division contained within Attachment A, prior to the vesting of this land in the Council.

A copy of the Proposed Plan of Division is available upon request from the Council. Dated: 25 October 2019

MARIO BARONE Chief Executive Officer

CITY OF PORT ADELAIDE ENFIELD

Resignation of Councillor

NOTICE is hereby given in accordance with Section 54(6) of the Local Government Act 1999, that a vacancy has occurred in the office of Councillor for the Enfield Ward, due to the resignation of Councillor Michael Iammarrone, to take effect from 1 November 2019. Dated: 31 October 2019

M. WITHERS Chief Executive Officer

CITY OF PORT ADELAIDE ENFIELD

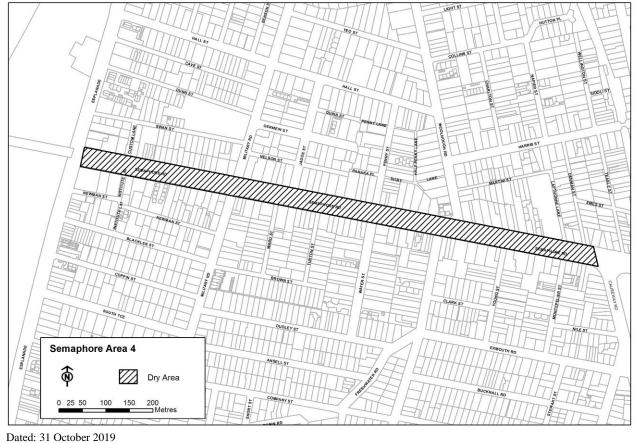
Short Term Dry Area-Semaphore Road

Notice is hereby given that the City of Port Adelaide Enfield pursuant to 131(1ab) of the Liquor Licensing Act 1997 that Council declares Short Term Dry Areas on the following dates and times.

- (a) From 12 noon on 31 December 2019 to 12 noon on 1 January 2020
- (b) From 12 noon on 26 January 2020 to 12 noon on 27 January 2020
 - (1) Pursuant to section 131 of the Act, the consumption and possession of liquor in the area described in the Schedule is prohibited in accordance with the provisions of the Schedule.
 - (2) The prohibition has effect during the periods specified in the Schedule.
 - (3) The prohibition does not extend to private land in the area described in the Schedule.
 - (4) Unless the contrary intention appears, the prohibition of the possession of liquor in the area does not extend to-
 - (a) A person who is genuinely passing through the areas if-
 - (i) The liquor is in the original container in which it was purchased from licensed premises; and
 - (ii) The container has not been opened; or
 - (b) A person who has possession of the liquor in the course of carrying on a business or in the course of his or her employment by another person in the course of carrying on a business; or
 - (c) A person who is permanently or temporarily residing at premises within the area or on the boundary of the area and who enters the area solely for the purpose of passing through it to enter those premises or who enters the area from those premises for the purpose of leaving the area.

Description of Area

The area in Semaphore and Exeter comprising Semaphore Road between the eastern boundary of the Esplanade and the prolongation in a straight line of the marked centre line of Causeway Road.



MARK WITHERS Chief Executive Officer

CITY OF VICTOR HARBOR

South Australia

Liquor Licensing (Dry Areas) Notice 2019

under section 131(1a) of the Liquor Licensing Act 1997

1—Short title

This notice may be cited as the Liquor Licensing (Dry Areas) Notice 2018.

2—Commencement

This notice comes into operation on 14 December 2019.

3—Interpretation

(1) In this notice—

principal notice means the *Liquor Licensing (Dry Areas) Notice 2015* published in the Gazette on 5.1.15, as in force from time to time.

(2) Clause 3 of the principal notice applies to this notice as if it were the principal notice.

4—Consumption etc of liquor prohibited in dry areas

- (1) Pursuant to section 131 of the Act, the consumption and possession of liquor in the area described in the Schedule is prohibited in accordance with the provisions of the Schedule.
- (2) The prohibition has effect during the periods specified in the Schedule.
- (3) The prohibition does not extend to private land in the area described in the Schedule.
- (4) Unless the contrary intention appears, the prohibition of the possession of liquor in the area does not extend to—
 - (a) a person who is genuinely passing through the area if—
 - (i) the liquor is in the original container in which it was purchased from licensed premises; and
 - (ii) the container has not been opened; or
 - (b) a person who has possession of the liquor in the course of carrying on a business or in the course of his or her employment by another person in the course of carrying on a business; or
 - (c) a person who is permanently or temporarily residing at premises within the area or on the boundary of the area and who enters the area solely for the purpose of passing through it to enter those premises or who enters the area from those premises for the purpose of leaving the area.

Schedule – Victor Harbor Area 1 and 2

1 – Extent of prohibition

The consumption of liquor is prohibited and the possession of liquor is prohibited.

2 – Period of prohibition

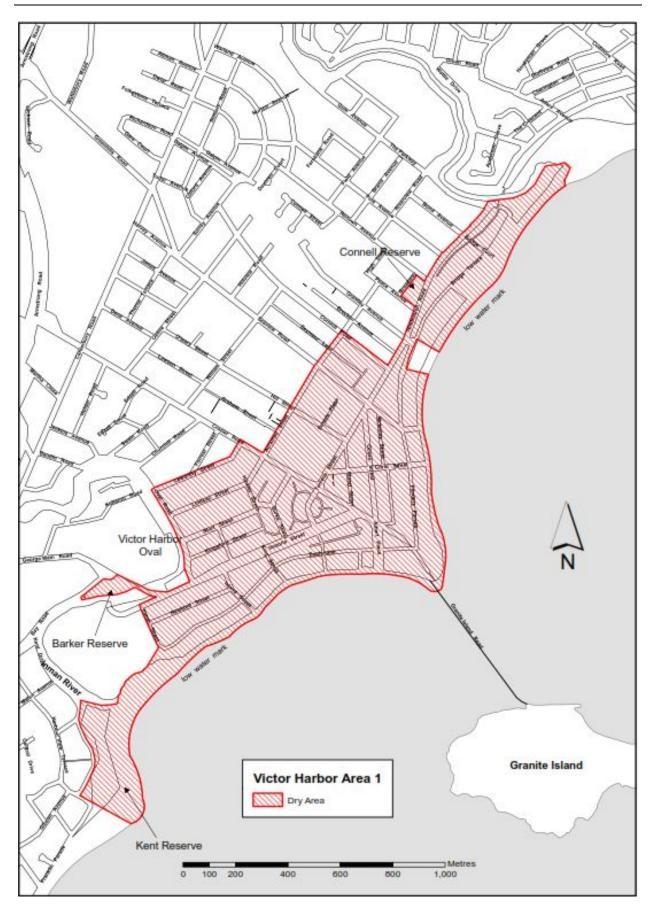
From 3pm on 14 December 2019 to 10.00pm on 14 December 2019. From 3pm on 31 December 2019 to 9am 1 January 2020.

3 – Description of area

Victor Harbor Area 1

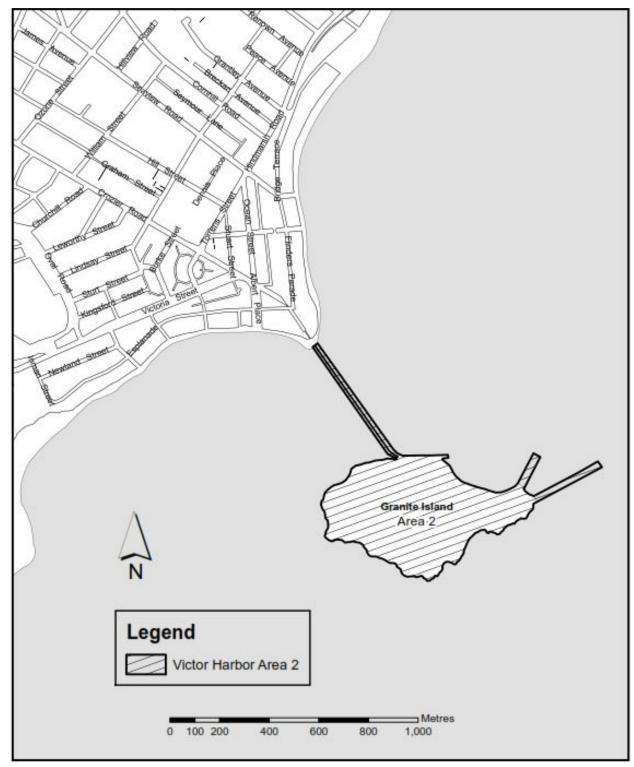
The area in and adjacent to Victor Harbor bounded as follows: commencing at the point at which the north-western boundary of Hindmarsh Road intersects the southern bank of the Hindmarsh River, then generally north-easterly along that bank of the Hindmarsh River to the low water mark of Encounter Bay, then generally south-westerly along the low water mark to the point at which it meets the northern boundary of the area defined in Schedule—Victor Harbor Area 3 (the prolongation in a straight line of the northernmost boundary of the bitumenised car parking area immediately to the north of the skating arena of the Victor Harbor Skate and Youth Park), then generally north- westerly, south-westerly and south-easterly around the northern, western and southern boundaries of that area back to the low water mark of Encounter Bay, then generally southerly along the low water mark to the eastern side of the causeway linking Granite Island to the mainland, then in a straight line by

the shortest route to the low water mark on the western side of the causeway, then generally westerly, south-westerly, southerly and south-westerly along the low water mark to the point at which it is intersected by the prolongation in a straight line of the south-western boundary of Harbour View Terrace, then north-westerly along that prolongation and boundary of Harbour View Terrace to the point at which it is intersected by the prolongation in a straight line of the north- western boundary of Kent Drive, then generally north-easterly, northerly and north- westerly along that prolongation and boundary of Kent Drive to the point at which it is intersected by the prolongation in a straight line of the south-eastern boundary of a foot bridge across the Inman River (being the foot bridge closest to the mouth of the river), then north-easterly along the line of that south-eastern boundary of the foot bridge across the river to the south-western boundary of the Victor Harbor Beachfront Holiday Park, then generally south-easterly and north-easterly along the boundary of the park to the south-western boundary of Inman Street, then north-westerly along that boundary of Inman Street and the prolongation in a straight line of that boundary to the north-western boundary of Victoria Street, then north-easterly along that boundary of Victoria Street to the south-western boundary of George Main Road, then north-westerly along that boundary of George Main Road to the northern bank of the Inman River, then westerly along that bank of the river to the point at which it is intersected by the prolongation in a straight line of the western boundary of Lot 57 of FP 20694, then north-westerly along that prolongation to the kerb line on the south-eastern side of Bay Road, then generally north-easterly along that kerb line to the kerb line on the south-western side of George Main Road, then in a straight line by the shortest route across George Main Road to the north-eastern boundary of that road, then south-easterly along that boundary of George Main Road to the north-western boundary of Victoria Street, then north-easterly along that boundary of Victoria Street to the southwestern boundary of Oval Road, then generally north-westerly along that boundary of Oval Road to the point at which it is intersected by the prolongation in a straight line of the northwestern boundary of Leworthy Street, then generally north-easterly along that prolongation and boundary of Leworthy Street, and the prolongation in a straight line of that boundary, to the north- eastern boundary of Crozier Road, then south-easterly along that boundary of Crozier Road to the north-western boundary of Acraman Street, then north-easterly along the north-western boundaries of Acraman Street and Carlyle Street to the point at which the north-western boundary of Carlyle Street intersects the north-eastern boundary of Cornhill Road, then south-easterly along that north-eastern boundary of Cornhill Road to the northwestern boundary of Hindmarsh Road, then north-easterly along that boundary of Hindmarsh Road to the north-eastern boundary of Peace Avenue, then north-westerly along that boundary of Peace Avenue to the south-eastern boundary of Broadway Terrace, then northeasterly along that boundary of Broadway Terrace to the south- western boundary of Renown Avenue, then south-easterly along that boundary of Renown Avenue to the north-western boundary of Hindmarsh Road, then generally north-easterly along that boundary of Hindmarsh Road to the point of commencement. The area includes the whole of any wharf, jetty, boat ramp, breakwater or other structure that extends below low water mark from within the area (as well as any area beneath such a structure), but does not include that part of the causeway to Granite Island that lies within the area to which the prohibition in Schedule—Victor Harbor Area 2 applies.



Area 2

The whole of Granite Island to low water mark, together with the whole of the causeway linking the mainland and Granite Island (apart from the part of the causeway above the low water mark on the mainland as well as any area beneath the causeway. In addition to the causeway, the area also includes the whole of any wharf, jetty, boat ramp, breakwater or other structure extending below low water mark from Granite Island, as well as any area beneath such a structure.



Schedule – Hayborough 2

1 – Extent of prohibition

The consumption of liquor is prohibited and the possession of liquor is prohibited.

2 – Period of prohibition

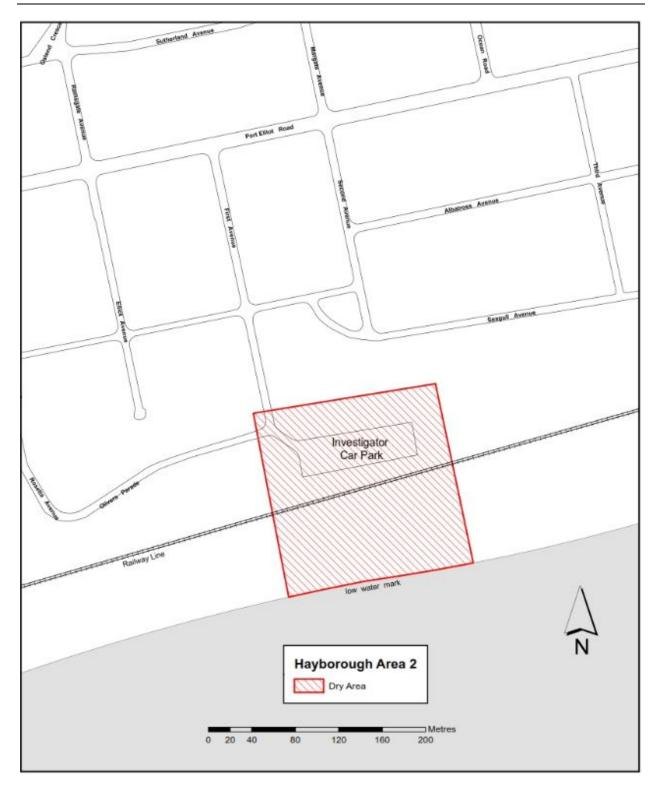
From 3pm on 31 December 2019 to 9am 1 January 2020.

3 – Description of area

Victor Harbor - Area 2

The area in and adjacent to Hayborough (being the area generally known as the Investigator car park, together with other land) bounded on the north by the southwesterly Prolongation in a straight line of the southern boundary of Lot 401DP 3207, on the east by the south-easterly prolongation in a straight line of the western boundary of that Lot, on the south by the low water mark of Encounter Bay and on the west by the eastern boundaries of Lots 1 and 2 DP 91118 and the south-easterly prolongation in a straight line of the 3207 and 5207 and 5207 boundary of Lot 2 DP 91118.

31 October 2019



Karen Rokicinski

Director Corporate & Customer Service City of Victor Harbor

Dated: 29 October 2019

DISTRICT COUNCIL OF CEDUNA

By-law made under the Local Government Act 1999

PERMITS AND PENALTIES BY-LAW 2019

By-Law No 1 of 2019

To provide for a permit system, set penalties for breaches of By-laws, provide for certain matters pertaining to liability and evidence, set regulatory requirements, clarify the construction of Council's By-laws and for related purposes.

Part 1 - Preliminary

1. Short Title

This By-law may be cited as the Permits and Penalties By-law 2019.

2. Commencement

This By-law will come into operation four months after the day on which it is published in the *Gazette* in accordance with Section 249(5) of the *Local Government Act 1999*.

3. Purpose

The objectives of this By-law are to provide for the good rule and government of the Council area, and for the convenience, comfort and safety of its community by:

- 3.1 creating a permit system for Council By-laws;
- 3.2 providing for the enforcement of breaches of Council By-laws and fixing penalties; and
- 3.3 clarifying the construction of Council By-laws.

4. Definitions

- 4.1 In any By-law of the Council, unless the contrary intention is clearly indicated:
 - 4.1.1 *authorised person* means a person appointed as an authorised person pursuant to Section 260 of the *Local Government Act 1999*;
 - 4.1.2 Council means the District Council of Ceduna;
 - 4.1.3 *drive* a vehicle means to be in control of the steering, movement or propulsion of the vehicle;
 - 4.1.4 *driver* of a vehicle means the person driving the vehicle;
 - 4.1.5 motor vehicle has the same meaning as in the Road Traffic Act 1961;

- 4.1.6 *notice in writing* includes, depending on the context, an email, letter, advertisement placed in a newspaper circulating in the area of the Council, information posted on Council's website, or information placed on a sign;
- 4.1.7 *person* includes a natural person, a body corporate or incorporated association;
- 4.1.8 *road* has the same meaning as in the *Local Government Act 1999*; and
- 4.1.9 vehicle has the same meaning as in the *Road Traffic Act 1961* and the *Australian Road Rules*.
- 4.2 In this By-law:
 - 4.2.1 owner has the same meaning as in the Road Traffic Act 1961; and
 - 4.2.2 *prescribed offence* means an offence against a By-law of the Council relating to the driving, parking or standing of vehicles.
- 5. Construction

Every By-law of the Council shall be subject to any Act of Parliament and Regulations made thereunder.

Part 2 – Permits

6. Council may grant permits

If any By-law of the Council states that a person needs a 'permit' or 'permission' to do a specified thing, then the following provisions apply:

- 6.1 The person seeking the grant of permission must submit a written application to the Council in the form (if any) and accompanied by the fee (if any) prescribed by the Council.
- 6.2 The Council may:
 - 6.2.1 attach conditions to the permit;
 - 6.2.2 change or revoke a condition, by notice in writing; or
 - 6.2.3 add new conditions, by notice in writing.
- 6.3 A person who holds a permit must comply with every condition attached to it. Failure to do so constitutes a breach of this By-law.
- 6.4 The Council may revoke a permit, by notice in writing, if:
 - 6.4.1 the holder of the permit fails to comply with a condition attached to it; or
 - 6.4.2 the permit is of a continuing nature, and the Council has reasonable grounds for revoking it.

6.5 The Council may, by resolution, fix, vary or revoke fees or charges for the granting of a permit to do a specified thing.

Part 3 – Enforcement

7. Penalties

- 7.1 A person who contravenes, or fails to comply with any By-law of the Council is guilty of an offence and is liable to a maximum penalty, being the maximum penalty referred to in the *Local Government Act 1999*, which may be fixed for offences against a By-law.
- 7.2 A person who is convicted of an offence against any By-law of the Council in respect of a continuing act or omission is liable, in addition to the penalty otherwise applicable, to a further penalty, being the maximum penalty referred to in the *Local Government Act 1999* which may be fixed for offences of a continuing nature against a By-law.

8. Liability of vehicles owners and expiation of certain offences

- 8.1 Without derogating from the liability of any other person, but subject to this clause, if a vehicle is involved in a prescribed offence, the owner of the vehicle is guilty of an offence and liable to the same penalty as is prescribed for the principal offence and the explaint fee that is fixed for the principal offence applies in relation to an offence against this clause.
- 8.2 The owner and driver of a vehicle are not both liable through the operation of this clause to be convicted of an offence arising out of the same circumstances, and consequently conviction of the owner exonerates the driver and conversely conviction of the driver exonerates the owner.
- 8.3 An explation notice or explation reminder notice given under the *Explation of Offences Act 1996* to the owner of a vehicle for an alleged prescribed offence involving the vehicle must be accompanied by a notice inviting the owner, if they were not the driver at the time of the alleged prescribed offence, to provide the Council or officer specified in the notice, within the period specified in the notice, with a statutory declaration:
 - 8.3.1 setting out the name and address of the driver; or
 - 8.3.2 if they had transferred ownership of the vehicle to another prior to the time of the alleged offence and has complied with the *Motor Vehicles Act 1959* in respect of the transfer setting out details of the transfer (including the name and address of the transferee).
- 8.4 Before proceedings are commenced against the owner of a vehicle for an offence against this section involving the vehicle, the complainant must send the owner a notice:
 - 8.4.1 setting out particulars of the alleged prescribed offence; and
 - 8.4.2 inviting the owner, if he or she was not the driver at the time of the alleged prescribed offence, to provide the complainant, within 21 days of the date of the notice, with a statutory declaration setting out the matters referred to in sub-clause 8.3.

- 8.5 Sub-clause 8.4 does not apply to:
 - 8.5.1 proceedings commenced where an owner has elected under the *Expiation of Offences Act 1996* to be prosecuted for the offence; or
 - 8.5.2 proceedings commenced against an owner of a vehicle who has been named in a statutory declaration under this section as the driver of the vehicle.
- 8.6 Subject to sub-clause 8.7, in proceedings against the owner of a vehicle for an offence against this sub-clause, it is a defence to prove:
 - 8.6.1 that, in consequence of some unlawful act, the vehicle was not in the possession or control of the owner at the time of the alleged prescribed offence; or
 - 8.6.2 that the owner provided the complainant with a statutory declaration in accordance with an invitation under this clause.
- 8.7 The defence in sub-clause 8.6.2 does not apply if it is proved that the owner made the declaration knowing it to be false in a material particular.
- 8.8 lf:
 - 8.8.1 an expiation notice is given to a person named as the alleged driver in a statutory declaration under this sub-clause; or
 - 8.8.2 proceedings are commenced against a person named as the alleged driver in such a statutory declaration,

the notice or information, as the case may be, must be accompanied by a notice setting out particulars of the statutory declaration that named the person as the alleged driver.

8.9 The particulars of the statutory declaration provided to the person named as the alleged driver must not include the address of the person who provided the statutory declaration.

9. Evidence

In proceedings for a prescribed offence, an allegation in an information that:

- 9.1 a specified place was a road or local government land; or
- 9.2 a specified vehicle was driven, parked or left standing in a specified place; or
- 9.3 a specified vehicle was parked or left standing for the purposes of soliciting business from a person or offering or exposing goods for sale; or
- 9.4 a specified place was not formed or otherwise set aside by the Council for the purposes of the driving, parking or standing of vehicles; or
- 9.5 a specified person was an authorised person; or
- 9.6 a specified provision was a condition of a specified permit granted under clause 6 of this By-law; or

- 9.7 a specified person was the owner or driver of a specified vehicle; or
- 9.8 a person named in a statutory declaration under clause 8 of this By-law for the prescribed offence to which the declaration relates was the driver of the vehicle at the time at which the alleged offence was committed; or
- 9.9 an owner or driver of a vehicle for a prescribed offence was given notice under clause 8 of this By-law on a specified day,

is proof of the matters so alleged in the absence of proof to the contrary.

Part 4 – Miscellaneous

10. Revocation

Council's *By-law No. 1 – Permits and Penalties*, published in the *Gazette* on 8 August 2013, is revoked on the day on which this By-law comes into operation.

The foregoing By-law was duly made and passed at a meeting of the District Council of Ceduna held on the 16th day of October 2019 by an absolute majority of the members for the time being constituting the Council, there being at least two thirds of the members present.

Mr Geoffrey Moffatt Chief Executive Officer

DISTRICT COUNCIL OF CEDUNA

By-law made under the Local Government Act 1999

MOVEABLE SIGNS BY-LAW 2019

By-Law No 2 of 2019

To set standards for moveable signs on roads, to provide conditions for and the placement of such signs, to protect safety and to protect or enhance the amenity of the area of the Council.

Part 1 - Preliminary

1. Short Title

This By-law may be cited as the Moveable Signs By-law 2019.

2. Commencement

This By-law will come into operation four months after the day on which it is published in the *Gazette* in accordance with Section 249(5) of the Act.

3. Purpose

The objectives of this By-law is to set standards for moveable signs on roads and Local Government land:

- 3.1 to protect the comfort and safety of road users and members of the public;
- 3.2 to enhance the amenity of roads and surrounding parts of the Council area;
- 3.3 to prevent nuisances occurring on roads;
- 3.4 to prevent unreasonable interference with the use of a road; and
- 3.5 for the good rule and government of the Council area.

4. Definitions

In this By-law:

- 4.1 **banner** means a moveable sign constituted of a strip of cloth, plastic or other material hung or attached to a pole, fence or other structure;
- 4.2 **business premises** means premises from which a business is being conducted;
- 4.3 footpath means:

- 4.3.1 a footway, lane or other place made or constructed for the use of pedestrians; or
- 4.3.2 that part of road between the property boundary of the road and the edge of the carriageway on the same side as that boundary;
- 4.4 moveable sign has the same meaning as the Local Government Act 1999;
- 4.5 road has the same meaning as in the Local Government Act 1999;
- 4.6 road related area has the same meaning as in the Road Traffic Act 1961; and
- 4.7 vehicle has the same meaning as in the Road Traffic Act 1961.

Part 2 – Provisions Applicable to Moveable Signs

5. Design and construction

A moveable sign displayed on a road must:

- 5.1 be of a kind known as an 'A' frame or sandwich board sign, an 'inverted 'T'' sign or a flat sign, a 'tear drop' sign, a banner, or, with the permission of the Council, a sign of some other kind;
- 5.2 be designed, constructed and maintained in good condition so as not to present a hazard to any member of the public;
- 5.3 be of strong construction so as to be stable when in position and to be able to keep its position in adverse weather conditions;
- 5.4 not contain any sharp or jagged edges or corners;
- 5.5 not be unsightly or offensive in appearance or content;
- 5.6 be constructed of timber, cloth, metal, plastic or plastic coated cardboard, or a mixture of such materials;
- 5.7 not contain flashing lights or be illuminated internally;
- 5.8 subject to paragraph 5.9, not be more than 1 metre high, 600mm wide and 600mm deep;
- 5.9 in the case of a 'tear drop' sign, not be more than 2.4 metres high, 600mm wide and 600mm deep;
- 5.10 be stable when in position;
- 5.11 in the case of an 'A' frame or sandwich board sign:
 - 5.11.1 be hinged or joined at the top;
 - 5.11.2 be of such construction that its sides shall be securely fixed or locked in position when erected; and
 - 5.11.3 not have a base area in excess of 0.6 square metres; and

31 October 2019

5.12 in the case of an 'inverted 'T" sign, contain no struts or supports that run between the display area and the base of the sign.

6. Appearance

A moveable sign must, in the opinion of an authorised person:

- 6.1 be painted or otherwise detailed in a competent and professional manner;
- 6.2 be aesthetically appealing, legible and simply worded to convey a precise message;
- 6.3 be of such design and contain such colours as are compatible with the architectural design of the premises adjacent to the sign, and which relate well to the townscape and overall amenity of the locality in which it is situated and not detract from or conflict with traffic, safety or direction signs or signals; and
- 6.4 contain combinations of colour and typographical styles which blend in with and reinforce the heritage qualities of the locality and the buildings where it is situated.

7. Banners

A banner must:

- 7.1 only be displayed on a road, footpath or road related area;
- 7.2 be securely fixed to a pole, fence or other structure so that it does not hang loose or flap;
- 7.3 not be attached to any building, structure, fence, vegetation or other item owned by the Council on a road, or other improvement to a road owned by the Council;
- 7.4 not be displayed more than one month before and two days after the event it advertises;
- 7.5 not be displayed for a continuous period of more than one month and two days in any twelve month period; and
- 7.6 not exceed 3m² in size.
- 8. Placement

A moveable sign displayed on a road must:

- 8.1 not be placed anywhere except on the footpath;
- 8.2 be set back from the kerb by no less than 500mm;
- 8.3 where there is no kerb to define the footpath area, be set back from the edge of the carriageway by no less than 500mm;

- 8.4 in the case of a flat sign, the message of which only contains newspaper headlines and the name of a newspaper, be in line with and against the business to which it relates;
- 8.5 be no less than 1.5 metres from any structure, property boundary, fixed object, tree, bush, plant or other moveable sign;
- 8.6 be adjacent to the premises of the business to which it relates;
- 8.7 not be placed on a sealed part of any footpath area unless the sealed part is wide enough to contain the sign and still leave a clear thoroughfare of at least 1.5 metres;
- 8.8 not be placed within 10 metres of the corner of a road;
- 8.9 not be placed within 10 metres of an intersection of a road;
- 8.10 not be placed on a landscaped area, other than on landscaping that comprises only lawn;
- 8.11 not be placed on a designated parking area or within 1 metre of an entrance to or exit from premises;
- 8.12 not be placed on a footpath adjacent to a bus stop, loading zone or taxi rank; and
- 8.13 not unreasonably restrict the use of the footpath area.

9. Restrictions

A moveable sign displayed on a road must:

- 9.1 only display material which advertises a business being conducted on commercial premises adjacent to the sign or the products available from that business;
- 9.2 be limited in number to one moveable sign per business premises;
- 9.3 only be displayed when the business to which it relates is open to the public;
- 9.4 be securely fixed in position such that it cannot be blown over or swept away;
- 9.5 not be placed in such a position or in such circumstances that the safety of any user of the road is at risk;
- 9.6 not be displayed during the hours of darkness unless it is in a clearly lit area and is clearly visible;
- 9.7 not be displayed on, attached, or adjacent to a vehicle that is parked on a road primarily for the purpose of advertising or offering for sale a product (including the vehicle) or business to which the sign relates; and
- 9.8 not to be displayed on a median strip, traffic island or on a carriageway of a street or road.

31 October 2019

Part 3 – Enforcement

- 10. Removal of non-complying moveable signs
 - 10.1 An authorised person may order the owner of a sign to remove the sign from the road if:
 - 10.1.1 the design or construction of a moveable sign that has been placed on a road does not comply with a requirement of this By-law; or
 - 10.1.2 the positioning of a moveable sign does not comply with a requirement of this By-law; or
 - 10.1.3 any other relevant requirement of this By-law is not complied with; or
 - 10.1.4 the moveable sign unreasonably:
 - 10.1.4.1 restricts the use of the road; or
 - 10.1.4.2 endangers the safety of members of the public.
 - 10.2 A person must comply with an order of an authorised person made pursuant to subparagraph 10.1 of this By-law.
 - 10.3 If the authorised person cannot find the owner, or the owner fails to comply immediately with the order of an authorised person, the authorised person may remove and dispose of the moveable sign.
 - 10.4 The owner or other person entitled to recover a moveable sign removed pursuant to subparagraph 10.3 of this By-law must pay to the Council any reasonable costs incurred by the Council in removing, storing and attempting to dispose of the moveable sign before being entitled to recover the moveable sign.

11. Removal of complying moveable signs

- 11.1 The owner of, or other person responsible for, a moveable sign must remove or relocate the moveable sign at the request of an authorised person if, in the reasonable opinion of that authorised person, and notwithstanding compliance with this By-law, there is any hazard or obstruction or there is likely to be a hazard or obstruction arising out of the location of the moveable sign.
- 11.2 The owner of, or other person responsible for, a moveable sign must remove or relocate the moveable sign at the request of an authorised person for the purpose of special events, parades, road works or in any other circumstances which, in the reasonable opinion of the authorised person, requires relocation or removal of the moveable sign to protect public safety or to protect or enhance the amenity of a particular locality.

Part 4 – Miscellaneous

12. Specified exemptions

12.1 This By-law does not apply to a moveable sign which:

- 12.1.1 is a moveable sign that is placed on a public road pursuant to an authorisation under the *Local Government Act* 1999 or another Act;
- 12.1.2 directs people to the open inspection of any land or building that is available for purchase or lease;
- 12.1.3 directs people to a garage sale that is being held on residential premises, provided that no more than six such signs are displayed at any one time in relation to a particular garage sale;
- 12.1.4 directs people to a charitable function;
- 12.1.5 is related to a State or Commonwealth election and is displayed during the period commencing at 5.00pm on the day before the day of the issue of writ or writs for the election and ending at the close of polls on polling day;
- 12.1.6 is related to an election held under the *Local Government Act* 1999 or the *Local Government (Elections) Act* 1999 and is displayed during the period commencing four weeks immediately before the date that has been set for polling day and ending at the close of voting on polling day;
- 12.1.7 is related to a referendum and is displayed during the course and for the purpose of that referendum;
- 12.1.8 is displayed with permission of the Council and in accordance with any conditions attached to that permission; or
- 12.1.9 is a sign of a class prescribed in regulations.
- 12.2 Paragraphs 9.1, 9.2 and 9.3 of this By-law do not apply to a flat sign containing only the banner or headlines of a newspaper or magazine.

13. Prohibition

- 13.1 The Council may, by resolution, prohibit the display of moveable signs on a road or part of road subject to this paragraph.
- 13.2 A resolution made by the Council under subparagraph 13.1 may prohibit the display of moveable signs absolutely, or at particular times or on particular days.
- 13.3 The Council may only make a resolution under subparagraph 13.1 if, in the opinion of the Council, the display of movable signs on the road would endanger the safety of road users or otherwise be unsuitable.
- 13.4 Notwithstanding any other paragraph of this By-law, a person must not display a moveable sign on a road or part of a road contrary to a prohibition made by the Council under this paragraph.

14. Revocation

Council's *By-law No 2 – Moveable Signs*, published in the *Gazette* on 8 August 2013, is revoked on the day on which this By-law comes into operation.

The foregoing By-law was duly made and passed at a meeting of the District Council of Ceduna held on the 16th day of October 2019 by an absolute majority of the members for the time being constituting the Council, there being at least two thirds of the members present.

Mr Geoffrey Moffatt Chief Executive Officer

DISTRICT COUNCIL OF CEDUNA

By-law made under the Local Government Act 1999

LOCAL GOVERNMENT LAND BY-LAW 2019

By-Law No. 3 of 2019

For the management and regulation of the use of and access to all land vested in or under the control of Council, including the prohibition and regulation of particular activities on local government land and related purposes.

Part 1 - Preliminary

1. Short Title

This By-law may be cited as the Local Government Land By-law 2019.

2. Commencement

This By-law will come into operation four months after the day on which it is published in the *Gazette* in accordance with Section 249(5) of the Act.

3. Purpose

The objectives of this By-law are to regulate the access to and use of local government land (other than roads), and certain public places:

- 3.1 to prevent and mitigate nuisances;
- 3.2 to prevent damage to local government land;
- 3.3 to protect the convenience, comfort and safety of members of the public;
- 3.4 to enhance the amenity of the Council area; and
- 3.5 for the good rule and government of the area.

4. Interpretation

In this By-law:

- 4.1 *adjacent land* has the same meaning as in the *Harbors and Navigation Act* 1993;
- 4.2 animal includes birds, insects and fish;
- 4.3 boat includes a raft, canoe, personal watercraft or any other similar device;

- 4.4 **boat harbour** means any local government land, adjacent land or subjacent land declared by the Council to constitute a boat harbour for the purposes of this By-law;
- 4.5 boat ramp launching basin means any local government land, adjacent land or subjacent land declared by the Council to constitute a boat ramp launching basin for the purposes of this By-law;
- 4.6 **boat ramp parking area** means any local government land declared by the Council to constitute a boat ramp parking area for the purposes of this By-law;
- 4.7 *camp* includes setting up a camp, or causing or allowing a tent, sleeping bag, caravan or motor home to remain on land for the purpose of staying overnight whether or not any person is in attendance or sleeps on the land;
- 4.8 children's playground means any enclosed area in which there is equipment, apparatus or other installed devices for the purpose of children's play (or within 5 metres of such devices if there is no enclosed area);
- 4.9 *coastal slope or cliff and sand dune* means the sand dunes, coastal slopes, cliffs and other geomorphologic coastal forms under the care, control and management of Council;
- 4.10 *community garden* means an area of land set aside by the Council for the purposes of being gardened collectively by a group of people;
- 4.11 e-cigarette means:
 - 4.11.1 a device that is designed to generate or release an aerosol or vapour for inhalation by its user in a manner similar to the inhalation of smoke from an ignited tobacco product; or
 - 4.11.2 a device of a kind resolved by the Council and notified by notice in the *Gazette* to be an e-cigarette;
- 4.12 *effective control* means a person exercising effective control of an animal either:
 - 4.12.1 by means of a physical restraint; or
 - 4.12.2 by command, the animal being in close proximity to the person and the person being able to see the animal at all times;
- 4.13 *electoral matter* has the same meaning as in the *Electoral Act 1985* provided that such electoral matter is not capable of causing physical damage or injury to any person within its immediate vicinity;
- 4.14 *emergency worker* has the same meaning as in the *Road Traffic (Road Rules Ancillary and Miscellaneous Provisions) Regulations 2014*;
- 4.15 *foreshore* means land extending from the edge of any navigable waterway or body of water in the Council's area to the nearest road or section boundary or for a distance of 50 metres (whichever is lesser);

- 4.16 *funeral ceremony* means a ceremony only (i.e. a memorial service) and does not include a burial;
- 4.17 *inflatable castle* includes a bouncy castle, jumping castle and any other inflatable structure used for recreational purposes;
- 4.18 *liquor* has the same meaning as defined in the *Liquor Licensing Act* 1997;
- 4.19 local government land:
 - 4.19.1 has the same meaning as in the Local Government Act 1999; and
 - 4.19.2 in paragraphs 5.10, 5.11 and 6.2 includes any adjacent land and subjacent land,

but does not include any road;

- 4.20 *Iow water mark* means the shoreline water level at the lowest meteorological tide;
- 4.21 *marina* means any local government land, adjacent land or subjacent land declared by the Council to constitute a marina for the purposes of this By-law;
- 4.22 *motor home* means a recreational self-contained vehicle which is not a caravan and includes electrical and plumbing facilities;
- 4.23 offensive includes threatening, abusive, insulting or annoying behaviour and offend has a complimentary meaning;
- 4.24 open container means a container which:
 - 4.24.1 after the contents thereof have been sealed at the time of manufacture and:
 - 4.24.1.1 being a bottle, has had its cap, cork or top removed (whether or not it has since been replaced);
 - 4.24.1.2 being a can, it has been opened or punctured;
 - 4.24.1.3 being a cask, has had its tap placed in a position to allow it to be used;
 - 4.24.1.4 being any form of container, it has been opened, broken, punctured or manipulated in such a way as to allow access to the contents thereof; or
 - 4.24.2 is a flask, glass or mug or other container used for drinking purposes;
- 4.25 organised competition or sport does not include social play;
- 4.26 *personal watercraft* means a device that:
 - 4.26.1 is propelled by a motor; and
 - 4.26.2 has a fully enclosed hull; and

- 4.26.3 is designed not to retain water if capsized; and
- 4.26.4 is designed to be operated by a person who sits astride, stands, or kneels on the device,

and includes the device commonly referred to as a jet ski;

- 4.27 smoke means:
 - 4.27.1 in relation to a tobacco product, smoke, hold, or otherwise have control over, an ignited tobacco product; or
 - 4.27.2 in relation to an e-cigarette, to inhale from, hold or otherwise have control over, an e-cigarette that is in use;
- 4.28 *subjacent land* has the same meaning as in the *Harbors and Navigation Act* 1993;
- 4.29 tobacco product has the same meaning as in the Tobacco and E-Cigarette Products Act 1997;
- 4.30 traffic control device has the same meaning as in the Road Traffic Act 1961;
- 4.31 *variable message sign* includes a permanent, portable or vehicle mounted electronic sign (except when the sign is used as a traffic control device);
- 4.32 *vulnerable person* means a person whose parent or guardian reasonably believes requires supervision or care;
- 4.33 *waters* means any body of water including a pond, lake, river, creek or wetlands under the care, control and management of the Council;
- 4.34 wharf means any structure on local government land, adjacent land or subjacent land declared by the Council to constitute a wharf for the purposes of this By-law.

Part 2 – Management of Local Government Land

5. Activities requiring permission

A person must not on any local government land, without the permission of the Council:

5.1 Advertising

display any sign for the purpose of commercial advertising other than a moveable sign which is displayed in accordance with the *Moveable Signs By-law 2019*;

5.2 Aircraft

subject to the *Civil Aviation Act 1988*, land any aircraft on, or take off any aircraft from any land excluding the Ceduna Airport;

31 October 2019

5.3 Amplification

use an amplifier or other device, whether mechanical or electrical, for the purpose of amplifying sound to the public;

5.4 Animals

- 5.4.1 cause or allow any animal to stray onto, move over, graze or be left unattended;
- 5.4.2 cause or allow any animal to enter, swim, bathe or remain in any waters located on local government land to which the Council has resolved this subparagraph shall apply;
- 5.4.3 lead or drive a horse, cattle sheep or goat, except where the Council has set aside a track or other area for use by or in connection with an animal of that kind;

5.5 Annoyance

do anything likely to offend or unreasonably interfere with any other person:

- 5.5.1 using that land; or
- 5.5.2 occupying nearby premises,

by making an unreasonable noise in the circumstances or creating a disturbance of the peace;

5.6 Aquatic life

introduce any non-native aquatic life to any waters;

5.7 Athletic, fitness and ball sports

- 5.7.1 promote, organise or take part in any organised athletic sport or fitness activity;
- 5.7.2 play any organised competition sport;
- 5.7.3 play or practise the game of golf;

5.8 Attachments

attach anything to a tree, plant, structure or fixture on local government land;

5.9 Bees

place, or allow to remain, any bee hive;

5.10 Boats, boat ramps and marinas

Subject to the provisions of the *Harbors and Navigation Act 1993* and the *Marine Safety (Domestic Commercial Vessel) National Law*:

- 5.10.1 launch or retrieve a boat to or from any waters where the Council has determined that this subparagraph applies;
- 5.10.2 launch or retrieve a boat from any boat ramp to which the Council has determined this subparagraph applies other than in accordance with any conditions specified on a sign or signs erected in the vicinity of the boat ramp, including (but not limited to) conditions which may restrict the type of boat that may be launched from that boat ramp;
- 5.10.3 moor a boat in any waters or to local government land to which the Council has determined this subparagraph applies;
- 5.10.4 moor any boat on or to local government land, other than in accordance with any time limits and other conditions (if any) determined by resolution of the Council and contained in any signage erected in the vicinity;
- 5.10.5 allow a boat to be moored at any berth in a marina;
- 5.10.6 allow a boat to be berthed alongside a wharf in a marina;
- 5.10.7 allow a boat to be moored in a boat ramp launching basin;
- 5.10.8 stay overnight on a boat moored in a marina, boat ramp launching basin or boat ramp parking area;
- 5.10.9 undertake major repairs to a moored boat in a marina;
- 5.10.10 undertake minor repairs to a moored boat in a marina, other than minor repairs carried out within the confines of the boat itself and between the hours of 7am and 8pm Monday to Saturday only;
- 5.10.11 use angle grinders, sand blasters or other electrical power tools or welding equipment on a boat in a marina, boat ramp launching basin or boat ramp parking area, except for minor maintenance work;
- 5.10.12 hire out a boat or otherwise use a boat for commercial purposes; or
- 5.10.13 hire out a boat on or from the foreshore.
- 5.10.14 jump, dive or swim from any boat ramp or similar type of infrastructure;
- 5.10.15 allow a vehicle to remain stationary on a boat ramp longer than is reasonably necessary to launch or retrieve a boat;

5.11 Boat harbours

- 5.11.1 intentionally interfere with any of the moorings in a boat harbour;
- 5.11.2 anchor or moor a boat in a boat harbour in a manner that causes the boat to obstruct the entrance to the harbour;
- 5.11.3 throw, discharge, or place any marine offal or waste, sewerage, food waste or other rubbish of any kind, into waters or surrounds of a boat harbour;

- 5.11.4 fish, swim, dive, scuba dive, or snorkel in a boat harbour or conduct or participate in any water sport in a boat harbour; or
- 5.11.5 handle any fuel or dangerous or flammable substance in such a manner that may expose a person or property to damage;

5.12 Camping and tents

- 5.12.1 camp or stay overnight, other than in an area which has been set aside by the Council for camping purposes and, in accordance with any conditions that may be determined by resolution of the Council and contained in any signage erected thereon;
- 5.12.2 erect any tent, booth, marquee or other structure for the purpose of habitation on any land to which the Council has determined this subparagraph applies; or
- 5.12.3 camp on any land for longer than any time period that the Council has resolved applies;

5.13 Canvassing and preaching

preach, canvass, harangue or otherwise solicit for religious purposes except on any land or part thereof where the Council has, by resolution, determined this restriction shall not apply;

5.14 Burials and Memorials

- 5.14.1 bury or inter any human or animal remains;
- 5.14.2 erect any memorial;

5.15 Closed lands

enter or remain on any part of local government land:

- 5.15.1 at any time during which the Council has declared that part to be closed to the public and which closure is indicated by a sign on or adjacent to that land to that effect;
- 5.15.2 where land is enclosed with fences and/or walls and gates, at any time when the gates have been closed and locked; or
- 5.15.3 where admission charges are payable to enter without paying those charges;

5.16 Dead animals

dispose of any dead animals or part thereof in any Council rubbish bin unless the Council has designated the bin for that purpose by the erection of a sign or signs;

5.17 Defacing property

deface, paint, spray, write, cut names, letters or make marks on any tree, rock, gate, fence, building, sign, bridge or other property of the Council;

5.18 Distributing

distribute any handbill, book, notice, leaflet, or other printed matter to any bystander, passer-by or other person;

5.19 Donations

ask for, receive or indicate that he or she desires, a donation of money or any other thing;

5.20 Encroachment

erect or place any fencing, posts or other structures or any other items or substances so as to encroach onto the land;

5.21 Entertaining

- 5.21.1 sing, busk or play a recording or musical instrument for the purpose of, or so as to appear to be for the purpose of, entertaining others whether or not receiving money;
- 5.21.2 conduct or hold any concert, festival, show, public gathering, circus, meeting, performance or other similar activity;

5.22 Filming

conduct or participate in any filming where the filming is for a commercial purpose;

5.23 Fires

light any fire except:

- 5.23.1 in a place provided or approved by the Council for that purpose; or
- 5.23.2 in a portable barbecue, as long as the barbecue is used in an area that is clear of flammable material for a distance of at least four metres; and
- 5.23.3 in accordance with the Fire and Emergency Services Act 2005;
- 5.24 Fireworks

ignite, explode, discharge or use any fireworks or rockets;

5.25 Flora and fauna

subject to the *Native Vegetation Act 1991* and the *National Parks and Wildlife Act 1972*:

- 5.25.1 damage, pick, disturb, interfere with or remove any plant or flower;
- 5.25.2 lead or drive any animal, or stand or walk, on any flower bed or garden plot;
- 5.25.3 deposit, dig, damage, disturb, interfere with or remove any soil, stone, wood, clay, gravel, pebbles, timber, bark or any part of the land;
- 5.25.4 take, interfere with, tease, harm or disturb any animal, bird or marine creature or the eggs or young of any animal, bird or marine creature;
- 5.25.5 pick, collect, take, interfere with or disturb any fruit, nuts, berries or native seeds;
- 5.25.6 disturb, interfere with or damage any burrow, nest or habitat of any animal or bird;
- 5.25.7 use, possess or have control of any device for the purpose of killing or capturing any animal, bird or marine creature;

5.26 Interference with land

interfere with, alter or damage the land (including a building, structure or fixture located on the land) including:

- 5.26.1 altering the construction or arrangement of the land to permit or facilitate access from an adjacent property;
- 5.26.2 erecting or installing a structure in, on, across, under or over the land;
- 5.26.3 changing or interfering with the construction, arrangement or materials of the land;
- 5.26.4 planting a tree or other vegetation on the land, interfering with the vegetation on the land or removing vegetation from the land; or
- 5.26.5 otherwise use the land in a manner contrary to the purpose for which the land was designed to be used;
- 5.27 Levying charges

levy or collect a fee or charge for admission to any part of local government land;

5.28 Liquor

excepting sealed containers, consume, carry or be in possession or charge of any liquor in an open container (provided the land constitutes a park or reserve) except on premises in respect of which a licence is in force pursuant to the *Liquor Licensing Act 1997*;

5.29 Model aircraft, drones, boats and cars

subject to the Civil Aviation Act 1988:

- 5.29.1 fly or operate a model aircraft or drone aircraft, boat or remote control vehicle in a manner which may cause injury or discomfort to a person on or in the vicinity of local government land or detract from or be likely to detract from another person's lawful use of and enjoyment of the land; or
- 5.29.2 fly or operate a model aircraft or drone aircraft, boat or remote control vehicle on any local government land to which the Council has resolved this subparagraph applies;

5.30 Overhanging articles or displaying personal items

suspend or hang any article or thing from any building, verandah, pergola, post or other structure on local government land where it might present a nuisance or danger to any person using local government land or be of an unsightly nature;

5.31 Playing area

use or occupy a playing area:

- 5.31.1 in such a manner as to damage or be likely to damage the surface of the playing area or infrastructure (above and under ground level);
- 5.31.2 in a manner contrary to the purpose for which the playing area was intended to be used or occupied; or
- 5.31.3 contrary to directions of the Council made by resolution and indicated on a sign displayed adjacent to the playing area;

5.32 Pontoons

install or maintain a pontoon or jetty in any waters;

5.33 Removing soil

carry away or remove any soil, sand, clay, timber, stones, pebbles, gravel, other organic or inorganic materials or any part of the land;

5.34 Repairs to vehicles

perform the work of repairing, washing, painting, panel beating or other work of any nature on or to any vehicle, except running repairs in the case of breakdown;

5.35 Ropes

place a buoy, cable, chain, hawser, rope or net in or across any waters;

5.36 Rubbish dumps and rubbish bins

remove, dispense, take away or interfere with any rubbish (including bottles, newspapers, cans, containers or packaging) that has been discarded:

- 5.36.1 in a Council rubbish bin;
- 5.36.2 in a Council rubbish dump;

5.37 Smoking

- 5.37.1 smoke tobacco or any other substance in any building;
- 5.37.2 smoke tobacco or any other substance on any local government land or part thereof to which the Council has resolved this subparagraph shall apply;
- 5.38 Swimming and aquatic activity

subject to the provisions of the *Harbors and Navigation Act 1993* swim in, bathe or enter any waters except:

- 5.38.1 in waters comprising the sea;
- 5.38.2 in an area which the Council has determined may be used for such purposes and in accordance with any conditions that the Council may have determined by resolution apply to such use;
- 5.39 Trading

sell, buy, offer or display anything for sale;

5.40 Use of Water

use any water provided by the Council for the purposes of:

- 5.40.1 washing any vehicle, boat or trailer;
- 5.40.2 washing any animal; or
- 5.40.3 washing or showering any person,

unless the Council has determined the water may be used for such purpose as indicated by a nearby sign;

- 5.41 Vehicles
 - 5.41.1 drive or propel any vehicle on local government land unless on an area or road that is constructed or set aside by the Council for that purpose;
 - 5.41.2 promote, organise or take part in a race, test or trial of any kind in which vehicles take part, except on an area properly constructed for that purpose;
 - 5.41.3 perform the work of repairing, washing, painting, panel beating or other work of any nature on or to any vehicle, except for running repairs in the case of breakdown;

5.42 Weddings, funerals or special events

- 5.42.1 hold, conduct or participate in a marriage ceremony, funeral or special event; or
- 5.42.2 erect a marquee, stage or structure for the purpose of holding or conducting a wedding, funeral or special event.

6. Prohibited activities

A person must not on any local government land:

- 6.1 Animals
 - 6.1.1 cause or allow any animal to enter, swim, bathe or remain in any waters to the inconvenience, annoyance or danger of any other person bathing or swimming;
 - 6.1.2 cause or allow an animal to damage a flowerbed, garden plot, tree, lawn or like thing or place;
 - 6.1.3 lead, herd or exercise a horse in such manner as to cause a nuisance or endanger the safety of a person;
 - 6.1.4 allow any animal under that person's control to defecate on the land, unless the person immediately removes the faeces and disposes of them in a lawful and suitable manner;

6.2 Boat ramps, marinas and boat ramp parking areas

constituting a boat ramp, marina or boat ramp parking area:

- 6.2.1 undertake any offensive activities;
- 6.2.2 create any unnecessary noise or disturbance, including by operating a boat engine unnecessarily whilst the boat is stationary;
- 6.2.3 carry out any spray painting;
- 6.2.4 chip paint and rust on any boat;
- 6.3 Fishing

fish in any waters to which the Council has determined this subparagraph applies;

6.4 Glass

wilfully break any glass, china or other brittle material;

6.5 Interference with permitted use

interrupt, disrupt or interfere with any person's use of parks or reserves for which permission has been granted;

31 October 2019

6.6 Missiles

throw, roll or discharge any stone, substance or missile to the danger of any person or animal;

6.7 Obstruction

obstruct:

- 6.7.1 any footpath or bicycle track;
- 6.7.2 any door, entrance, stairway or aisle in any building; or
- 6.7.3 any gate or entrance;

6.8 Playing games

play or practise a game:

- 6.8.1 which is likely to cause damage to the land or anything on it;
- 6.8.2 in any area where a sign indicates that the game is prohibited;

6.9 Sand dunes, coastal slopes and cliffs

- 6.9.1 destabilise sand on a sand dune, coastal slope or cliff so as to cause it to unnecessarily mass waste down slope;
- 6.9.2 destroy, remove or cause interference to live or dead vegetation within a sand dune, coastal slope or coastal cliffs;
- 6.9.3 introduce non-indigenous flora and fauna;
- 6.9.4 dump or dispose any material in the sand dunes or down coastal slopes or coastal cliffs;

6.10 Smoking

smoke tobacco or any other substance:

- 6.10.1 in any building or part of any building; or
- 6.10.2 on any land to which this subparagraph applies;

6.11 Solicitation

tout or solicit customers for the parking of vehicles or for any other commercial purpose;

6.12 Spitting

spit onto any land or any structure, building or object on or attached to land;

6.13 Toilets

in any public convenience:

- 6.13.1 urinate other than in a urinal or pan or defecate other than in a pan set apart for that purpose;
- 6.13.2 smoke tobacco or any other substance;
- 6.13.3 deposit anything in a pan, urinal or drain which is likely to cause a blockage;
- 6.13.4 use it for a purpose for which it was not designed or constructed;
- 6.13.5 enter any gender specific public convenience unless they are of the specific gender indicated on a sign located on the public convenience, except:
 - 6.13.5.1 where a vulnerable person is escorted into the gender specific toilet facility of their caregiver, parent or guardian;
 - 6.13.5.2 for the purpose of providing assistance to a disabled person;

6.14 Use of equipment

use any item of equipment and/or facilities or other Council property:

- 6.14.1 other than in the manner and for the purpose for which it was designed or set aside; and
- 6.14.2 where any nearby sign states the conditions of use, except in accordance with such conditions; and

6.15 Waste

deposit any domestic or commercial waste or other rubbish emanating from domestic or commercial premises in any Council rubbish bin unless permitted by a sign or signs installed by the Council.

Part 3 - Miscellaneous

7. Directions

- 7.1 Any person on local government land must comply with any reasonable direction or request from an authorised person relating to:
 - 7.1.1 that person's use of the land;
 - 7.1.2 that person's conduct and behaviour on the land;
 - 7.1.3 that person's safety on the land;
 - 7.1.4 the safety of other persons on the land;
 - 7.1.5 the enjoyment of the land by other persons; and

- 7.1.6 the possible damage to lawn, grass, trees, shrubs, buildings, structures or objects on the land.
- 7.2 If any animal, person or object is found on any local government land in breach of this By-law:
 - 7.2.1 any person in charge of the animal, person or object shall remove it from the local government land on the direction of an authorised person; and
 - 7.2.2 an authorised person may remove the animal or object from the land if a person fails to comply with the direction, or if no person is in charge of it.
- 7.3 Any person who is committing or has committed a breach of this By-law must immediately comply with a reasonable direction of an authorised person to leave the local government land.
- 7.4 Any person who encroaches onto or interferes with local government land contrary to this By-law must, at the direction of an authorised person, whether verbal or written, cease the encroachment or interference and remove the source of the encroachment or interference and reinstate the land to the same standard as the state of the land prior to the encroachment or interference.
- 8. Council may do work
 - 8.1 If a person fails to remove an encroachment, alteration or interference on local government land in accordance with a direction of an authorised person pursuant to this By-law, the Council may:
 - 8.1.1 undertake the work itself; and
 - 8.1.2 recover the cost of doing so from that person.
 - 8.2 If a person fails to comply with an order of an authorised person made pursuant to section 262 of the Act in respect of a breach of this By-law, the Council may recover its costs of any action taken under section 262(3) of the Act from the person to whom the order was directed.

9. Exemptions

- 9.1 The restrictions in this By-law do not apply to any Police Officer, Council Officer or Council employee acting in the course and within the scope of that person's normal duties, or to a contractor while performing work for the Council and while acting under the supervision of a Council Officer, or to an emergency worker performing emergency duties.
- 9.2 The restriction in subparagraph 5.22 does not apply to any filming conducted for the purposes of gathering or reporting the news.
- 9.3 The restriction in subparagraph 5.25.7 does not apply for the purposes of any recreational fishing activity.
- 9.4 The restriction in subparagraph 6.13.5 does not apply when the public convenience is closed for cleaning or maintenance.

- 9.5 The restrictions in paragraphs 5.1, 5.3, 5.8, 5.13, 5.18, 5.19 and 5.21 of this Bylaw do not apply to:
 - 9.5.1 electoral matters authorised by a candidate and which relate to a Commonwealth or State election that occurs during the period commencing at 5:00pm on the day before the issue of the writ or writs for the election and ending at the close of polls on polling day; or
 - 9.5.2 electoral matters authorised by a candidate and which relate to an election under the *Local Government Act 1999* or the *Local Government (Elections) Act 1999* that occurs during the period commencing four weeks immediately before the date that has been set (either by or under either Act) for polling day and ending at the close of voting on polling day; or
 - 9.5.3 matters which relate to, and occur during the course of and for the purpose of a referendum.

10. Application

Any of paragraphs 5.4.2, 5.10.1, 5.10.2, 5.10.3, 5.12.2, 5.29.2, 5.37.2, 6.3 and 6.10.2 of this By-law shall apply only in such portion or portions of the area as the Council may by resolution direct from time to time in accordance with Section 246(3)(e) of the *Local Government Act 1999*.

11. Permission for boat related activities

- 11.1 Without derogating from the provisions of Council's *Permits and Penalties Bylaw 2019*, a person may obtain permission to undertake any of the activities specified in paragraphs 5.10.1 and 5.10.3 in any of the following ways:
 - 11.1.1 by making application to Council or its duly authorised agent for permission;
 - 11.1.2 by obtaining a permit from a permit vending-machine installed and maintained by the Council on or adjacent to the local government land in question.
- 11.2 The Council may, at its discretion, set aside land for the parking of vehicles and boat trailers for persons who have obtained permission under this paragraph.

12. Revocation

Council's *By-law No 3 – Local Government Land*, published in the *Gazette* on 8 August 2013, is revoked on the day on which this By-law comes into operation.

The foregoing By-law was duly made and passed at a meeting of the District Council of Ceduna held on the 16th day of October 2019 by an absolute majority of the members for the time being constituting the Council, there being at least two thirds of the members present.

Mr Geoffrey Moffatt Chief Executive Officer

DISTRICT COUNCIL OF CEDUNA

By-law made under the Dog and Cat Management Act 1995 and the Local Government Act 1999

DOGS AND CATS BY-LAW 2019

By-Law No 4 of 2019

For the management and control of dogs and cats within the Council's area.

Part 1 – Preliminary

1. Short Title

This By-law may be cited as the Dogs and Cats By-law 2019.

2. Commencement

This By-law will come into operation four months after the day on which it is published in the *Gazette* in accordance with Section 249(5) of the *Local Government Act 1999*.

3. Purpose

The objectives of this By-law are to control and manage dogs and cats in the Council area:

- 3.1 to reduce the incidence of environmental nuisance caused by dogs and cats; and
- 3.2 to promote responsible dog and cat ownership; and
- 3.3 to protect the convenience, comfort and safety of members of the public; and
- 3.4 for the good rule and government of the Council area.

4. Definitions

In this By-law:

- 4.1 *approved cattery* means a building, structure or area approved by a relevant authority, pursuant to the *Development Act 1993* for the keeping of cats on a temporary or permanent basis
- 4.2 approved kennel establishment means a building, structure or area approved by the relevant authority, pursuant to the *Development Act 1993* for the keeping of dogs on a temporary or permanent basis;
- 4.3 **assistance dog** has the same meaning as in the *Dog and Cat Management* Act 1995;

- 4.4 authorised person means a person appointed as an authorised person pursuant to Section 25A of the Dog and Cat Management Act 1995;
- 4.5 children's playground means any enclosed area in which there is equipment, apparatus or other installed devices for the purpose of children's play (or within 5 metres of such devices if there is no enclosed area);
- 4.6 *control*, in relation to a dog, includes the person having ownership, possession or charge of, or authority over, the dog;
- 4.7 cat has the same meaning as in the Dog and Cat Management Act 1995;
- 4.8 dog has the same meaning as in the Dog and Cat Management Act 1995;
- 4.9 effective control means a person exercising effective control of a dog either:
 - 4.9.1 by means of a physical restraint;
 - 4.9.2 by command, the dog being in close proximity to the person, and the person being able to see the dog at all times;
- 4.10 *identified cat* means a cat identified in the manner set out in regulation 4 of the Dog and Cat Management Regulations 2017;
- 4.11 keep includes the provision of food or shelter;
- 4.12 *leash* includes any chain or cord;
- 4.13 *local government land* has the same meaning as in the *Local Government Act 1999*;
- 4.14 nuisance means:
 - 4.14.1 unreasonably interfering with the peace, comfort or convenience of a person, including but not limited to a cat acting aggressively or creating unpleasant noise or odour;
 - 4.14.2 acting in a manner that is injurious to a person's real or personal property or offensive or hazardous to health;
 - 4.14.3 wandering onto land without the consent of the owner or occupier of the land; or
 - 4.14.4 defecating on land without the consent of the owner or occupier of the land;
- 4.15 park has the same meaning as in the Dog and Cat Management Act 1995;
- 4.16 premises includes:
 - 4.16.1 land; and
 - 4.16.2 a part of any premises or land;

- 4.17 *public place* has the same meaning as in the *Dog and Cat Management Act* 1995;
- 4.18 small premises means a self-contained residence that is:
 - 4.18.1 a residential flat building;
 - 4.18.2 contained in a separate strata unit;
 - 4.18.3 on an allotment less than 600 square metres in area; or
 - 4.18.4 without a secure yard of at least 100 square metres in area;
- 4.19 township has the same meaning as in the Local Government Act 1999;
- 4.20 *wetland area* includes any park, reserve, scrub, trail or other land adjacent to a wetland; and
- 4.21 working livestock dog has the same meaning as in the Dog and Cat Management Act 1995.

Part 2 – Dog Management and Control

- 5. Dog free areas
 - 5.1 A person must not allow a dog in that person's control to be in, or remain in a dog free area.
 - 5.2 For the purposes of this paragraph, a *dog free area* is any:
 - 5.2.1 local government land; or
 - 5.2.2 public place,

to which the Council has resolved this paragraph applies.

- 5.3 The restrictions in subparagraph 5.1 do not apply to any assistance dog.
- 6. Dog on leash areas
 - 6.1 A person must not allow a dog under that person's control to be in, or remain in, a dog on leash area unless the dog is secured by a strong leash not exceeding two metres in length which is either:
 - 6.1.1 tethered securely to a fixed object capable of securing the dog; or
 - 6.1.2 held by a person capable of controlling the dog and preventing it from being a nuisance or a danger to other persons.
 - 6.2 For the purposes of this paragraph, a *dog on leash area* is any:
 - 6.2.1 local government land or public place to which the Council has resolved that this paragraph applies;

- 6.2.2 park when organised sport is being played;
- 6.2.3 enclosed children's playground or if a children's playground is not enclosed land within five metres of children's playground equipment; or
- 6.2.4 wetland area.

7. Dog exercise areas

- 7.1 Subject to paragraphs 5 and 6, a person may enter any dog exercise area for the purpose of exercising a dog under his or her control.
- 7.2 For the purposes of this paragraph, a *dog exercise area* is any:
 - 7.2.1 park; or
 - 7.2.2 local government land that the Council has resolved is a dog exercise area.
- 7.3 A person must ensure that any dog under their control remains under effective control while the dog is in a dog exercise area.

8. Limit on dog numbers

- 8.1 A person must not, without the Council's permission, keep any dog on any premises where the number of dogs on the premises exceeds the prescribed limit.
- 8.2 Subject to subparagraph 8.3, the *prescribed limit* on the number of dogs to be kept on premises:
 - 8.2.1 in a township, is one dog in a small premises;
 - 8.2.2 in a township, is two dogs in premises other than a small premises;
 - 8.2.3 in a caravan park is one dog per 600 square metres of the area of the park available for occupation in powered sites or cabins;
 - 8.2.4 in a community or homeland, is two dogs in a residential premises; and
 - 8.2.5 outside of a township, is three dogs (other than working livestock dogs).
- 8.3 For the purposes of calculating the prescribed limit, any dog that is under three months of age is to be disregarded, unless it has lost its juvenile teeth.
- 8.4 The prescribed limit does not apply to:
 - 8.4.1 an approved kennel establishment;
 - 8.4.2 a veterinary practice;
 - 8.4.3 a pet shop;

- 8.4.4 any premises that the Council has exempted from the requirements of this paragraph; or
- 8.4.5 any business involving dogs provided that the business is registered in accordance with the *Dog and Cat Management Act 1995*.
- 8.5 The Council may require a premises that is the subject of an application for permission to keep additional dogs, to be inspected by an authorised person for the purpose of assessing the suitability of the premises for housing dogs.
- 8.6 No dog is to be kept on any premises where, in the opinion of an authorised person, there is no secure or appropriate area where a dog may be effectively confined.
- 8.7 For the purposes of this paragraph, a *community or homeland* means the following areas of Council as determined by Council and identified by notice published in the *Gazette*:
 - 8.7.1 Koonibba;
 - 8.7.2 Dinahline;
 - 8.7.3 Yaralina;
 - 8.7.4 Betts Corner;
 - 8.7.5 Koongawa Dundee;
 - 8.7.6 Warevilla;
 - 8.7.7 Tia Tukia; and
 - 8.7.8 any other parcel of land declared by the Council to constitute a community or homeland for the purposes of this definition.

Part 3 – Cat Management and Control

- 9. Limit on cat numbers
 - 9.1 Subject to paragraph 9.2, a person must not, without the Council's permission keep on any premises:
 - 9.1.1 more than 2 cats; or
 - 9.1.2 a cat of or over the age of 3 months, or which has lost its juvenile teeth, unless the cat is an identified cat.
 - 9.2 Paragraph 9.1 does not apply to approved catteries operating in accordance with all required approvals and consents.
 - 9.3 The Council may require a premises that is the subject of an application for permission to keep additional cats, be inspected by an authorised person for the purpose of assessing the suitability of the premises for housing cats.

10. Cats not to be a nuisance

An owner or occupier of premises is guilty of an offence if a cat (or cats) kept or allowed to remain on the premises causes a nuisance.

Part 4 - Enforcement

11. Orders

- 11.1 If a person engages in conduct that is in contravention of this By-law, an authorised person may order that person:
 - 11.1.1 if the conduct is still continuing, to stop the conduct; and
 - 11.1.2 irrespective of whether the conduct is still continuing, to take specified action to remedy the contravention.
- 11.2 A person must comply with an order under this paragraph.
- 11.3 If a person does not comply with an order, the authorised person may take action reasonably required to have the order carried out, and the Council may recover its costs from the person to whom the order was directed for any such action taken.
- 11.4 An authorised person may not use force against a person under this paragraph.

Part 5 – Miscellaneous

- 12. Application
 - 12.1 The Council may from time to time, by resolution, identify local government land as a dog exercise area in accordance with subparagraph 5.2.2 of this By-law.
 - 12.2 Any of paragraph 5 or subparagraphs 6.2.1, 7.2.2 and 8.2.4 of this By-law shall apply only in such portion or portions of the area as the Council may from time to time, by resolution, direct in accordance with section 246(3)(e) of the *Local Government Act* 1999.
 - 12.3 Where the Council makes a resolution under either of subparagraphs 12.1 or 12.2, the Council's Chief Executive Officer must ensure that:
 - 12.3.1 If the area constitutes local government land, the area is denoted by signs erected by the Council; and
 - 12.3.2 information is provided to the public on the Council's website and in any other manner determined by the Council's Chief Executive Officer.
- 13. Revocation

Council's *By-law No 4 – Dogs and Cats*, published in the Gazette on 8 August 2013, is revoked on the day on which this By-law comes into operation.

The foregoing By-law was duly made and passed at a meeting of the District Council of Ceduna held on the 16th day of October 2019 by an absolute majority of the members for the time being constituting the Council, there being at least two thirds of the members present.

Mr Geoffrey Moffatt Chief Executive Officer 3717

DISTRICT COUNCIL OF CEDUNA

By-law made under the Local Government Act 1999

ROADS BY-LAW 2019

By-Law No 5 of 2019

For the management, control and regulation of activities on roads in the Council's area.

Part 1 - Preliminary

1. Short Title

This By-law may be cited as the Roads By-law 2019.

2. Commencement

This By-law will come into operation four months after the day on which it is published in the *Gazette* in accordance with Section 249(5) of the *Local Government Act 1999*.

3. Purpose

The objectives of this By-law are to manage and regulate the prescribed uses of roads in the Council area:

- 3.1 to protect the convenience, comfort and safety of road users and members of the public;
- 3.2 to prevent damage to buildings and structures on roads;
- 3.3 to prevent certain nuisances occurring on roads; and
- 3.4 for the good rule and government of the Council area.

4. Interpretation

In this By-law:

- 4.1 adjacent land has the same meaning as in the Australian Road Rules;
- 4.2 animal includes birds and poultry but does not include a dog;
- 4.3 *camp* includes setting up a camp, or causing a tent, caravan, motor home or any other vehicle to remain on the land for the purpose of staying overnight, whether or not any person is in attendance or sleeps on the land;
- 4.4 *effective control* means a person exercising effective control of an animal either:

- 4.4.1 by means of a physical restraint; or
- 4.4.2 by command, the animal being in close proximity to the person, and the person being able to see the animal at all times;
- 4.5 electoral matter has the same meaning as in the Electoral Act 1985 provided that such electoral matter is not capable of causing physical damage or injury to any person within its immediate vicinity;
- 4.6 *emergency worker* has the same meaning as in the *Road Traffic (Road Rules Ancillary and Miscellaneous Provisions) Regulations 2014*;
- 4.7 moveable sign has the same meaning as in the Local Government Act 1999;
- 4.8 road has the same meaning as in the Local Government Act 1999;
- 4.9 township has the same meaning as in the Local Government Act 1999; and
- 4.10 vehicle has the same meaning as in the Road Traffic Act 1961.

Part 2 - Management of Roads

5. Activities requiring permission

A person must not on any road, without the permission of the Council:

- 5.1 Advertising
 - 5.1.1 display any sign for the purpose of commercial advertising, other than:
 - 5.1.1.1 a moveable sign which is displayed on a public road in accordance with the Council's *Moveable Signs By-law 2019*;
 - 5.1.1.2 a fixed sign advertising the sale or lease of real property that is displayed:
 - temporarily, while the property advertised on the sign is for sale or lease;
 - (b) within 500mm of the property boundary between the road and the property for sale or lease; and
 - (c) parallel to the property boundary between the road and the property for sale or lease;
 - 5.1.2 place or maintain any goods or sign on the road or park or stand a vehicle on the road for the purpose of:
 - 5.1.2.1 soliciting any business from any person; or
 - 5.1.2.2 offering or exposing goods or services for sale.

provided that this subparagraph 5.1.2 shall not apply to a person who is simply travelling along a road;

31 October 2019

5.2 Amplification

use an amplifier or other device whether mechanical or electrical for the purpose of amplifying sound to the public;

5.3 Animals

- 5.3.1 cause or allow any animal, to stray onto, graze, wander on or be left unattended on any road except where the Council has set aside a track or other area for use by or in connection with an animal of that kind and, then only if under the effective control of a person;
- 5.3.2 lead, drive or exercise any animal in such a manner as to endanger the safety of any person;
- 5.3.3 within a township, allow any animal under that person's control to defecate on the road, unless the person immediately removes the faeces and disposes of them in a lawful and suitable manner;

5.4 Camping

- 5.4.1 erect any tent or other structure of calico, canvas, plastic or similar material as a place of habitation;
- 5.4.2 camp or remain overnight;

5.5 Donations

ask for or receive or indicate that he or she desires a donation of money or any other thing or otherwise solicit for charitable purposes;

5.6 Driving on formed surface

drive a motor vehicle other than on a portion of the road that has been formed or otherwise set aside by the Council for the driving of motor vehicles, unless it is not reasonably practical to do so;

5.7 Exhibition or display

- 5.7.1 sing, busk or play any recording or musical instrument for the apparent purpose of either entertaining others or receiving money;
- 5.7.2 conduct or hold any concert, festival, show, public gathering, street party, circus, meeting, performance or other similar activity;
- 5.7.3 erect a stage or structure for the purpose of conducting or holding any concert, festival, show, public gathering, street party, circus, meeting, performance or other similar activity;
- 5.7.4 cause any public exhibitions or displays;

5.8 Fishing

fish from any bridge or other structure on a road to which the Council has resolved this subparagraph shall apply;

5.9 Obstructions

erect, install or place or cause to be erected, installed or placed any structure, object or material of any kind so as to obstruct a road or footway, waterchannel, or watercourse in a road;

5.10 Preaching

preach, harangue or otherwise solicit for religious purposes; and

5.11 Repairs to vehicles

perform the work of repairing, washing, painting, panel beating or other work of any nature on or to any vehicle, except for running repairs in the case of breakdown.

6. Prohibited activities

6.1 Spitting

A person must not spit onto a road or any structure, building or object on or attached to a road.

Part 3 - Miscellaneous

7. Directions

A person must comply with any reasonable direction or request from an authorised person relating to:

- 7.1 that person's use of the road;
- 7.2 that person's conduct and behaviour on the road;
- 7.3 that person's safety on the road;
- 7.4 the safety and enjoyment of other persons on the road; and
- 7.5 the possible damage to lawn, grass, trees, shrubs, buildings, structures or objects on the road.

8. Removal of animals and directions to persons

- 8.1 If any animal is found on a road in breach of a By-law any person in charge of the animal shall remove it on the request of an authorised person.
- 8.2 An authorised person may:
 - 8.2.1 remove the animal if a person fails to comply with the request, or if no person is in charge of the animal;
 - 8.2.2 direct any person who is considered to be committing or has committed a breach of this By-law to leave that part of the road, and failure to comply with that direction forthwith is a breach of this By-law; and

8.2.3 direct any person who is considered to be committing or has committed a breach of this By-law to cease that action and to take specified action to remedy the breach.

9. Exemptions

- 9.1 The restrictions in this By-law do not apply to any Police Officer, Council Officer or Council employee acting in the course and within the scope of that person's normal duties, or to a contractor while performing work for the Council and while acting under the supervision of a Council Officer, or to an emergency worker performing emergency duties.
- 9.2 The restrictions in subparagraphs 5.2 and 5.7 of this By-law do not apply to:
 - 9.2.1 electoral matters authorised by a candidate and which relate to a Commonwealth or State election that occurs during the period commencing at 5:00pm on the day before the issue of the writ or writs for the election and ending at the close of polls on polling day; or
 - 9.2.2 electoral matters authorised by a candidate and which relate to an election under the *Local Government Act 1999* or the *Local Government (Elections) Act 1999* that occurs during the period commencing four weeks immediately before the date that has been set (either by or under either Act) for polling day and ending at the close of voting on polling day; or
 - 9.2.3 matters which relate to, and occur during the course of and for the purpose of a referendum.
- 9.3 Subparagraph 5.6 of this by-law does not apply to a motor vehicle being driven to or from adjacent land by the shortest practical route.

10. Application

Paragraphs 5.8 of this By-law shall apply only in such portion or portions of the area as the Council may by resolution direct from time to time in accordance with Section 246(3)(e) of the *Local Government Act 1999*.

11. Revocation

Council's *By-law No 5 – Roads*, published in the *Gazette* on 8 August 2013, is revoked on the day on which this By-law comes into operation.

The foregoing By-law was duly made and passed at a meeting of the District Council of Ceduna held on the 16th day of October 2019 by an absolute majority of the members for the time being constituting the Council, there being at least two thirds of the members present.

Mr Geoffrey Moffatt Chief Executive Officer

DISTRICT COUNCIL OF CEDUNA

By-law made under the Local Government Act 1999

WASTE MANAGEMENT BY-LAW 2019

By-Law No 6 of 2019

For the management of domestic waste within the Council's area.

Part 1 - Preliminary

1. Short Title

This By-law may be cited as the Waste Management By-law 2019.

2. Commencement

This By-law will come into operation four months after the day on which it is published in the *Gazette* in accordance with Section 249(5) of the *Local Government Act 1999*.

3. Purpose

The objectives of this By-law are to:

- 3.1 prevent and suppress nuisances associated with the storage and collection of domestic waste;
- 3.2 prevent damage to Council property and land;
- 3.3 define the requirements for the use of the Council's domestic kerbside waste collection service;
- 3.4 protect the convenience, comfort and safety of members of the public; and
- 3.5 enhance the amenity of the Council area.

4. Definitions

In this By-law:

- 4.1 *crossover* means the portion of a road (usually connected to a driveway on private property) that provides vehicular access to adjoining land;
- 4.2 domestic waste means any kind of domestic and kitchen waste generated from residences including, but not limited to, broken crockery, clothing, material, broken and cooking glass items, hoses, polystyrene, ropes, green waste and soft plastics, but excludes effluent, liquids, lead acid batteries and any toxic waste;
- 4.3 *domestic waste container* means a container for the disposal of domestic waste that is approved by resolution of the Council;

- 4.4 emergency worker has the same meaning as in the Road Traffic (Road Rules – Ancillary and Miscellaneous Provisions) Regulations 2014;
- 4.5 hard waste means any internal and/or external domestic items such as (but not limited to) fridges, and mattresses but excludes any domestic waste or other items as may be specified by the Council and noted on its website;
- 4.6 maximum allowable weight in relation to a domestic waste container means the maximum weight set by the Council, by resolution, with respect to a container of a particular size or type;
- 4.7 *person* includes a natural person, a body corporate or incorporated association;
- 4.8 *premises* means premises, excluding vacant land, to which the Council's waste collection service is made available; and
- 4.9 *road* has the same meaning as in the *Local Government Act* 1999.

Part 2 – Waste Collection Services

5. Provide containers

An occupier of premises must keep on his or her premises a domestic waste container.

6. Management of waste collection services

An occupier of premises must:

- 6.1 Domestic waste
 - 6.1.1 ensure that the domestic waste container kept on the premises is of a type approved by the Council; and
 - 6.1.2 not place, cause, suffer or permit any waste other than domestic waste to be in a domestic waste container; and

6.2 Keep container clean

cause each domestic waste container kept on the premises to be kept in a clean and sanitary condition and maintained in good order and repair with a closable lid at all times; and

6.3 Sealing of container

cause each domestic waste container to be continuously and securely covered or sealed except when waste is being deposited in or removed from the container; and

6.4 Damage

ensure that each domestic waste container thereon is maintained, repaired or replaced (as necessary) so that it is not damaged or worn to the extent that:

6.4.1 it is not robust;

- 6.4.2 it is unable to be moved on its wheels (if any) efficiently;
- 6.4.3 the lid does not seal on the container when closed to prevent rubbish escaping; or
- 6.4.4 its efficiency or use is otherwise impaired; and

6.5 Collection services

- 6.5.1 facilitate the collection and removal of waste from the premises by ensuring all domestic waste containers thereon that contain waste for collection are placed on the road for collection by the Council, its agents or contractors:
 - 6.5.1.1 by 7:00am on the day appointed by the Council for the collection of waste from those premises or the night before that day ; and
 - 6.5.1.2 in a position:
 - (a) adjacent to the kerb (not on the carriageway) so that the front of the domestic waste container faces the road; and
 - (b) not under the overhanging branches of any trees; and
 - (c) if placed on a crossover, only on the part of a crossover (where it abuts the carriageway) that is closest to the edge of the crossover and not in the centre of the crossover or in any other place or manner that may reasonably be considered (in the opinion of an authorised person) to create a restrict ion or a danger for other pedestrians or vehicular access to the crossover; and
 - (d) as may otherwise be approved or directed by the Council and, wherever practicable, notified to the occupier in writing; and
- 6.5.2 remove all domestic waste containers from the road on the same day as the collection of waste has occurred; and

6.6 Waste

not place any domestic waste container on the road for collection by the Council its agents or contractors:

- 6.6.1 if the weight of the domestic waste container and waste therein exceeds the maximum allowable weight for the container of that type or size;
- 6.6.2 unless the domestic waste container contains only the type of waste that is permitted to be disposed of in the domestic waste container; and

6.7 Hard waste

not place any hard waste on the road for collection by the Council its agents or contractors other than in accordance with any directions issued by the Council and notified to the occupier in writing or on the Council's website.

7. Interference with waste/hard waste

A person must not, without the Council's permission, remove, disburse or interfere with any waste, or hard waste that has been placed on a road or in a domestic waste container on a road for the apparent purpose of collection by the Council, its agents or contractors.

Part 3 – Enforcement

8. Orders

If a person fails to comply with an order of an authorised person made pursuant to section 262 of the *Local Government Act 1999* in respect of a breach of this By-law, the Council may seek to recover its costs of any action taken under section 262(3) of the *Local Government Act 1999* from the person to whom the order was directed.

9. Exemptions

The restrictions in this By-law do not apply to a police officer, emergency worker, Council officer or employee acting in the course of and within the scope of that person's normal duties, or to a contractor while performing work for the Council and while acting under the supervision of a Council officer.

The foregoing By-law was duly made and passed at a meeting of the District Council of Ceduna held on the 16th day of October 2019 by an absolute majority of the members for the time being constituting the Council, there being at least two thirds of the members present.

Mr Geoffrey Moffatt Chief Executive Officer

CLARE AND GILBERT VALLEYS COUNCIL

Assignment of Road Names

Notice is hereby given that, pursuant to Section 219 of the *Local Government Act 1999*, the Clare and Gilbert Valleys Council at its meeting on 15 July 2019 resolved to assign the names of roads as follows:

The un-named rural track that runs between Main Road 45 and Light River Road, Marrabel, is to be O'Brien Road. The un-made rural track that runs between Horrocks Highway and Hentschkes Road, Rhynie, is to be Bailey Road. The section of River Road, Tarlee, between Stockport Road and 270 River Road is to be Willis Road.

More information is available by viewing the Council Report contained in the Council Meeting Agenda at www.claregilbertvalleys.sa.gov.au.

Dated: 31 October 2019

DR HELEN MACDONALD Chief Executive Officer

CLARE AND GILBERT VALLEYS COUNCIL

ROADS (OPENING AND CLOSING) ACT 1991

Road Closure – Quarry Road, Spring Farm & Sevenhill

Notice is hereby given, pursuant to section 10 of the Roads (Opening and Closing) Act 1991, that the **Clare and Gilbert Valleys Council** proposes to make a Road Process Order to close and merge with Allotment 12 in D1430, portion of Quarry Road adjoining Allotment 12 in D1430 more particularly delineated and lettered 'A' on the Preliminary Plan No. 19/0034.

A copy of the plan and a statement of persons affected are available for public inspection at the Council Office, 4 Gleeson Street, Clare SA 5453 and the Adelaide Office of the Surveyor-General during normal office hours. The Preliminary Plan may also be viewed at www.sa.gov.au/roadsactproposals

Any application for easement or objection must set out the full name, address and details of the submission and must be fully supported by reasons.

The application for easement or objection must be made in writing to the Council, 4 Gleeson Street, Clare SA 5453 within 28 days of this notice and a copy must be forwarded to the Surveyor-General at GPO Box 1354 Adelaide 5001. Where a submission is made, the Council will give notification of a meeting at which the matter will be considered.

Dated: 3 September 2019

DR HELEN MACDONALD Chief Executive Officer

3727

DISTRICT COUNCIL OF COOBER PEDY

Poll Results

ECSA conducted polls on behalf of the District Council of Coober Pedy regarding the setting of municipal rate levels, the sale of Council's electricity and water assets, and the continuation of the period of administration. The following are final declared results for these polls.

Close of Voting 12 noon, Monday 21 October 2019

Participation Summary			
Enrolment: Envelopes returned: Envelopes rejected: Envelopes accepted:	985 350 7 343	(35.53%)	
Question 1: Do you support the Council by more than CPI?	l conducting	a poll of electors on every occasion when it proposes to increase municipal rates	
Number in favour: Number opposed: Informal: Total ballot papers: Ballot paper not returned in envelope:	255 86 0 341 2	(74.78%) (25.22%) (0.00%) (0.59%)	
Question 2: Do you support the Counce sensible to do so?	il selling its	electricity assets and business to the State Government should it be financially	
Number in favour: Number opposed: Informal: Total ballot papers: Ballot paper not returned in envelope:	175 167 0 342 1	(51.17%) (48.83%) (0.00%) (0.29%)	
Question 3: Do you support the Council selling its water assets and business to the State Government should it be financially sensible to do so?			
Number in favour: Number opposed: Informal: Total ballot papers: Ballot paper not returned in envelope:	$ 183 \\ 160 \\ 0 \\ 343 \\ 0 $	(53.35%) (46.65%) (0.00%) (0.00%)	
Question 4: Do you support the term of administration of the Council being continued until the next scheduled general election for the Council in November 2022?			
Number in favour: Number opposed: Informal: Total ballot papers: Ballot paper not returned in envelope:	$240 \\ 100 \\ 1 \\ 341 \\ 2$	(70.38%) (29.33%) (0.29%) (0.59%)	

Dated: 31 October 2019

MICK SHERRY Returning Officer

EMPLOYMENT AGENTS REGISTRATION ACT 1993

Notice of Application

Elective Recruitment, hereby give notice of intention to apply for a licence under the Employment Agents Registration Act 1993. Any person may object to the application by lodging a notice of objection in writing within 10 days of the date of publication of this notice to the: Director, SafeWork SA

GPO Box 465 ADELAIDE SA 5001

Dated: 28 October 2019

RACQUEL ANDERSEN Elective Recruitment

NATIONAL ELECTRICITY LAW

The Australian Energy Market Commission (AEMC) gives notice under the National Electricity Law as follows:

Under s 107, the time for the making of the final determination on the *Application of the regional reference node test to the reliability* and emergency reserve trader (Ref. ERC0253) proposal has been extended to **19 December 2019**.

Australian Energy Market Commission

Level 6, 201 Elizabeth Street Sydney NSW 2000 Telephone: (02) 8296 7800 www.aemc.gov.au

Dated: 31 October 2019

TRUSTEE ACT 1936

PUBLIC TRUSTEE

Estates of Deceased Persons

In the matter of the estates of the undermentioned deceased persons:

ATKINSON John Alfred Peter Clifford late of 19 Everard Street Bute of no occupation who died 18 October 2011

BEGLER Besim late of 10 Township Road Marion Retired Tool Maker who died 19 June 2019

BELL Joan late of 43 Fisher Street Magill of no occupation who died 20 June 2019

BILKENS Jeanette May late of 2 Kalyra Road Belair of no occupation who died 22 August 2019 HARRIS Margaret Joyce late of 16 Leonore Avenue Kensington Gardens of no occupation who died 24 March 2019

HO Loyola Ka Ming late of 14 Robson Road Hectorville Retired Registered Nurse who died 15 July 2019

MARTIN Fay Patricia late of 4 Whitfield Street Beachlands Western Australia Home duties who died 23 June 2019

SMITH Doris Elizabeth late of 24 Avenue Road Glynde of no occupation who died 19 August 2019

STERN Dieter Friedrich Julius late of 3 Grant Avenue Gillies Plains Retired Bricklaving Contractor who died 27 September 2018

TAYLOR Barbara late of 7-11 Sirius Avenue Hope Valley of no occupation who died 6 June 2019 WALLBANK Ainsley Kelvin late of 160 Walkerville Terrace Walkerville Retired Labourer who died 19 June 2019

Notice is hereby given pursuant to the Trustee Act 1936, the Inheritance (Family Provision) Act 1972 and the Family Relationships Act 1975 that all creditors, beneficiaries, and other persons having claims against the said estates are required to send, in writing, to the office of Public Trustee at GPO Box 1338, Adelaide, 5001, full particulars and proof of such claims, on or before the 29 November 2019 otherwise they will be excluded from the distribution of the said estate; and notice is also hereby given that all persons indebted to the said estates are required to pay the amount of their debts to the Public Trustee or proceedings will be taken for the recovery thereof; and all persons having any property belonging to the said estates are forthwith to deliver same to the Public Trustee.

Dated: 31 October 2019

N S RANTANEN Acting Public Trustee

NOTICE SUBMISSION

Notices for publication must be submitted before 4 p.m. Tuesday, the week of intended gazettal.

Proofs of formatted content are supplied for all notice submissions. Alterations must be returned before 4 p.m. Wednesday.

The SA Government Gazette is compiled and published each Thursday. Requests to withdraw submitted notices must be received before 10 a.m. on the day of publication.

Gazette notices should be emailed as Word files—and signed PDF files if applicable in the following format:

- Title (name of the governing legislation/department/organisation)
- Subtitle (description of notice)
- A structured body of text
- Date of authorisation
- Name, position, and department/organisation of the authorising person

Please provide the following information in your email:

- Date of intended gazettal
- Details that may impact on publication of the notice
- Email address and phone number of the person authorising the submission
- Name of the person and organisation to be charged for the notice, if applicable
- Request for a quote, if required
- Purchase order, if required

EMAIL:	governmentgazettesa@sa.gov.au
PHONE:	(08) 8207 1025
WEBSITE:	www.governmentgazette.sa.gov.au